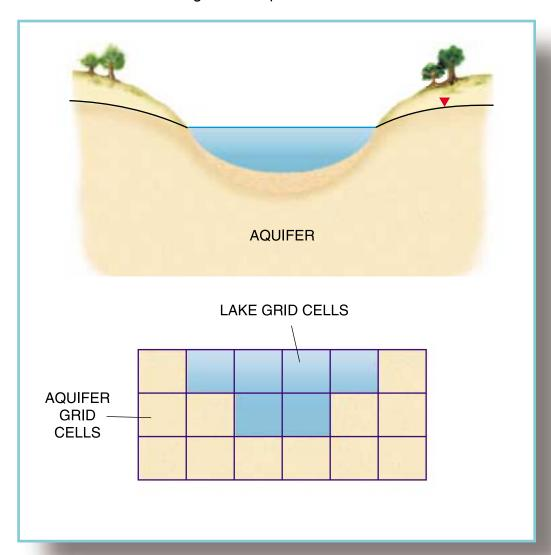


Documentation of a Computer Program to Simulate Lake-Aquifer Interaction Using the MODFLOW Ground-Water Flow Model and the MOC3D Solute-Transport Model

U.S. GEOLOGICAL SURVEY
Water-Resources Investigations Report 00-4167



Prepared in cooperation with the St. Johns River Water Management District Southwest Florida Water Management District

Documentation of a Computer Program to Simulate Lake-Aquifer Interaction Using the MODFLOW Ground-Water Flow Model and the MOC3D Solute-Transport Model

By Michael L. Merritt and Leonard F. Konikow

U.S. Geological Survey

Water-Resources Investigations Report 00-4167

Prepared in cooperation with the

St. Johns River Water Management District, and the

Southwest Florida Water Management District

Tallahassee, Florida 2000



U.S. DEPARTMENT OF THE INTERIOR BRUCE BABBITT, Secretary

U.S. GEOLOGICAL SURVEY Charles G. Groat, Director

Use of trade, product, or firm names in this publication is for descriptive purposes only and does not imply endorsement by the U.S. Geological Survey.

For additional information write to:

District Chief U.S. Geological Survey Suite 3015 227 N. Bronough Street Tallahassee, FL 32301 Copies of this report can be purchased from:

U.S. Geological Survey Branch of Information Services Box 25286 Denver, CO 80225 888-ASK-USGS

Additional information about water resources in Florida is available on the World Wide Web at http://fl.water.usgs.gov

CONTENTS

Abstract	1
Introduction	2
Acknowledgments	4
Mathematical Formulation	4
Seepage Between Lake and Aquifer	4
Lake Water Budget	7
Drying and Rewetting of Sections of a Lake	10
Stream-Lake Interconnections	11
Steady-State Simulation	11
Solute Concentration	
Coalescence and Separation of Lakes	
Assumptions and Limitations	19
Test Simulations	20
Test Simulation 1: Lake-Aquifer Equilibrium Simulation	20
Semi-Implicit and Fully Implicit Lake Stage Calculations	23
Steady-State Solution	23
Drying and Rewetting	24
Test Simulation 2: Stream-Lake Interconnections	25
Test Simulation 3: Sublake Separation and Coalescence	27
Test Simulation 4: Simulation of Solute Concentrations	30
Implementation of the Lake-Aquifer Interaction Package in the Ground-Water Flow Model	
Module LAK3AL	35
Module LAK3RP	35
Module LSN3RP	38
Module LAK3AD	39
Module LAK3ST	39
Module LAK3FM	39
Module LAK3BD	
Integration with Solute-Transport Package	
Module CLAK3FM	
Module CILK3BD	
Module CLAK3BD	
Module CLAK3AD	48
Summary	48
References Cited	
Appendix 1: Data Input Instructions for Lake Package	
Appendix 2: Input Data Sets and Printed Results for Test Simulation 1	
Appendix 3: Input Data Sets and Printed Results for Test Simulation 2	
Appendix 4: Input Data Sets and Printed Results for Test Simulation 3	
Appendix 5: Input Data Sets and Printed Results for Test Simulation 4	

Figures

1-3. Sketches showing:	
1. Concepts used in estimating seepage flux between the lake and some point in the surficial aquifer	6
2. The drying of a lake and its separation into two lakes with distinct stages and water budgets	16
3. The process of sublake coalescence and stage equalization, as simulated by the Lake Package	18
4. Diagram showing the lateral and vertical grid discretization for test simulation 1	
5-6. Hydrographs showing:	
5. Selected heads in the aquifer and the lake stage computed by test simulation 1 - transient run to	
equilibrium	23
6. Selected heads in the aquifer and the lake stage computed by test simulation 1 - drying and rewetting case	e25
7-8. Diagrams showing:	
7. Relation of streams and lakes to the model grid used for test simulation 2	26
8. Model grid representing a lake that is subdivided into separate pools as the stage decreases and is	
connected by shallow areas when the stage increases in test simulation 3	28
9-10. Maps showing:	
9. Boundary conditions and areal grid for test simulation 4	30
10. Calculated steady-state heads in layer 1 and layer 2	
11. Plot showing calculated boron concentration in lake 1 for 25-year simulation period	32
12. Maps showing calculated boron concentration in layer 1, layer 3, and layer 5 of the aquifer after 25 years	33
13-21. Schematics showing:	
13. Generalized flow chart of the module LAK3AL	35
14. Generalized flow chart of the module LAK3RP	37
15. Generalized flow chart of the module LSN3RP	38
16. Generalized flow chart of the module LAK3AD	39
17. Generalized flow chart of the module LAK3ST	40
18. Generalized flow chart of the module LAK3FM	40
19. Generalized flow chart of the module LAK3BD	41
20. Generalized flow chart of the procedure for analyzing multiple-lake systems in module LAK3BD	42-43
21. Flow chart illustrating major calculation steps in integrated lake, stream, and solute-transport packages,	
starting with solution to flow equation by MODFLOW solver package.	45
Tables	
1. Parameters and properties used in test simulation 4	30
2. Arrays used by the Lake Package for aquifer head/lake stage simulation	
3. List of new Lake Package variables related to solute concentration.	

CONVERSION FACTORS, VERTICAL DATUM, ABBREVIATIONS AND ACRONYMS

Multiply	Ву	To obtain		
	Length			
foot (ft)	0.3048	meter (m)		
	Area			
square feet (ft ²)	0.09290	square meter (m ²)		
	Volume			
cubic foot (ft ³)	0.028317	cubic meter		
Flow rate				
foot per day (ft/d)	0.3048	meter per day (m/d)		
Hydraulic conductivity				
foot per day (ft/d)	0.3048	meter per day (m/d)		
Hydraulic gradient				
feet per foot (ft/ft)	1.0	meters per meter (m/m)		

Temperature in degrees Fahrenheit (°F) may be converted to degrees Celsius (°C) as follows:

Sea level: In this report, "sea level" refers to the National Geodetic Vertical Datum of 1929 (NGVD of 1929)--a geodetic datum derived from a general adjustment of the first-order level nets of both the United States and Canada, formerly called Sea Level Datum of 1929.

Acronyms and Additional Abbreviations

d = day

ET = evapotranspiration

USGS = U.S. Geological Survey

PREFACE

This report presents a computer program for simulating the interaction between lakes and a surficial aquifer in the U.S. Geological Survey (USGS) ground-water models, MODFLOW and MOC3D. The performance of this computer program has been tested in models of hypothetical ground-water flow systems; however, future applications of the programs could reveal errors that were not detected in the test simulations. Users are requested to notify the USGS if errors are found in the report or in the computer program. Correspondence regarding the report or program should be sent to:

U.S. Geological Survey 224 West Central Parkway, Suite 1006 Altamonte Springs, Florida 32714

Although this program has been used by the USGS, no warranty, expressed or implied, is made by the USGS or the United States Government as to the accuracy and functioning of the program and related program material. Nor shall the fact of distribution constitute any such warranty, and no responsibility is assumed by the USGS in connection therewith.

The computer program documented in this report is part of the MODFLOW-96 and MODFLOW-2000 ground-water flow models and the MOC3D solute-transport model. MODFLOW-96, MODFLOW-2000, MOC3D, and other ground-water programs are available from the USGS at the following World Wide Web addresses:

http://water.usgs.gov/software/ http://water.usgs.gov/nrp/gwsoftware/

or by anonymous ftp file transfer from directory /pub/software/ground_water/modflow at Internet address: water.usgs.gov

Documentation of a Computer Program to Simulate Lake-Aquifer Interaction Using the MODFLOW Ground-Water Flow Model and the MOC3D Solute-Transport Model

By Michael L. Merritt and Leonard F. Konikow

Abstract

Heads and flow patterns in surficial aquifers can be strongly influenced by the presence of stationary surface-water bodies (lakes) that are in direct contact, vertically and laterally, with the aquifer. Conversely, lake stages can be significantly affected by the volume of water that seeps through the lakebed that separates the lake from the aquifer. For these reasons, a set of computer subroutines called the Lake Package (LAK3) was developed to represent lake/aquifer interaction in numerical simulations using the U.S. Geological Survey three-dimensional, finite-difference, modular groundwater flow model MODFLOW and the U.S. Geological Survey three-dimensional method-of-characteristics solute-transport model MOC3D.

In the Lake Package described in this report, a lake is represented as a volume of space within the model grid which consists of inactive cells extending downward from the upper surface of the grid. Active model grid cells bordering this space, representing the adjacent aquifer, exchange water with the lake at a rate determined by the relative heads and by conductances that are based on grid cell dimensions, hydraulic conductivities of the aquifer material, and user-specified leakance distributions that represent the resistance to flow through the material of the lakebed. Parts of the lake may become "dry" as upper layers of the model are dewatered, with a concomitant reduction in lake surface area, and may subsequently rewet when aquifer heads rise. An empirical

approximation has been encoded to simulate the rewetting of a lake that becomes completely dry.

The variations of lake stages are determined by independent water budgets computed for each lake in the model grid. This lake budget process makes the package a simulator of the response of lake stage to hydraulic stresses applied to the aquifer. Implementation of a lake water budget requires input of parameters including those representing the rate of lake atmospheric recharge and evaporation, overland runoff, and the rate of any direct withdrawal from, or augmentation of, the lake volume. The lake/aquifer interaction may be simulated in both transient and steady-state flow conditions, and the user may specify that lake stages be computed explicitly, semi-implicitly, or fully-implicitly in transient simulations.

The lakes, and all sources of water entering the lakes, may have solute concentrations associated with them for use in solute-transport simulations using MOC3D. The Stream Package of MODFLOW-2000 and MOC3D represents stream connections to lakes, either as inflows or outflows. Because lakes with irregular bathymetry can exist as separate pools of water at lower stages, that coalesce to become a single body of water at higher stages, logic was added to the Lake Package to allow the representation of this process as a user option. If this option is selected, a system of linked pools (sublakes) is identified in each time step and stages are equalized based on current relative sublake surface areas.

INTRODUCTION

In recent years, the simulative capabilities of ground-water flow models have been enhanced by the development of increasingly sophisticated methods of representing the effects of external hydraulic influences on heads and flow patterns in ground-water systems. Heads in surficial aquifers, in particular, can be strongly affected by the hydraulic influence of bodies of surface water and by exchanges of water volumes with the overlying atmosphere. One particular example is the influence of stationary bodies of surface water, such as lakes, that are in direct contact, vertically and laterally, with the surficial aquifer. The magnitudes of significant terms (sources and sinks) in the water budgets of lakes commonly differ from corresponding terms of water budgets of adjacent surficial aquifers, so that varying hydrologic conditions can cause either the lake or the aquifer to affect the head in the other water body. In regions with many lakes or with economically important lakes, it is helpful to have an available technique to describe the hydraulic interaction between a lake and the surrounding aquifer so that the effect of changes in either water body on conditions in the other can be estimated by resource managers.

Methods of representing the hydraulic effect of lakes in ground-water flow models have been available for many years. The many versions of the U.S. Geological Survey (USGS) saturated ground-water flow model MODFLOW (McDonald and Harbaugh, 1988; Harbaugh and McDonald, 1996a,b; Harbaugh and others, 2000) and its precursors have included a "River" Package that could be generalized to represent a lake as a constant-head source or sink of fixed areal extent overlying the aquifer. The implicit assumption of this procedure is that the river or lake stage does not vary as a result of leakage through the lakebed or as a result of other stresses. The River Package concept was extended in the development of the Reservoir Package for use with MODFLOW by Fenske and others (1996). The Reservoir Package allows the stage of the overlying reservoir to vary linearly between user-specified limits during a stress period, and also allows the extent of the reservoir to vary based on a comparison of stage with a user-specified land-surface elevation distribution. Implicit in this approach is the assumption that variations in reservoir (lake) stage can be entered into the simulation as a prior specification by the model user. This implies either that the volume

of leakage through the lakebed is small enough that reservoir (lake) stage variations are independent of lakebed leakage or that the specified variation of reservoir (lake) stage accounts for the effect of lakebed leakage. Both the River and Reservoir Packages assume that the surface-water body overlies the upper layer of the model grid. This representation implies that the aquifer is thick compared to the wetted depth of the reservoir and that the amount of horizontal lakebed seepage and the corresponding effects on the flow system in the aquifer surrounding the lake are negligible or unimportant to simulation objectives. This representation can be a good approximation in some applications and has the advantage that it does not require that cells within the model grid be identified as representing the space occupied by the lake (lakevolume grid cells).

Another approach to the simulation of lakes that does not require the use of any modular package is simply to represent parts of the model grid as having the hydraulic characteristics of a lake by specifying a high hydraulic conductivity for lake-volume grid cells, the "high K" technique. A value of 1.0 for the storage coefficient is specified for the surficial lake layer, and a value equal to the compressibility of water is assigned to underlying lake layers. The lake stage is computed for lake-volume grid cells with the same equations used to compute aquifer heads. Because the hydraulic conductivity is high, little or no spatial variation in head (stage) will occur in the lake-volume grid cells. This technique, coupled with a cell rewetting approximation method, was used with good results to represent wetlands in a simulation of flow in a surficial aquifer using a threedimensional flow and transport model (Merritt, 1997). The technique was also used in a lake simulation using MODFLOW (Lee, 1996), a wetlands/aquifer simulation using MODFLOW (Swain and others, 1996), and in a lake simulation using an analytic element model (Hunt and Krohelski, 1996).

The principal difficulty in using the "high K" technique is that stream-lake connections are difficult to represent accurately. Also, the representation of lakebed leakance requires some effort, and questions of solution stability need to be resolved. Generally, the "high K" technique is most useful for simple application problems. As the application becomes more complex, it becomes easier to use a generic lake package, perhaps coupled with a generic stream package, that is designed to handle many aspects of the application problem.

A different approach to lake/aquifer interaction was developed by Cheng and Anderson (1993). Their Lake Package was also developed for use with MODFLOW and served as the prototype for the Lake Package described herein. The Lake Package presented in this report represents a lake as a volume of space within the model grid composed of inactive cells extending downward from the upper surface of the grid. Active model grid cells bordering this space, representing the adjacent aquifer, exchange water with the lake at a rate determined by the relative heads and by conductances that are based on grid cell dimensions, hydraulic conductivities of the aquifer material, and user-specified leakance distributions that represent the resistance to flow presented by the material of the lakebed. This approach to the representation of lakebed seepage is a refinement of the method developed by Cheng and Anderson (1993), based on the explicit specification of the lakebed top and bottom elevations and lakebed hydraulic conductivity. Cheng and Anderson's (1993) approach, however, did not take into account the resistance to flow within the aquifer, which can be substantial in magnitude compared to the resistance of the lakebed when the lakebed is thin or absent. In the USGS Lake Package described in this report, parts of the lake may become "dry" as upper layers of the model dewater (with a concomitant reduction in lake surface area) and subsequently rewet. In addition, an empirical approximation has been added to the USGS Lake Package logic to permit the entire volume of a lake to become completely dry and subsequently rewet.

Simulated lake stages vary in a manner determined by independent water budgets computed for each lake in the model grid, a technique described by Sacks and others (1992). This lake budget process is crucial in making the model serve as a simulator of the response of lake stage to hydraulic stresses applied to the aquifer, a capability desired by resource managers. Accurately calculating a lake water budget requires the input of parameters describing the rate of lake atmospheric recharge and evaporation, the overland runoff rate after precipitation, and the rate of any direct withdrawal from, or augmentation of, the lake volume. The Stream Package of MODFLOW identifies stream connections to lakes, either as inflows or outflows, and this information is transmitted to the Lake Package. Because lakes with irregular bathymetry can exist as separate pools of water at lower stages, which then coalesce to become a single body of water at higher stages, logic was added to the

USGS Lake Package to allow the representation of this process. In each time step, linked sublakes are identified and stages are equalized based on current relative sublake surface areas.

A steady-state option was added to the package that provides for using Newton's method (Press and others, 1989) to compute equilibrium stages in each lake in each MODFLOW iteration in a manner similar to that described by Council (1998). In transient simulations, lake stages may be computed explicitly, semi-implicitly, or fully-implicitly. Though the explicit solution seems to be the most computationally efficient for many applications, some investigators (Nair and Wilsnack, 1998) found that an implicit solution prevents time-wise oscillatory behavior when the aquifer material surrounding the lake is highly permeable, as in the Biscayne aquifer of southern Florida.

The Lake Package was written to be used in conjunction with solute-transport calculations performed using MOC3D (Konikow and others, 1996). MOC3D is not distributed by the USGS as an independent package. Rather, a separate version of MODFLOW adapted to link with and use the MOC3D package has been made available by the USGS. When the Lake Package is used with MOC3D, a solute concentration is assigned to each lake. In addition, sources of water added to the lake also are assigned concentrations, and a solute budgeting process is performed in each time step to update the lake concentrations.

The lake/aquifer interaction package described herein is the product of a cooperative effort of the USGS, the St. Johns River Water Management District, and the Southwest Florida Water Management District. The two latter agencies are responsible for water management in central and northeastern Florida, a karstic region of many large and small lakes with varying recharge and drainage characteristics and regular and irregular bathymetries. Stresses on the surficial aquifer and the consequent effect on lake stages are an important economic concern because many of these lakes are used for recreational purposes with homes constructed nearby. Because of the wide variety of hydrologic conditions occurring in the local area, the Lake Package was developed and tested to have a considerable degree of generality and flexibility. The generalized treatment of lake/aquifer interaction in the Lake Package suggests that it may be applicable, as part of MODFLOW or MOC3D, in a wide range of environments within the United States and elsewhere.

This report documents (1) the basic concepts of the lake/aquifer interaction package; (2) the results of four test simulations; (3) the data input instructions needed to use the package; and (4) the input data sets used for the four test simulations and selected parts of the printed results. It is assumed that the reader is familiar with the MODFLOW model and nomenclature, and with MOC3D concepts if solute transport is to be simulated.

Acknowledgments

This work was funded in part by the St. Johns River Water Management District and the Southwest Florida Water Management District. Additional funding was provided by the USGS Ground-Water Resources Program. The authors greatly appreciate the technical reviews of the code and the manuscript provided by our USGS colleagues R.J. Hunt, E.D. Swain, and J.T. Krohelski, and by Dr. L.H. Motz (University of Florida). Mr. G.W. Council, HSI GeoTrans, Inc., generously provided helpful information about the LAK2 Package.

MATHEMATICAL FORMULATION

Quantifying the hydraulic relation between a lake and the adjacent surficial aquifer requires formulation of a method of estimating the amount of water exchanged between the two water bodies by seepage through the materials that separate them. The formulation described herein, an application of Darcy's Law, is based on a comparison of the head in the aquifer with the stage of the lake. In transient simulations using the Lake Package, the stage of the lake is adjusted at the end of each time step by performing a separate water budget for the lake. This procedure requires that all other components of the lake water budget, such as rainfall recharge, evaporation, overland runoff, surface-water inflows and outflows, and direct withdrawals from the lake or augmentation of the lake volume by anthropogenic means, be known or estimated. In particular, streamflow entering or leaving the lakes must be known or estimated. When MODFLOW is used for steady-state calculations, water fluxes to and from the lake must be known or estimated in performing the Newton's Method calculations for equilibrium lake stages.

If the lake dries appreciably, then the surface area may decrease, substantially affecting other processes controlling the lake water budget; consequently, model computations must account for changes in the surface area of the lake. In some cases, the drying of a lake having irregular bathymetry may result in its division into two or more bodies, each having a separate water budget and stage; a rise in stage may lead to the coalescence of lakes into a single large lake having a single budget and stage. When the Lake Package is used in conjunction with MOC3D in solute-transport calculations, solute concentrations and fluxes associated with water volumes and fluxes must be estimated or calculated. The mathematical solution and programming procedures formulated to deal with these problems and related issues are described in the following sections of this report.

Seepage Between Lake and Aquifer

The direction and magnitude of seepage between a lake and the adjacent aquifer system depends on the relation between the lake stage and the hydraulic head in the ground-water system, both of which can vary substantially in time and space. Seepage from a lake into the surficial aquifer that surrounds it, where the lake acts as a source of recharge to the aquifer, occurs when and where the lake stage is higher than the altitude of the water table in the adjacent part of the aguifer. Typical situations in which substantial recharge to the aquifer occurs are those where a lake receives surface inflows in excess of outflows, perhaps from a stream discharging into the lake, or where the water level in the aquifer is drawn down by pumpage from wells. Seepage from the surficial aquifer into a lake usually occurs where the water-table altitude is normally higher than that of the lake. Such cases are found in regions with karstic topography where lakes commonly have no substantial surficial inflows or outflows. In these environments, the rate of evaporation from the open lake surface is greater than ground-water evapotranspiration, so more water is removed per unit area from the lake than from the surficial aquifer. Because less water per unit volume is stored in the aquifer than in the lake, periods of rainfall cause the water table to rise higher than the lake stage, thus increasing the rate of seepage from the aquifer into the lake. In this manner, the lake can act as a hydraulic sink for the ground-water system. In still other hydrologic environments, a lake can represent a

mixed or "flow-through" condition where, in some areas of the lakebed, seepage is into the lake and in other areas, seepage is out of the lake.

For all of these conceptual cases, quantification of the rate of seepage between the lake and the aquifer is by an application of Darcy's Law:

$$q = K \frac{h_l - h_a}{\Delta l} \,, \tag{1}$$

where

q is the specific discharge (seepage rate) (L/T);

K is the hydraulic conductivity (L/T) of materials between the lake and a location within the aquifer below the water table;

 h_l is the stage of the lake (L);

 h_a is the aquifer head (L);

 Δl is the distance (L) between the points at which h_l and h_a are measured; and

L and T denote length and time units.

As written, the seepage rate in equation 1 is positively signed when seepage is from the lake into the aquifer $(h_l > h_a)$.

In numerical models, it is convenient to further quantify the transfer of fluid as a volumetric flux $Q(L^3/T)$. This is usually done by integrating the specific discharge over some cross section of area $A(L^2)$ in a plane perpendicular to the direction of flow:

$$Q = qA = \frac{KA}{\Delta l}(h_l - h_a) = c(h_l - h_a) .$$
 (2)

The quantity $c = KA/\Delta l$ is termed the conductance (L²/T). Expressed per unit area, the quantity $K/\Delta l$ is referred to as a leakance (T ⁻¹). In numerical models, A is usually the cross-sectional area of a grid-cell face in one of the horizontal (X-Y) or vertical (X-Z or Y-Z) coordinate planes (fig. 1). In the USGS Lake Package, conductances are computed for horizontal lake/aquifer cell interfaces based on parameter input before MODFLOW time steps are performed. Conductances per unit thickness for vertical interfaces are also computed at this stage, and are later multiplied by the current wetted thicknesses of the aquifer cells adjacent to the lake as part of the computation of seepage rates during simulation time steps.

In the Lake Package, either the lake or aquifer occupies the entire volume of a grid cell, and they do not overlap within a grid cell. The lakebed is defined by its assigned leakance value and is not specified to have an explicit dimension within the model grid. In the conceptualization of the Lake Package, vertical or

horizontal movement of water from above or next to the lakebed toward a position in the aguifer (or vice versa) is considered to occur through two, probably quite distinct, materials: (1) the lakebed, which could consist of a few inches to several or tens of feet of relatively impermeable sediments; and (2) the aguifer material, which could exhibit a wide range of permeability in different aguifers. It is most convenient to be able to formulate a conductance that accounts for the particular permeability characteristics of each medium. Using a common cross-sectional area, A, the conductance of the lakebed is expressed as $c_b = K_b A/b$, where K_h is the hydraulic conductivity of the lakebed material, and b is the lakebed thickness (fig. 1a). The conductance of the aquifer segment is expressed as $c_a = K_a A/\Delta l$, where K_a is the aquifer hydraulic conductivity, and Δl is the length of the travel path in the aquifer to the point where the aquifer head h_a is measured. The equivalent conductance, c, of the entire path between the points in the lake and aquifer where the heads are measured is found by treating the conductances of the lakebed and aguifer as if they were in series (McDonald and Harbaugh, 1988):

$$\frac{1}{c} = \frac{1}{c_b} + \frac{1}{c_a}, \text{ or}$$
 (3)

$$c = \frac{A}{\frac{b}{K_h} + \frac{\Delta l}{K_a}} \quad . \tag{4}$$

In the numerical modeling context, Δl is half the grid cell dimension in the appropriate coordinate direction (fig. 1b, the distance between the edge of the aquifer grid cell that is the interface with the lakebed and the aquifer grid cell center), A is the cross-sectional area of the grid cell in a plane perpendicular to the travel distance Δl , and K_a is the aquifer hydraulic conductivity in the direction of Δl (either horizontal, K_h , or vertical, K_{y}). The procedure described above and automated in the Lake Package provides a mathematically correct estimate of the conductance of flow between the lake and the aguifer, the accuracy of which is primarily limited by the accuracy with which the parameters in the formula can be quantified from field data. Either of the terms in the denominator of the right side of equation 4 may or may not dominate quantitatively, depending on the properties of the natural system being investigated. For instance, if the hydraulic conductivity of a 1-foot (ft) thick lakebed were 0.1 foot per day (ft/d), and the hydraulic conductivity of a 100-ft section of aquifer

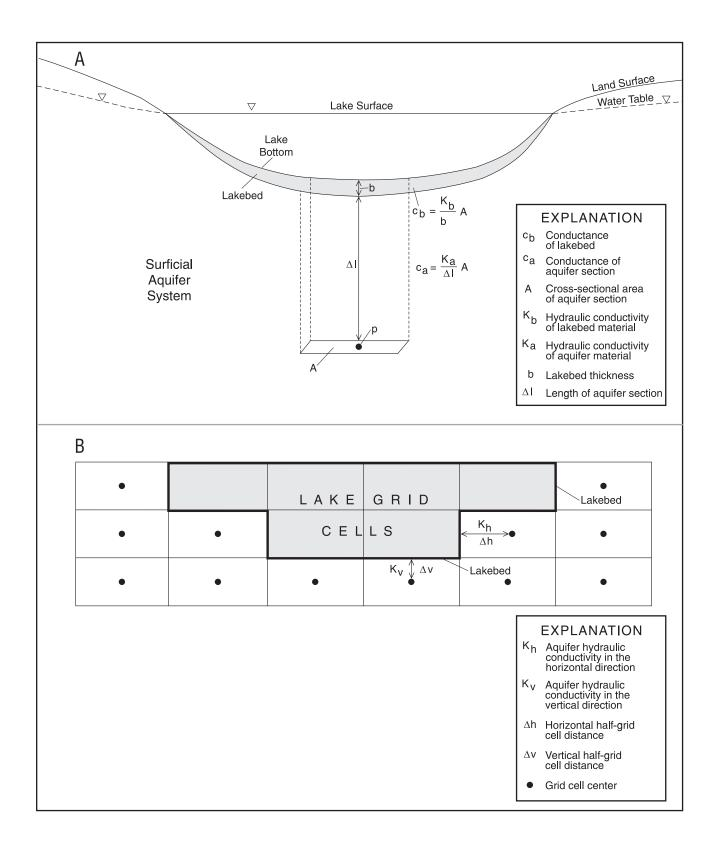


Figure 1. Concepts used in estimating seepage flux between the lake and some point in the surficial aquifer.

 $(\Delta l = 100 \text{ ft})$ were 10 ft/d, the two terms in the denominator of equation 4 would be the same. If the lakebed were only 0.1 ft thick and had a hydraulic conductivity of 1 ft/d, the aquifer term would dominate the resulting conductance value. If the aquifer hydraulic conductivity were 1,000 ft/d, the lakebed term would dominate the resulting conductance value.

The implementation of the technique described above is straightforward in MODFLOW when the option of rewetting dry cells is implemented. However, when this option is not implemented, some vertical leakance information is not saved, so the model user must use the lakebed leakance specification to represent the combined leakance of the lakebed and the aquifer.

In computing vertical seepage between the lake and an underlying aquifer grid cell using equation 2, the head in the aquifer below the lake cell is assumed never to fall below the lake bottom elevation, or below the bottom elevation of the layer in which the lake cell occurs. If the head does fall lower than this elevation, then the aguifer between the lake bottom and the water table would be unsaturated. Assuming the aquifer head is no lower than the elevation of the lake bottom means that downward seepage will be limited to that which would result if the head difference were that between the lake stage and the top of the underlying aquifer (lake bottom). This assumption, applied cellwise, is similar to one adopted in analogous circumstances in the River, Stream, and Reservoir Packages developed for use with MODFLOW. The reader is referred to the discussion of McDonald and Harbaugh (1988, p. 6-6 to 6-8).

Seepage rates computed for each interface between a lake cell and a horizontally or vertically adjacent aquifer cell by the Lake Package implementation of equations 1 and 2 are added to the appropriate elements in the *RHS* (right-hand side residual) and *HCOF* (coefficient) matrices (McDonald and Harbaugh, 1988) as follows:

$$RHS_{ijk} = RHS_{ijk} - c_m h_l^{n-1}$$
 for aquifer head (h_a) (5a)
above lake bottom (h_{bot})
in this vertical column

$$RHS_{ijk} = RHS_{ijk} - c_m(h_l^{n-l} - h_{bot})$$
 for h_a below h_{bot} , (5b) horizontal interface

$$RHS_{ijk} = RHS_{ijk} \pm 0$$
 for h_a below h_{bot} , vertical interface (5c)

$$HCOF_{ijk} = HCOF_{ijk} - c_m$$
 for h_a above h_{bot} (5d)

$$HCOF_{ijk} = HCOF_{ijk} \pm 0$$
 for h_a below h_{bot} (5e)

where

ijk designates the particular matrix term, m denotes a particular cell interface, c_m is the conductance across that interface, and n-1 denotes the previous time step.

The *HCOF* and *RHS* matrices are used in the MODFLOW solution for new aquifer heads for the current time step. This procedure constitutes the link between the Lake Package and the MODFLOW solution for aquifer head values. The cell-by-cell seepage rates are integrated over the time step to calculate seepage volumes for the time step. These integrated cell-by-cell seepage volumes are then summed to obtain a total seepage volume for the lake, which is then used for computing the new lake stage.

Lake Water Budget

The interaction between the lake and the surficial aquifer is represented in this Lake Package, as in the Lake Package of Cheng and Anderson (1993), by updating at the end of each time step a water budget for the lake that is independent of the ground-water budget represented by the solution for heads in the aquifer. Implicit in the calculation of a lake water budget is the recomputation of current values of lake volume and stage. The lake stage is crucial in making the estimates of ground-water seepage to and from the lake that are used by MODFLOW. Lake volume is used for MOC3D calculations where a lake is a source or sink of solute.

The reliance upon an independent water budget for the lake is an approach previously used by Sacks and others (1992). The implementation of a separate water budget for the lake that accounts for seepage losses to and seepage gains from the aquifer provides the capability to use the model to make a separate estimate of the stage of the lake and its relation to the water table. Updating a lake water budget also requires that estimates be made of gains and losses of water from the lake other than by seepage, such as (1) gains from rainfall, overland runoff, and inflowing streams, (2) losses to evaporation and outflowing streams, and (3) anthropogenic gains and losses. Examples of the latter include withdrawals for water supply or augmentation with water from another source.

The water budget procedure incorporated in the Lake Package is implied by the equation used to update the lake stage. The explicit form of this equation is:

$$h_l^n = h_l^{n-1} + \Delta t \frac{p - e + rnf - w - sp + Q_{si} - Q_{so}}{A_s}$$
, (6)

where

 h_l^n and h_l^{n-1} are the lake stages (L) from the present and previous time steps;

 Δt is the time step length (T);

p is the rate of precipitation (L³/T) on the lake during the time step;

e is the rate of evaporation (L³/T) from the lake surface during the time step;

rnf is the rate of surface runoff to the lake (L³/T) during the time step;

w is the rate of water withdrawal from the lake (L³/T) during the time step (a negative value is used to specify a rate of augmentation);

 Q_{si} is the rate of inflow from streams (L³/T) during the time step;

 Q_{so} is the rate of outflow to streams (L³/T) during the time step;

 A_s is the surface area of the lake (L²) at the beginning of the time step; and

sp is the net rate of seepage between the lake and the aquifer (L³/T) during the time step (a positive value indicates seepage from the lake into the aquifer), and is computed as the sum of individual seepage terms for all M lake/aquifer cell interfaces:

$$sp = \sum_{m}^{\infty} c_{m}(h_{l} - h_{am}) ,$$

where

 h_{am} is the head in the aquifer cell across the m^{th} interface; and

 c_m is the conductance across the m^{th} interface.

Source and sink volumes are obtained by integrating computed or user-specified rates over the length of the time step (multiplying the rates denoted in equation 6 by Δt). As presented in equation 6, the calculation of an updated value for lake stage at the end of a time step is explicit in that this calculated stage (h_l) remains a fixed, or explicitly determined, parameter during the following MODFLOW time step in which it is used to calculate seepage fluxes between the lake and aquifer and a new set of aquifer head values. The explicit calculation of lake stage is one of the options available to the user. A limitation imposed by this procedure is that lake stage should not change

rapidly with respect to the time step length during a stress period; otherwise, a lake stage computed at the end of a previous time step will not be a good estimator of the lake stage used to compute seepage rates in the current time step.

A related problem concerns solution stability. In some simulations where time step length increases in successive time steps (TSMULT > 1 in MODFLOW BAS package), the computed lake stage begins to oscillate with time, and the magnitude of the oscillations grows in successive time steps. Ultimately, a set of conditions is created that prevents the MODFLOW solution for aquifer heads from converging. When this situation occurs in explicit calculations, it indicates a need to prevent the time step length from increasing beyond some limit that must be determined by trial and error and that depends on the parameters that characterize the specific application problem. Otherwise, the seepage fluxes computed in the large time steps become large with respect to the lake volumes, and errors in the computed lake stage values tend to propagate and grow in successive time steps.

Stability problems in lake/aquifer simulations can also be the result of specifying inappropriate parameter values for use with the wet-dry option of MODFLOW. Though the cause of this difficulty lies outside the scope of the discussion of the lake package, such problems occur with sufficient frequency in lake/aquifer simulations to justify a reference to them.

An alternative to the explicit computation of lake stage at the end of each time step is to consider \overline{h}_l , the estimate of lake stage used for seepage calculations during the n^{th} time step, to be a combination of the stage from the previous time step (h_l^{n-1}) and the unknown stage to be computed at the end of the present time step (h_l^n) , that is:

$$\overline{h_I} = (1 - \theta)h_I^{n-1} + \theta h_I^n, \tag{7}$$

where θ is a user-specified weighting factor, $0 \le \theta \le 1$.

The formulation shown above is the semi-implicit formulation. If $\theta=0$, this formulation reverts to the explicit case described earlier. If $\theta=1$, the stage from the previous time step is ignored—this is the fully-implicit case. In each MODFLOW iteration for a

computation of aquifer heads, the seepage fluxes across cell interfaces are computed by a variation of equation 2:

$$Q = c(\overline{h_I} - h_a) . (8)$$

The compilation of terms in the RHS and HCOF matrices is is done as in equation 5, except that \overline{h}_l replaces h_l^{n-1} .

In the calculation for new lake stage (eq. 6), the computed value of seepage between the lake and the aquifer (*sp*) is replaced by an implicit formulation that depends partly on the new lake stage being computed:

$$p - e + rnf - w + Q_{si} - Q_{so} - \sum_{m}^{M} c_{m} (\overline{h_{l}} - h_{am})$$

$$h_{l}^{n} - h_{l}^{n-1} = \Delta t \xrightarrow{A_{s}} (9)$$

where the summation is of the individual cell-face seepage terms over the entire lake/aquifer interface (*M* cell-face interfaces).

When the definition of \overline{h}_l is inserted into equation 9, a rearrangement of terms yields the expression used to calculate the new lake stage (h_l^n) at the end of the n^{th} time step:

stage. After enough MODFLOW iterations have been performed for the aquifer heads to converge to a solution, the lake stage (h_l^n) is recomputed one more time for each lake using equation 10.

Implicit and semi-implicit methods are not implemented in the Lake Package when MODFLOW is run in steady-state mode. Experience with stability issues in using the Lake Package is somewhat limited. As more is learned about stability problems, further refinements to the USGS Lake Package may be made. When applying the Lake Package in transient computations involving lakes interfacing with surficial aquifers

of relatively low permeability, the explicit solution method ($\theta=0$) has proven to be computationally efficient and stable when the time step length was limited to a few days. In these cases, the semi-implicit and fully-implicit solutions ($0 < \theta \le 1$) have provided similar results, but have required

more iterations and tighter convergence criteria, and occasionally smaller time step lengths, to remain stable and to keep small the percent discrepancies in the MODFLOW solution for heads in the aquifer.

$$h_{l}^{n} = \frac{ p - e + rnf - w + Q_{si} - Q_{so} + \left(\sum_{m}^{M} c_{m} h_{am} - (1 - \theta) h_{l}^{n-1} \sum_{m}^{M} c_{m} \right)}{A_{s}} \\ 1 + \frac{\theta \Delta t}{A_{s}} \sum_{m}^{M} c_{m}$$
 (10)

When $\theta = 0$ (explicit case), this formula reduces to equation 6.

As currently encoded, equation 10 is used at the end of each iteration within a MODFLOW time step (solution for aquifer head values) to provide an approximate value of current lake stage (h_l^n) . In the following iteration, this approximate value of h_l^n is used in equation 7 to compute the value of \overline{h}_l used in the seepage calculations. In the first iteration, the value of h_l^n is set equal to h_l^{n-1} in equation 7, so that the first iteration actually performs an explicit solution for lake

Investigators simulating the interaction of lakes with aquifers of high permeability, such as the surficial dissolved carbonates of southern Florida, have found an implicit solution approach to be useful as a means

of achieving a stable solution. In these hydrologic environments, large volumes of water can be exchanged between a lake and aquifer in a short time. Nair and Wilsnack (1998) found that this situation caused timewise oscillatory behavior, leading to lack of convergence of quarry (lake) stages in their simulation. Although the lake package employed, described by Council (1998), provides for the division of a MODFLOW time step into substeps for lake-stage

calculations, Nair and Wilsnack (1998) preferred to encode a fully-implicit solution method, which they claimed resulted in "better convergence of quarry stages" even without subdividing the MODFLOW time step of 1 day.

Drying and Rewetting of Sections of a Lake

Because the elevation of the bottom of a lake is spatially variable and rises to an elevation equivalent to the lake stage at the shoreline, lowering the lake stage can potentially dry sections of the lake having higher bottom elevations. Some lakes have irregular bathymetry and also can vary widely in typical stages, a combination that leads to periodic drying of substantial parts of the lake area. Therefore, the Lake Package was coded to represent the drying and rewetting of sections of a lake and the consequent effects on interchanges of water with the underlying or adjacent aquifer.

The lake is considered to be embedded in the model grid as a volume of inactive cells (zero IBOUND matrix values in input to MODFLOW BAS Package) in upper layers of the model grid that are specified by the user to be either unconfined (LAYCON = 1) or convertible (LAYCON = 3). Therefore, in each vertical column of the model where upper grid cells are inactive cells representing the presence of a lake, the elevation of the bottom of the lowest lake inactive cell is the user-specified bottom elevation of the model layer in which that cell occurs (BOT matrix in input to MODFLOW BCF Package). If the lake stage is lowered below that elevation, all lake volume cells in that vertical column become dry.

In the Lake Package, when all the lake volume cells in a vertical column become dry, the calculated surface area of the lake is reduced by the surface area of the column. The discrete nature of the model grid implies that this will be a stepwise representation of a process that occurs more gradationally in nature. Therefore, the effect of gridding on the computation of lake stage (using equation 6 or 10) could be a discontinuity in the trend of lake stage. This effect can be mitigated by refining the lateral and/or vertical discretization of the grid mesh as much as is feasible. The Lake Package computes and lists stage-volume relations for each lake based on the grid discretization specified by the user.

Another consequence of drying all lake-volume grid cells within a vertical column is that lake recharge and evaporation fluxes will not be applied to the surface area of that column of cells. This means that the column with the newly dry lake cells should be treated as a column of aquifer cells extending to land surface and should receive the amount of recharge and lose the volume of evapotranspiration at the rates that are specified for the aquifer.

Therefore, when the Lake Package is used as part of a MODFLOW simulation, LAK3ST, a module of the Lake Package, is called before and after each use of the computational modules of the Recharge and Evapotranspiration Packages. LAK3ST checks each column of grid cells for overlying lake volume inactive cells, checks whether any are partly saturated, and then makes appropriate temporary changes to the IBOUND matrix to ensure that atmospheric recharge to the aquifer and evapotransporation from the aquifer are simulated in the appropriate columns of grid cells. After the calls to any of the computational modules of the Recharge and Evapotranspiration Packages, a second call to LAK3ST resets the IBOUND array to its former values.

When the lake stage rises, previously dry sections of the lake (entire columns of lake-volume cells void of water) may become part of the lake again when the rising lake stage exceeds the elevation of the bottom of the lowest lake-volume cell in the column. Lake recharge and evaporation, not aquifer recharge and evapotranspiration, are once again applied to the vertical column, and the surface area of the column is used once again in lake stage calculations.

The Lake Package can also represent the rewetting of a lake after total drying (all lake volume cells void of water). After total drying, no lake stage is defined, so the lake water budget cannot be updated. Therefore, an empirical method was needed to determine when rewetting of the lake should occur and to estimate the stage in the previously dry lake. After several methods were tested, a relatively simple method was adopted for use with the Lake Package.

To implement this method, the lowest elevation of the lakebed (defined by the specification of inactive lake-volume grid cells) is saved when the input parameters for the Lake Package are defined (minimum value of BOT for a lake cell). In time steps after the lake dries, heads in aquifer grid cells beneath the deepest part of the lake are averaged and compared with the lowest elevation of the lakebed. If the average head is above the lowest elevation, a new stage equal to the

average head is defined for the lake. Lake budget calculations then resume as before. Because no ground-water fluxes into the lake were defined as part of the solution for aquifer heads, it would be inconsistent to change the aquifer water budget to account for water estimated to be part of a wetted lake volume by this rewetting approximation. In subsequent time steps, because the lake contains water, and a lake water budget can be updated, ground-water fluxes into the lake are rigorously defined and accounted for as part of the lake and ground-water budgets.

A possible drawback to this rewetting method is that it may not account for the effect of the lakebed in hydraulically retarding inflow from the aquifer during the physical rewetting process. In addition, stream inflows or inflows by artificial augmentation may occur during the current time step. To account for the latter possibility, the total volume of inflow from these sources is divided by the surface area overlying the deepest part of the lake (the area of grid cells to which the lowest bottom elevation is assigned); the result is assigned to the lake as a wetted stage. This procedure can result in a "perched" lake underlain by an unsaturated zone within the aquifer. However, as noted previously, the lakebed seepage computation method contains a provision for the situation in which the aquifer head is below the bottom of a wetted (non-dry) lake.

An appropriate user control over the time step length during the simulated rewetting event is considered advisable. If the time step length is reasonably small, the initial rewetted volume, estimated empirically without the rigorous control of a water-budgeting process, will be small and will not introduce error into the subsequent water-budgeting process.

Stream-Lake Interconnections

Volumes of water gained from inflowing streams or lost to outflowing streams may be a substantial, if not dominant, part of the lake water budget. At the same time, streams may contribute appreciably to the aquifer water budget by seepage through the streambeds. The mutual interrelation between stream, lake, and aquifer was recognized by Cheng and Anderson (1993), who added coding to the then-current version of the USGS Stream Package (Prudic, 1989) to interface with the Lake Package by providing calculated values of stream inflow and outflow volumes.

The USGS Stream and Lake Packages are coded to identify streamflows at the end of the lowest reaches of stream segments that become lake inflows and to identify lake outflows that become inflows to the uppermost reaches of stream segments. The rate of lake outflow to a stream (Q_{SO}) can be computed by the USGS Stream Package (D.E. Prudic and L.F. Konikow, written commun., 2000) in several ways, one of which is a form of the Manning equation:

$$Q_{so} = \frac{C}{n}W(\frac{2}{3}D)^{\frac{5}{3}}S^{\frac{1}{2}}, \qquad (11)$$

where

C is a constant that determines the units of Q_{so} (1.486 for cubic feet per second);

n is Manning's roughness coefficient (generally in the range of 0.01 to 0.05 for open channels);

W is the width of the stream in feet;

D is the depth of the stream in feet; and

S is the slope of the channel (ft/ft).

At the head of the stream where the stream emerges from the lake, *D* is computed by the USGS Stream Package as the difference between the lake stage and the top of the streambed. The latter is a standard input to the Stream Package.

Other methods of computing the rate of lake outflow to a stream are available in the current USGS Stream Package (D.E. Prudic and L.F. Konikow, written commun., 2000). These include the eight-point cross-section method, which is based on a method of estimating flow in a channel with varying properties, as for example, a stream channel bordered by a seasonal floodplain (Chow, 1959, p. 138-142).

Steady-State Simulation

In the original version of the Lake Package (Cheng and Anderson, 1993), the initial specified value of lake stage remained invariant in a steady-state simulation of aquifer head values with MODFLOW. A steady-state simulation in which the lake stage varied interactively with the heads in the aquifer was achieved by making a transient run of MODFLOW with time-invariant parameter and stress specifications. The run was allowed to converge to a steady-state condition where the converged lake stage represented an equilibrium between gains and losses of water from the lake by seepage and other sources and sinks of water for the lake.

Nevertheless, it was recognized that to have lake stages converge interactively to values representing an equilibrium between the lake water budget and steady-state heads in the aquifer in one MODFLOW time step (essentially a "steady-state" solution for both aguifer heads and lake stages together) would provide additional ease of use and save computational time. Therefore, the USGS Lake Package has been given this capability. The technique used is one in which, in each iteration of the MOD-FLOW steady-state solution for heads in the aquifer, a value of stage is computed for each lake that represents a balance between seepage fluxes and other sources and sinks for the lake. The mathematical technique used is Newton's method, or the Newton-Raphson method (Press and others, 1989, p. 254); previous use of the method for the convergence of lake stages in a MODFLOW steady-state simulation was described by Council (1998).

Newton's method is an iterative technique for obtaining a zero of a function f(x) with a continuous derivative f'(x). The form of the equation used for the n+1th iteration is:

$$x_{n+1} = x_n - \frac{f(x_n)}{f'(x_n)}$$
, (12)

where

f(x) and f'(x) are evaluated at the previous estimate x_n .

Newton's method converges rapidly if the initial estimate x_0 is close to the solution value. The method may diverge or converge to a wrong answer if the initial estimate is substantially different from the solution value.

In the application of Newton's method to the problem of computing equilibrium lake stages, the function for which a zero is to be found is the explicit form of the stage correction (eq. 9), expressed as a function of lake stage (h_I):

$$f(h_l) = \frac{\Delta t}{A_s} \left[p - e + rnf - w + Q_{si} - Q_{so}(h_l) - \sum_{m}^{M} c_m(h_l - h_{am}) \right]. \quad (13)$$

At the zero values of $f(h_l)$, the inflows to and outflows from the lake will be in balance, that is, the lake stage will be in equilibrium given prevailing hydrologic conditions, including heads in the surrounding aquifer. Assuming that precipitation (p) and evaporation (e) do not change as a result of a change in lake surface area caused by a change in lake stage, then only stream outflow $Q_{so}(h_l)$ and the sum of the seepage terms $c_m(h_l - h_{am})$ have a functional dependence on h_l . Therefore, the derivative of $f(h_l)$ with respect to h_l is:

$$f'(h_l) = \frac{\Delta t}{A_s} \left[-\frac{d}{dh_l} Q_{so}(h_l) - \sum_{m}^{M} c_m \right]. \tag{14}$$

The form of the derivative of $Q_{SO}(h_l)$ depends on the type of functional dependence. One way of computing lake-to-stream discharge rates in the USGS Stream Package (D.E. Prudic and L.F. Konikow, written commun., 2000) is by using the Manning formula (eq. 11). In this case, the derivative required by equation 14 is:

$$\frac{d}{dh_{l}}Q_{so}(h_{l}) = \frac{d}{dh_{l}} \left[\frac{C}{n} W \left(\frac{2}{3} [h_{l} - h_{b}] \right)^{\frac{5}{3}} S^{\frac{1}{2}} \right] = \frac{5}{3} \frac{Q_{so}(h_{l})}{h_{l} - h_{b}} = \frac{5}{3} \frac{Q_{so}}{D}, \quad (15)$$

where

D in equations 11 and 15 is written as the difference between lake stage (h_l) and the streambed elevation (h_b) , $D = h_l - h_b$, and other terms are as previously defined.

When other methods are used to compute lake-to-stream discharge rates, the derivative is approximated from the slope of the stage-discharge relation for values of lake stage close to the simulated value.

In the previous equation development, precipitation and evaporation rates were assumed to be independent of lake stage. This assumption is likely to hold true if the initial estimate of lake stage is close to the equilibrium lake stage computed by Newton's method. In the USGS Lake Package, precipitation and evaporation rates depend on the lake stage to the extent that both vary with changes in lake surface area, which can change when the lake stage rises above or falls below the top of a layer of grid cells that defines the bottom of a shallower part of the lake. Because the relation of surface area (and, hence, precipitation and evaporation) to lake stage is a step function in simulations with the Lake Package (that is, the derivative is zero for all values of lake stage except

at the discrete values for which the surface area changes, where the derivative is undefined), this functional relation is not suitable for inclusion in the solution for equilibrium lake stage (eqs. 12-14). The consequences for convergence of lake stages as part of a MODFLOW steady-state solution in the case where successive lake-stage estimates are on opposite sides of the boundary between two model layers have not been investigated in detail. The user of the Lake Package for steady-state simulations can avoid this situation by using discretion in specifying initial heads for lakes and the aquifer and the vertical discretization.

To deal with the problem of possible solution divergence in using Newton's method in conjunction with the MODFLOW steady-state solution, a provision has been made for the user to enter maximum and minimum stage values for each lake. If the stage computed by Newton's method falls outside the bounds specified for a lake, the current stage for that lake is re-initialized to be the average of the maximum and minimum values. In some problems, this can lead to a recurring loop, but the lake package will terminate after 10 repetitions for a lake.

The user is also required to set a convergence criteria for the equilibrium lake-stage calculation using Newton's Method. In lake/aquifer systems where a good hydraulic connection exists between the lake and a relatively permeable aquifer, a small number should be used for the convergence criterion because small changes in lake stage can result in substantial water exchanges. The appropriate number (possibly less than 0.001 ft) must be determined by trial and error.

Another restriction on the use of the Lake Package in steady-state MODFLOW simulations is that the coalescence or separation of lakes (to be described in a subsequent section) cannot be simulated. This need not be limiting to the model user. If an initial steady-state simulation shows that lake stage converges to a value above or below the elevation at which pools coalesce, the lake geometry can be redefined in the input to the Lake Package to specify the appropriate lake divisions.

Solute Concentration

If the lake package is active and solute transport in the aquifer is being simulated, then solute transfer between the aquifer and the lakes must be evaluated. Seepage losses from lakes into an adjacent aquifer will affect the solute concentration in the ground-water system. For example, if the concentration in the lake is

less than that in the ground water, then seepage losses will dilute the solute in the ground water and reduce its concentration. On the other hand, where a lake is gaining water from the aquifer because of ground-water discharge, the solute concentration in the lake will be affected by the rate and solute content of the ground-water inflow. For example, if a ground-water contaminant plume discharges into a lake, the lake will become contaminated (though most likely at much lower concentration levels than within the ground-water system). If this lake discharges into a stream, traces of the contaminants may be transported over long distances in relatively short time periods.

When a solute-transport package is included in the MODFLOW simulation (Ftype "CONC" exists in the MODFLOW name file), the model will compute the concentration of a solute at every node within the transport domain (which can encompass all or part of the MODFLOW grid). If the ground-water model includes the simulation of solute transport, the lake package includes the capability to account for the exchange of solute between the lake and the aquifer, as well as the flux of water. If a fluid flux exists between the lake and the aquifer in a model cell where concentration is calculated, then the solute flux between the lake and the aquifer can also be computed. Just as lake stage and volume can change over time by accounting for all gains and losses of fluid, the solute concentration in the lake after a given time increment can be computed by accounting for all solute inflows and outflows. The solute concentration also depends on the type of mixing that occurs between the inflows and the water in the lake at the start of a time increment.

In general, the volume of water in a lake is large relative to the flux through the lake, and circulation and flow-through times in a lake are faster than in a ground-water system. Therefore, it is assumed that complete mixing of all water in a lake occurs during a time step for the ground-water model. By assuming (1) complete and instantaneous mixing within the lake volume of all inflows to a lake, (2) that the time scale of changes in the ground-water system is substantially longer than the time scale of changes in surface water, and (3) that there are no reactions in the lake that affect solute concentration, a simple mixing equation can be used to calculate the solute concentration in the lake. This model does not account for flow dynamics within a lake, nor does it simulate spatial variations in water quality in a lake. Thus, if a lake is so large or deep that it remains unmixed or stratified for long periods of

time, or for any other reason, the time for complete mixing of water within the lake is much greater than the length of the time step used in the model, then the use of this model may not be appropriate.

Given that the above three assumptions are reasonable, conservation of mass requires that the sum of all solute mass entering the lake minus the sum of all solute mass leaving the lake must equal the change in solute mass stored in the lake during any given time increment. For a solute, this simple mass-balance statement may be expressed as:

$$\sum Q_i(\Delta t)C_i - \sum Q_o(\Delta t)C_o = V_l^n C_l^n - V_l^{n-1} C_l^{n-1}, \quad (16)$$

where

C is the solute concentration, M/L^3 ;

Q is the rate of fluid flow, L^3/T ;

 Δt is the length of the n^{th} time increment used to solve the solute-transport equation; the subscript o refers to flow out of the lake; the subscript i refers to flow into the lake; and the subscript l refers to the lake.

Note that each Q Δt term equals a volume. For clarity, however, equation 16 is written explicitly in terms of flow rates instead of fluid volumes because the length of the transport time increment may be less than the length of the time step used to solve the flow equation. For this same reason we also assume that the lake volume calculated for the flow time step, V_l^n , applies over all transport time increments used during that particular flow time step.

To calculate the new solute concentration in a lake at the end of a time increment, we rearrange equation 16 to solve for C_I^n , yielding:

$$C_{l}^{n} = \frac{\sum Q_{i}(\Delta t)C_{i} - \sum Q_{o}(\Delta t)C_{o} + V_{l}^{n-1} C_{l}^{n-1}}{V_{l}^{n}} . \tag{17}$$

Expanding terms to account for all individual elements of inflow and outflow yields:

where

si refers to streamflow into the lake from each tributary stream (indexed by k);

so refers to streamflow out of the reach (all streams leaving a lake would have the same concentration);

spi refers to the flux from the aquifer into the lake across each of M lake/aquifer cell interfaces;

spo refers to the flux from the lake to the aquifer across each of M lake/aquifer cell interfaces;

rnf refers to overland runoff directly into the lake;

p refers to precipitation directly onto the lake;e refers to evaporation directly out of the lake; and

w refers to withdrawals directly out of the lake or augmentation directly into the lake.

If w represents withdrawal, the concentration in the withdrawn water is equal to the concentration in the lake (that is, $C_w = C_l^n$). If w represents augmentation, C_w must be specified by the user. Where the lake is losing water to the aquifer, the solute concentration in the ground-water recharge is equal to the concentration in the lake. Where the lake is gaining water from ground-water discharge, the solute concentration (C_{spi}) is equal to the concentration in the aquifer at that specific node of the transport subgrid. If a lake is connected to a stream, then the USGS Stream Package (D.E. Prudic and L.F. Konikow, written commun., 2000) must be active in the MODFLOW simulation. The terms Q_{si} , C_{si} , and Q_{so} are all calculated by the Stream Package and transferred to the Lake Package. The term C_{so} is calculated by the Lake

Package
$$(C_{so} = C_l^n)$$
.

Note that for simplicity, it is assumed that the evaporative flux directly out of a lake contains no solute (that is, $C_e = 0.0$) and that evaporation consequently

$$C_{l}^{n} = \frac{(\Delta t) \left(\sum_{k=1}^{NTRIB} (Q_{si}C_{si})_{k} - \sum Q_{so}C_{so} + Q_{p}C_{p} - Q_{e}C_{e} + Q_{rnf}C_{rnf} - Q_{w}C_{w} + \sum_{m} (Q_{spi}C_{spi})_{m} - \sum_{m} (Q_{spo}C_{spo})_{m} \right) + V_{l}^{n-1}C_{l}^{n-1}}{V_{l}^{n}}, \quad (18)$$

increases the solute concentration in the water left in the lake. Under this assumption, equation 18 reduces to: lakes, each having distinct water budgets, stages, and volumes of water associated with various sources and sinks. When the stage rises sufficiently that both lakes

$$C_{l}^{n} = \frac{(\Delta t) \left(\sum_{k=1}^{NTRIB} (Q_{si}C_{si})_{k} - \sum Q_{so}C_{so} + Q_{p}C_{p} + Q_{rnf}C_{rnf} - Q_{w}C_{w} + \sum_{m} (Q_{spi}C_{spi})_{m} - \sum_{m} (Q_{spo}C_{spo})_{m} \right) + V_{l}^{n-1}C_{l}^{n-1}}{V_{l}^{n}} . \quad (19)$$

If a lake dries completely, however, no residual solute remains in the lake grid cells. This is consistent with the assumption that the drying was caused primarily by drainage and outflow, rather than by evaporation. Therefore, the solute-transport model does not include a mechanism to represent precipitation of salts as water evaporates and solubility limits are exceeded.

Because the solute-transport equation can be solved only within a subgrid of the primary MOD-FLOW grid (or domain), a lake cell could be located adjacent to an active grid cell where the aquifer concentration is unknown and undefined. If this occurs, then for parts of a lake that lie outside the transport subgrid, we assume that there is no change in concentration in the lake caused by the influx of ground water.

That is, for such cells it is assumed that $(C_{spi} = C_l^n)$. If the lake is losing water at such a location, the loss is accounted for in the lake budget, but the solute concentration in the seepage loss will have no influence on concentration in ground water and will not be accounted for in the ground-water solute budget. Thus, where a lake lies outside the transport subgrid, we can still account for changes in solute concentration in the lake caused by simple dilution (or mixing) effects related to stream inflow, precipitation, evaporation, and runoff. Obviously, if this condition is occurring in an area that is critical to the analysis, the transport subgrid should be expanded to encompass the entire lake area of interest.

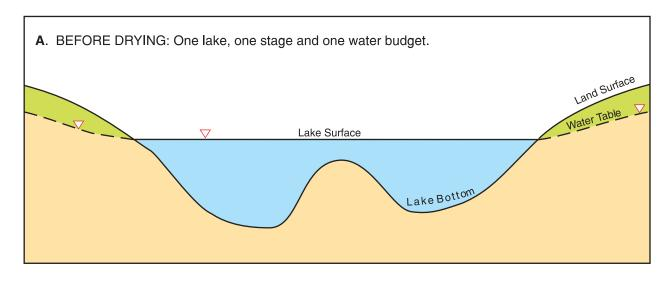
Coalescence and Separation of Lakes

In a previous section, it was noted that irregular lake bathymetry, coupled with substantial variations in lake stage, can lead to the drying of sections of a lake and to the subsequent rewetting of those sections. A related problem occurs when the drying section entirely separates two pools that were originally part of a single lake (fig. 2). Until the stage rises again to a sufficient elevation, the two pools will act as separate

coalesce into a single pool, a single stage, water budget, and set of volume fluxes will again characterize the system. As an example, Lake Brooklyn in north-central Florida (Merritt, 2000) may divide by gradual stages into 10 or more pools and later merge to become a single body of water once again as the stage increases.

The problem that presents itself in terms of representing lakes in a ground-water flow model is how to treat such a system of lakes in a consistent manner in calculations that involve substantial fluctuations in the ground-water table. The solution developed for inclusion in the USGS Lake Package requires the model user to provide time-invariant definitions of the lake geometry and the system of water-budget accounting. The user identifies in advance all important individual pools that can result from the lowest expected stage that could occur in the natural lake system or in scenarios posed for modeling. The individual pools, or "sublakes," are then represented as independent lakes in the input data specifications for the lake simulation. The user also specifies a heirarchy of lake systems, defined as sets of center lakes and surrounding, possibly connected, sublakes. The sublake of a center lake can also be specified to be a center lake of another lake system in a subsequent specification. Associated with each possible connection in a lake system is a sill elevation, defined as the elevation at which the center lake and the sublake are connected and have a common stage and water budget. Sill elevation is usually the elevation of the intervening land surface (when dry, fig. 2b), or shallow lake bottom (when wet, fig. 2a), between the two lakes.

Starting with the center lake of the first specified lake system, the lake and sublake stages and sill elevations are examined to determine the set of sublakes that are currently connected. If a connected sublake is a center lake in a subsequent lake system specification, the stages and sill elevations of the sublakes of that lake system are also examined and the sublakes possibly added to the current connected lake system.



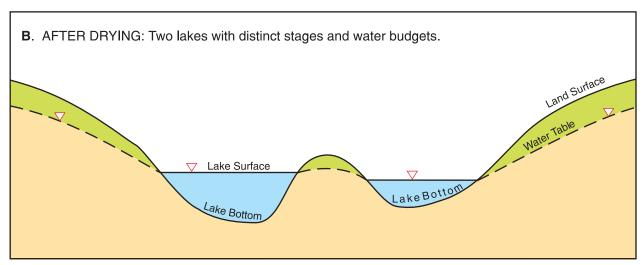


Figure 2. The drying of a lake and its separation into two lakes with distinct stages and water budgets.

When the complete connected lake system is determined, the solution to a system of simultaneous equations is applied to equalize stages in all of the connected lakes. In these equations, individual lake stages are weighted according to their current surface area. The first equation of the set of simultaneous equations, representing the principal of mass conservation, equates the change in volume $(A_1\Delta h_1)$ resulting from the stage correction to the main center lake (Δh_1) to the negative sum of the changes in volume of the remaining lakes $(A_i\Delta h_i)$ in the system of n connected lakes:

$$A_1 \Delta h_1 = -\sum_{i=2}^n A_i \Delta h_i , \qquad (20)$$

where

 A_i is the current surface area of lake i.

The remaining n-1 equations state that all connected lakes have the same stage:

$$\overline{h} = h_1^0 + \Delta h_1 = h_j^0 + \Delta h_j \qquad (1 < j \le n), \quad (21)$$

where

 \overline{h} is the corrected stage common to all the lakes, and

 h_j^0 is the simulated stage in lake j before the correction Δh_j is applied.

The solution is a series of n equations (i = 1,...,n) of the form:

$$\Delta h_{i} = \frac{\sum_{j=1, j \neq i}^{n} A_{j}(h_{j}^{0} - h_{i}^{0})}{\sum_{j=1}^{n} A_{j}} . \tag{22}$$

The Δh_i values are used to compute interchange volumes and the common stage \overline{h} .

In some trial simulations using this method, the stages of one or more smaller lakes determined to be part of the connected lake system received corrections that lowered their stages below their respective sill elevations. The scenario considered to be physically more realistic is that the smaller lakes with sill elevations that were intermediate between their simulated independent stages and the common stage computed by equation 22 would spill into the connected lake system until the stage of the smaller lake dropped to the sill elevation, at which time, the interchange of water would cease and the stage of the smaller lake would remain fixed at the sill elevation. Mathematically, this scenario places a constraint on the possible range of variation of the stage of some of the lakes in a connected lake system, and the solution developed above needed to be modified to take these constraints into account.

A logical check performed after equalizing the stages of a connected lake system determines if the stages of any sublakes have been drawn down below their sill elevations. If so, and these sublakes are denoted by indices j_m+1 to n, then the system of simultaneous equations (eqs. 20 and 21) is replaced by the following system of equations:

$$A_{1}\Delta h_{1} = -\sum_{i=2}^{j_{m}} A_{i}\Delta h_{i} - \sum_{i=j_{m}+1}^{n} A_{i} \left(h_{s_{i}} - h_{i}^{0}\right), \quad (23)$$

where

 h_{S_i} is the sill elevation for lake i, and:

$$\overline{h} = h_1^0 + \Delta h_1 = h_j^0 + \Delta h_j \qquad (1 < j \le j_m) . \tag{24}$$

The solution to this set of j_m equations is a set of j_m equations ($i = 1,...,j_m$) of the form:

$$\Delta h_{i} = \frac{\sum_{j=1, j \neq i}^{j_{m}} A_{j} (h_{j}^{0} - h_{i}^{0}) - \sum_{j=j_{m}+1}^{n} A_{j} (h_{s_{j}} - h_{j}^{0})}{\sum_{j=1}^{j_{m}} A_{j}} . \quad (25)$$

The stages of lakes denoted by indices j_m+1 to n are set equal to their sill elevations h_{si} . After equations 22 or 25 have been applied to equalize the stages within a connected lake system, the logic proceeds down the list of specified lake systems of center lakes and sublakes. If a center lake is found that has not been defined as part of a previous connected lake system, the steps above are repeated in an effort to define another connected lake system and to equalize stages. The logic proceeds in this way until the list of lake systems is exhausted.

The process of lake coalescence and stage equalization can be visualized with the help of an illustration (fig. 3). Figure 3a shows three sublakes, labeled 1, 2, and 3, of different surface area. Sublake 2 is considered to be the center lake and has the largest surface area. Sublake 1 has the smallest surface area. The sublakes are divided by land areas of low elevation, labeled A and B. Sublakes 1 and 2 are connected if the stage of each exceeds the elevation of land area A. Sublakes 2 and 3 are connected if their stages exceed the elevation of land area B. In figure 3a, all lake stages are below the elevations of land areas A and B (referred to previously as "sill elevations"). Therefore, the three lakes are separate and have independent water budgets and distinct stages that reflect local hydrologic conditions.

In figure 3b, the stages of the three sublakes have increased as a result of ground-water seepage influx, atmospheric recharge, anthropogenic augmentation, or some combination of those factors. Still treated as independent lakes by the logic of the Lake Package, the sublake stages exceed the "sill elevations" of the land areas A and B that divide them. The stage of the smallest sublake (1) is the highest of the three because, if all hydraulic properties and processes affect the sublakes equally and seepage inflow is considered to be proportional to the circumference of the lake, the stage of the sublake with the smallest surface area will increase the most. Because sublake stages exceed the respective sill elevations, equation 22 is applied three times to compute the stage corrections to give the sublakes a common stage, which is illustrated by figure 3c.

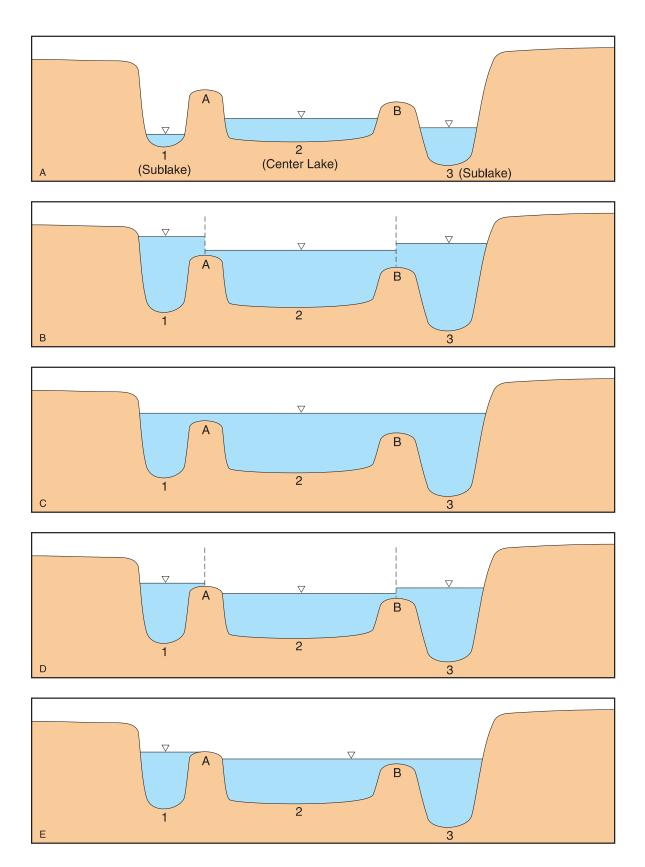


Figure 3. The process of sublake coalescence and stage equalization, as simulated by the Lake Package.

In figure 3d, the three sublake stages have increased because of inflows, as before, but the stage increases are not as great as in the case shown in figure 3b. Because the stages of sublakes 1 and 3 exceed the respective sill elevations, all three sublakes are considered connected, but when the stages are equalized using equation 22, the common stage falls below sill elevation A. To obtain a more realistic result (fig. 3e), the stage of lake 1 is set at its sill elevation (A) and sublakes 2 and 3 have their stages equalized by equation 25, which takes into account the limited volume of water contributed by sublake 1.

The model user should note that, although the logic described above has been tested and modified to be as robust as possible, nature can present a wide variety of unexpected scenarios that may defeat even the best-designed logical system. This is especially true for a system of logic designed to deal with the complex problem of coalescing and separating lakes. The model user should be prepared to modify and generalize the way the application problem is presented for modeling purposes to make the solution work with maximum effectiveness.

The situation in which a center lake is drawn down below the sill elevation of a large sublake by the equalization procedure has been investigated by the first author. This situation can occur when a center lake of a system of disconnected sublakes is simulated as receiving large surface-water inflows. Eventually, the stage of the center lake exceeds the sill elevation of one or more sublakes. Equalization of the stages may lead to the unrealistic result of the center lake being lowered below the sill elevation of the sublakes. A few time steps later, as the center lake continues to fill, the situation may recur. Eventually, the sublakes are filled and all lakes remain connected.

Unfortunately, because there may be many sublakes with differing sill elevations, the task of formulating a logical approach with sufficient generality to deal with all possible aspects of this situation has proved daunting. However, the lake coalescence logic has been formulated to ensure that the overall volume of water in the lake system is conserved, so there will be no error in the cumulative water budget, even when computed stages of the center lake oscillate in time. Possibly, this condition could be avoided by reposing the problem, perhaps by redefining the connected sublake network. Such a redefinition would involve primarily the appropriate selection of which sublake should be considered the center lake of the network.

As previously noted, the lake coalescense and division procedure cannot be used when MODFLOW is used in steady-state mode (one time step). However, preliminary runs can indicate the degree of subdivision that will occur at the approximate steady-state lake stage, and a final steady-state solution can be made with the correct subdivision specified as the lake-geometry definition.

Assumptions and Limitations

Many of the assumptions and limitations inherent in the design and implementation of the Lake Package have been discussed in previous sections of this report. Following is a summary of major considerations for the model user.

- It is assumed that the position and spatial extent of the lake volume is defined by the specification of a volume of inactive cells within a three-dimensional model grid. Because the model grid is used to define the lake volume, the lateral and vertical grid dimensions must be appropriately chosen so that the spatial extent and bathymetry of the lake are defined with the necessary accuracy. In some cases this may require a finer horizontal discretization in the vicinity of the lake and a finer vertical discretization than would be necessary to simulate heads in the aquifer.
- Layers containing lakes must be specified as either unconfined or convertible (LAYCON = 1 or 3), so that top and bottom elevations of layers can be conveniently defined.
- IBOUND matrix entries corresponding to grid cells that are identified as part of a lake should be set equal to zero.
- When the option of rewetting dry cells is not implemented, the model user must use the lakebed leakance specification to represent the combined leakance of the lakebed and the aquifer in the vertical direction.
- If the head in the aquifer drops below the bottom of a lake still containing water, the seepage rate from the lake is limited to that which would occur if the aquifer head were the same as the elevation of the bottom of the lake.
- In using the explicit method of updating lake stages, the time step length should be small enough that lake stages from the previous time step provide good estimates of lakebed seepage in the current time step.
- In using the explicit method of updating lake stages, there
 will be a limitation on time step size that must be
 observed to prevent timewise oscillations in lake stage.
 The size of this limit depends on the parameters of the
 application problem.

- Compared to the explicit method of updating lake stage, the semi-implicit and fully-implicit methods require more iterations, more run time, and tighter convergence criteria to minimize the percent discrepancy in the aquifer water budget.
- Lake-aquifer simulations may experience stability problems if inappropriate parameter values are specified in the input data for the setup of the wet-dry option.
- During a computational time period in which a dry lake rewets, the use of relatively small time steps will help to avoid substantial inaccuracies in the lake and aquifer water budgets.
- The method for rewetting a dry lake does not take into account the possible retarding effect of the lakebed.
- Only the explicit method of updating lake stage can be used when the Lake Package is used as part of a MODFLOW steady-state simulation.
- The method used for computing lake stages as part of a MODFLOW steady-state solution can fail if the initial estimate is substantially different from the solution value, so the user should choose an initial value that is as close as possible to the anticipated solution value.
- The method used for computing lake stages as part of a MODFLOW steady-state solution works better if the initial estimate and solution value are not on opposite sides of a layer boundary where a change in the lake surface area occurs.
- When the Lake Package is used as part of a MODFLOW steady-state solution, the option for simulating coalescing and dividing lakes will not work, and its use should not be attempted.
- The Lake Package is not suitable for simulating tilted aquifer systems having a tilted grid because the package assumes that lake stage is uniform across the entire surface area of the lake.
- The logic for simulating coalescing and dividing lakes is an attempt to generalize a set of conditions that can manifest a wide variety of characteristics. The user should be prepared to critically evaluate model results, repose the problem, and simulate it in alternative ways if initial attempts do not work well.
- If the Lake Package is used in conjunction with a MOC3D solute-transport simulation, the user should check that it is reasonable to assume complete mixing in the lake within the length of the time step in the model.

TEST SIMULATIONS

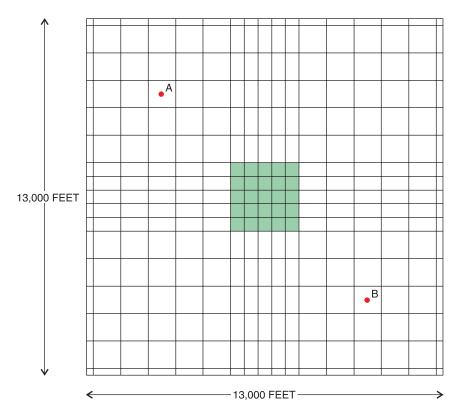
Four test simulations were run to develop examples that illustrate various features of the Lake Package. The general instructions for setting up and inputting data to run the Lake Package are presented in appendix 1. The first test simulation (app. 2) illustrates the interaction of a lake and aquifer as each reaches equi-

librium under time-invariant conditions. This problem is solved using MODFLOW in transient and steadystate modes. A special case of this test simulation illustrates the operation of the Lake Package as the lake and aquifer undergo a substantial degree of drying that causes desaturation of lake volume nodes and aquifer nodes. As part of this special case, the entire lake dries before the process is reversed and rewetting occurs. The second test simulation (app. 3) illustrates the operation of the Lake Package when two lakes have, and are interconnected by, inflowing and outflowing streams. The third test simulation (app. 4) illustrates the operation of the Lake Package in simulating the separation and coalescence of a group of lakes separated by land areas of low elevation, or, alternatively, a lake with several deep pools separated by areas of shallow-bottom elevation. The final test simulation (app. 5) illustrates the updating of a lake solute budget as the Lake Package is used in conjunction with MOC3D. Test simulations 1, 3, and 4 were performed using MODFLOW96. Test simulation 2 was performed using MODFLOW2000 so that it would be possible to link with the new USGS Stream Package (D.E. Prudic and L.F. Konikow, written commun., 2000), available only in MODFLOW2000.

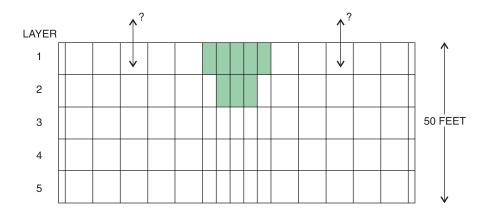
Test Simulation 1: Lake-Aquifer Equilibrium Simulation

Test simulation 1 (app. 2) represents a lake surrounded by a surficial aquifer. In a transient MODFLOW simulation, the heads and lake stage are allowed to respond interactively to time-invariant conditions until an equilibrium interactive state is reached. The same conditions are specified for a MODFLOW steady-state simulation in one computational time step. In both simulations, the initial conditions for head in the aquifer and the stage of the lake are artificially set at values appreciably different from the equilibrium values to more clearly illustrate the convergence process.

The aquifer segment is discretized laterally and symmetrically into 17 rows and 17 columns, as shown in figure 4a. The aquifer is discretized vertically into 5 layers that adjoin each other vertically (fig. 4b). The top layer is surficial (LAYCON = 1, as shown in the input data for the Block-Centered Flow Package in app. 2). In the transient simulation, the top layer is assigned a storage coefficient equal to the estimated specific yield of 0.20. The storage coefficient specification is omitted in the steady-state simulation. Layers 2 through 5 are considered convertible (LAYCON = 3)



A. Plan view -- Shaded area is the surface extent of lake cells in layer 1. Interior grid dimensions are 500 and 1,000 ft. Border row/column cells are 250 ft. thick. A and B denote the locations of hypothetical observation wells.



B. Cross-sectional view -- Shaded area is the cross section of the lake. Although a nominal 10 ft. thickness is shown for layer 1, the upper surface of layer 1 is not actually specified, and lake stages and aquifer water-table altitudes may rise higher than the nominal surface shown above.

Figure 4. The lateral and vertical grid discretization for test simulation 1.

between confined and unconfined states; in the transient simulation, layers 2 through 5 are assigned primary storage coefficients of 0.0003 (confined) and secondary storage coefficients of 0.20 (if they convert to unconfined). The Lake Package requires that layers 2 and 3 be considered convertible so that top and bottom elevations will be specified in the input to the Block-Centered Flow Package. In test simulation 1, layers 2 through 5 are each considered to be 10 ft thick. The input logic of MODFLOW does not require a top elevation to be specified for layer 1. Formally, there is no upper limit on computed heads or lake stages in layer 1. The assigned bottom elevations for layers 1 through 5 in the simulation are 107, 97, 87, 77, and 67 ft, respectively. A uniform and horizontally isotropic hydraulic conductivity of 30 ft/d is assigned to all layers of the model grid, and represents flow in a semi-permeable surficial aquifer composed of silty sands. The vertical hydraulic conductivity is also 30 ft/d, resulting in a vertical leakance value of 3 d⁻¹ between each successive pair of layers and assuming a nominal thickness of 10 ft for layer 1.

The grid cells that correspond to the lake volume must be assigned a zero inactive cell code (IBOUND = 0) in the input to the Basic Package (app. 2). It is also necessary to specify a wet-dry value of zero for these cells in input to the Block-Centered Flow Package if the wetting capability of MODFLOW is enabled. The lake volume cells are shown as shaded areas in the planar and cross-sectional view of the model grid in figures 4a and 4b. These same cells are assigned an identification number of 1 (to associate them with lake "number 1") in the matrices in the input to the Lake Package (app. 2).

Further input to the Lake Package designates that a lakebed leakance of 0.1 d⁻¹ be assigned to all lake/aquifer cell interfaces in each layer, and that 110 ft be the initial lake stage. The last input line to the Lake Package specifies recharge and evaporation rates for the lake of 0.0116 ft/d (the average rainfall rate) and 0.0103 ft/d, respectively. Recharge to the aquifer, which is specified by the input to the Recharge Package (app. 2), also is equal to the average rainfall rate of 0.0116 ft/d. The Evapotranspiration Package (app. 2) specifies the "evapotranspiration surface," the elevation in the aquifer below which evapotranspiration (ET) is assumed to decline linearly. This elevation is represented as sloping from 160 ft in the west to 140 ft in the east, except in the lake area, where the elevation is specified as 3 ft below the lakebed (this means that in the possible case of lake drying, land-surface ET

from the water table under the dry lakebed is at the maximum rate if the water table is not deeper than 3 ft below the lakebed). Away from the lake, the ET surface is an implicit representation of land surface, since the latter is normally equal to or slightly above the ET surface. The extinction depth is specified to be 15 ft, and the maximum potential evapotranspiration rate is specified to be 0.0141 ft/d.

The initial head in each model layer is set equal to 115 ft by the Basic Package. The Flow and Head Boundary Package (Leake and Lilly, 1997) is used to set boundary conditions (160 ft on the western boundary, 140 ft on the eastern boundary, and varying linearly between these values along the northern and southern boundaries), which are specified as constant in time.

A list of selected sections of output from the transient run of test simulation 1 follows the listing of input in appendix 2. This application of the Lake Package used 24,602 elements of the "X array." Following a list of lakebed leakance values is a list of cell interfaces between the aquifer and the lake volume that are identified by the Lake Package based on the input data. In this list, there may be two or more cell interfaces associated with each aguifer grid cell, depending on the lake geometry. Together with the cell location are a code (ITYPE) that identifies the plane in which the cell interface lies, and the assigned lakebed leakance value. (ITYPE = 0 for a cell interface in a horizontal plane across which vertical flow between adjacent model layers occurs, ITYPE = 1 or 2, respectively, for a lateral-flow cell interface in a vertical plane in the x or y coordinate directions, respectively.) The subsequent list of "interface conductances for lakes" associates conductance values (in the last column) with each of the lake/aquifer cell interfaces. The two previous columns are the conductances associated with the lakebed and the aguifer, respectively. If the "wet-dry" option were not used (IWTFLG = 0), only the lakebed leakance would be listed, and its value would be considered to include the aguifer leakance. When the conductances are in the lateral direction (column 5, ITYPE = 1 or 2), they are expressed as values per unit thickness. Vertical conductances (column 5, ITYPE = 0) are for the entire lake/aquifer cell interface. Following the conductance table is a table presenting the stage-volume relation for the lake as represented in the model grid.

The results of the transient run are shown in figure 5 and in additional output included in appendix 2 following the stage-volume table. Both water-table altitudes and the lake stage converge asymptotically to

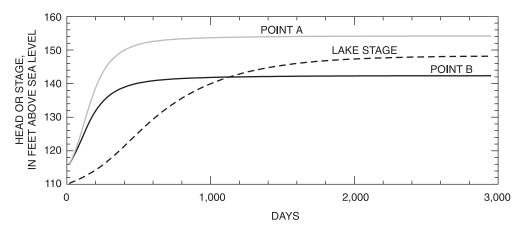


Figure 5. Selected heads in the aquifer and the lake stage computed by test simulation 1 - transient run to equilibrium. Locations of points A and B are shown in figure 4.

equilibrium values (fig. 5). The water-table altitudes approximately converge in about 1,000 days and the lake stage in about 2,000 days of simulation time. The list of selected model output shows results for time step 10 after about 175 days (d) and at the end of the run (after 5,000 d). The hydrologic budget summary for the lake at time step 10 shows that only inflow to the lake occurs through the lakebed. The stage is still quite low (113.6 ft). The MODFLOW volumetric budget for the aquifer also shows zero cumulative lake seepage under the "IN" heading (into the aquifer from the lake), and over 2x10⁷ cubic feet (ft³) under the "OUT" heading (out of the aquifer into the lake). The percent discrepancy is small, a desirable result indicating a good solution in which the various water fluxes balance each other. The MODFLOW solution using the SIP solver required 8 iterations to converge in time step 10.

The hydrologic budget summary for the lake at the end of the transient run shows that both inflows to the lake and outflows from the lake occur through the lakebed; the lake outflows exceed the lake inflows by almost 50 percent for the final 113.7-day time step. The volumetric budget for the aquifer (rates for the time step) shows the same ratio of inflowing (to the aquifer) and outflowing (from the aquifer) lake seepage rates for the time step. The cumulative percent discrepancy in the MODFLOW solution is small, indicating a good balance of computed water fluxes. The lake stage has increased to over 148 ft. An examination of additional output indicates that inflows to the lake from the aquifer occur in columns 8 and 9 of the grid, and outflows from the lake to the aguifer occur in columns 10, 11, and 12, which is consistent with the model design that specifies boundary head values that slope downward toward the east.

Semi-implicit and fully implicit lake stage calculations

When a semi-implicit calculation for lake stages was specified in the Lake Package input (THETA = 0.50 on the second line of input shown in app. 2), the simulated lake stage differed from that simulated by the explicit method (THETA = 0.0) by 0.01 ft, and the cumulative percent discrepancy was 0.02 percent, an acceptable value. Time step 10 took 12 iterations to converge. When lake stage was calculated fully implicitly (THETA = 1.0), the simulated lake stage differed from that simulated by the explicit method by 0.03 ft and the cumulative percent discrepancy was 0.03 percent, still an acceptable value. Time step 10 took 26 iterations to converge.

Steady-state solution

The transient MODFLOW run (explicit case) was converted to a steady-state run by making minor changes to the input data sets for the Basic Package (BAS), the Block-Centered Flow Package (BCF), and the Lake Package (LAK), appendix 2, as follows.

- 1. The last record of the input to the BAS was modified to make PERLEN = 1.0 and NSTP = 1 (stress period length a nominal 1 day and 1 time step in the stress period).
- 2. The first entry on the first line of input to the BCF was changed from 0 to 1 (steady-state input flag) and all lines of input for "storage coefficient," "primary storage coefficient," and "secondary storage coefficient" were deleted.
- 3. The second and third lines of input to the LAK were modified as shown in appendix 2. The two new parameters added to the list on the second line are the maximum number of iterations (50) of the

Newton's method solution for equilibrium lake stage in each MODFLOW iteration and the convergence criterion (0.001 ft). The two new parameters added to the list on the third line (100.0 and 170.0 ft) are the minimum and maximum allowable values for lake stage.

Selected sections of the output from this run are included in appendix 2. The Newton's method solution for lake stage convergence required two iterations at the start of the 472 MODFLOW iterations, but only required one iteration near the end. The solution for lake stage converged to a listed value of 148.28 ft, about 0.01 ft different from the listed stage value from the transient run, an acceptable result. (The actual difference was 0.0030 ft.) The percent discrepancy in the MODFLOW solution was small. Specifications of THETA = 0.50 and 1.00 had no effect on computed results, which was to be expected as implicit solution weighting factors have significance only in transient calculations.

Drying and rewetting

As a final test of the transient model based on the simple case of a single lake without stream connections, the lake was allowed to dry under idealized and extreme simulated drought conditions before the conditions specified for the previous transient and steady-state simulations were reestablished. This was done by specifying two 5,000-d stress periods instead of one, the first representing a drying scenario, and the second a return to previous environmental conditions. This goal was accomplished by making minor changes to the transient-run input data sets (app. 2) for the Basic Package (BAS), the Evapotranspiration Package (EVT), the Recharge Package (RCH), and the Lake Package (LAK), as follows.

- 1. The fourth field of the first record of input to the BAS, specifying the number of stress periods, was changed from 1 to 2. The last record of input was repeated for a second stress period. In addition, the initial heads in the aquifer, first five of the last six lines, were changed from 115 ft to 145 ft to enhance and better illustrate the results of the simulation.
- 2. The value for maximum ET rate (0.0141 ft/d) used previously in the transient and steady-state equilibrium runs was increased to 0.0412 ft/d in the first stress period. This value is larger than would be reasonable in nature, but serves the

- purpose of this exercise by enhancing the simulated drying of the aquifer. A record with three fields was added at the end of the input data set for the EVT to indicate that a new value for the maximum ET rate was to be read for the second stress period. Then a value of 0.0141 ft/d, the previous maximum ET rate, was entered on an additional line.
- 3. The last two records of the input data set for the RCH were repeated for a second stress period with a recharge rate specified to be the same (0.0116 ft/d) as for the transient and steady-state equilibrium runs described previously. The recharge rate for stress period 1 was changed from 0.0116 ft/d to 0.0 to represent drying conditions.
- 4. The input data set for the LAK was modified as shown in appendix 2. One change was the first entry in the third record (initial lake stage). The value was changed from 110 ft to 140 ft to enhance and better illustrate the results of the simulation. Two more records were added at the end of the input data set for a second stress period with environmental parameters having the same values as for the transient and steady-state equilibrium runs described previously. In the record for the first stress period, the lake recharge (rainfall) rate was changed to 0 ft/d, and the evaporation rate was quadrupled to 0.0412 ft/d. This rate is not realistic but serves the purpose of this exercise by causing the simulated lake to go dry.

In addition to these changes, the number of records in the output control (OC) input data set are doubled to provide for twice the number of time steps as required for the transient equilibrium run described previously. The sequence of drying and rewetting is shown in figure 6, and abbreviated output for various time steps is shown in appendix 2. In time step 30, the drying is well underway but the stage (124.77 ft) is still above the bottom of the uppermost layer of grid cells (fig. 6). The surface area of the lake is listed as 6,250,000 square feet (ft²), which is the combined area of the twenty-five 500-ft x 500-ft lake cells as indicated by the input to the Lake Package for layer 1. In time step 70, drying has progressed to the point that the lake surface (at 102.61 ft) is between the top and bottom of layer 2. The lake surface area is now listed to be 2,250,000 ft², which is the combined area of the nine 500-ft x 500-ft lake cells shown in the input to the Lake Package for layer 2. In time step 76, the stage

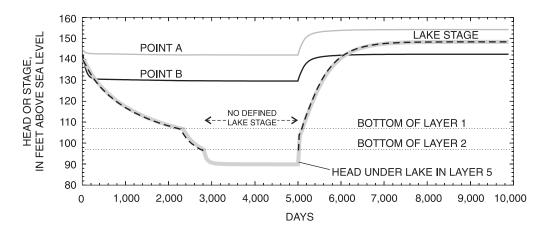


Figure 6. Selected heads in the aquifer and the lake stage computed by test simulation 1 - drying and rewetting case. Locations of points A and B are shown in figure 4.

goes below 97 ft (the bottom of layer 2) and the Lake Package recognizes that the lake has gone dry. In time steps 77-100, the lake remains dry, the last computed value for stage remains unchanged, and the surface area is listed as zero. All atmospheric and other fluxes to and from the lake are listed as zero.

When atmospheric recharge to the lake and aquifer begin in stress period 2, and lake evaporation is reduced to 25 percent of the value for the first stress period, heads in the aquifer beneath the lake recover quickly, as shown in figure 6 and by comparing values listed for step 2, period 2, with values listed previously for step 70, period 1 (app. 2). In time step 2, stress period 2, the logical test for rewetting a lake is satisfied, and the lake is assigned a stage of 103.77 ft. Aquifer heads and the lake stage continue to recover quickly, and by the end of the second stress period, time step 100, the lake stage has converged to the value, 148.29 ft, previously computed in the transient and steady-state equilibrium simulations.

Test Simulation 2: Stream-Lake Interconnections

In test simulation 2 (app. 3), a stream passes through two lakes (fig. 7). Thus, both lakes have inflowing and outflowing streams, and the outflowing stream for the upper lake is the inflowing stream for the lower lake. This test simulation specifies lake and aquifer characteristics and stresses similar to those of test simulation 1, which makes possible an evaluation of the influence of inflowing and outflowing streams on lake stages, given the described aquifer conditions. Results provide a striking contrast with the results

of conditions specified in test simulation 1, where an isolated lake interacted solely with the surrounding aquifer. The test simulation is first performed using transient calculations, and is then performed again using steady-state calculations. Lake stage was computed explicitly (THETA = 0.0).

As shown in the input data for the Basic, Block-Centered Flow, and Discretization Packages (app. 3), the grid of test simulation 1 has been enlarged with the addition of 10 additional rows. The coding of the matrix input to these three packages and the Lake Package (app. 3) shows that there are now two lakes identical in dimension and configuration to the single lake of test simulation 1 and separated by 5 rows representing an intervening distance of 5,000 ft (fig. 7). The two lakes are given identification numbers 1 and 2 in the input to the Lake Package (app. 3). Aquifer hydraulic conductivity, leakance, and storage coefficients are as for test simulation 1. The hydraulic conductivity of the lakebed (0.10 ft/d) is the same as in test simulation 1. The initial aguifer head is 115 ft in all layers and the initial stages in the upper and lower lakes are each 130 ft. Recharge, evaporation, and evapotranspiration (ET) coefficients are the same as for test simulation 1, although the ET surface has been expanded and revised to show the presence of two lakes (app. 3). Boundary head values are as in test simulation 1, and are input using the Flow and Head Boundary Package (FHB).

As shown by the input data (app. 3) to the Stream Package (D.E. Prudic and L.F. Konikow, written commun., 2000), an arbitrary inflow amount of 6.9 x 10^5 ft³/d is assigned to the uppermost reach in the system (reach 1 of stream segment 1). The length

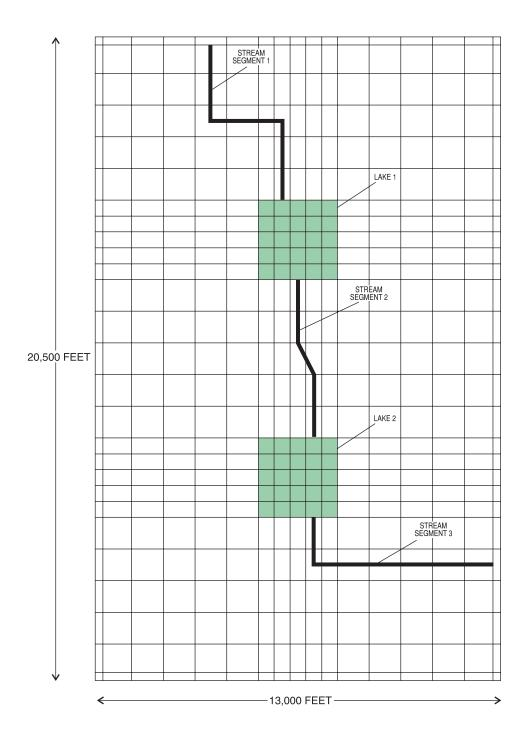


Figure 7. Relation of streams and lakes to the model grid used for test simulation 2.

of each individual reach is obtained from the dimensions of the model grid (fig. 7). Most reaches are specified to be 1,000 ft in length and all are at least 500 ft in length. Stream segment 1 has 8 reaches and flows into lake 1. The elevation of the top of the streambed drops from 124 to 117 ft between the centers of the upper and lower reaches. (The specified streambed elevations are for the upstream and downstream ends of the segment.) Stream segment 2 has 6 reaches and flows out of lake 1 and into lake 2. The elevation of the top of the streambed at the reach centers drops from 114.5 to 111 ft in the segment. Stream segment 3 flows out of lake 2 and has 8 reaches. The top of the streambed at the reach centers drops from 109 to 103 ft in the segment. The streambed is assumed to be 0.5 ft thick everywhere, and arbitrary uniform values are assigned for streambed hydraulic conductivity (0.5 ft/d), stream width (5 ft), and roughness coefficient (0.05). Stream stage is calculated by Manning's formula (ICALC = 1) and not prespecified. The streambed hydraulic conductivity value is sufficiently high to allow small exchanges of water with the surficial aquifer. In this example, it is assumed that there is no precipitation on the stream surface, evaporation from the stream surface, or overland runoff to the stream.

Because of the stream connections, lake stages remain well below the stage computed for the isolated lake in test simulation 1. By time step 200, at the end of the 1,500-d simulation, aquifer heads in the interior part of the grid have greatly increased except in the immediate vicinity of the lakes, as shown in selected pages of the output file for the simulation. With an outflow elevation to a stream segment of 114.85 ft, the stage of lake 1 converges to 118.1 ft, and with a stream outflow elevation of 109.4 ft, the stage of lake 2 converges to 113.2 ft. These stages are 25-30 ft below the equilibrium stage of the isolated lake of test simulation 1.

The hydrologic budget for the lake shows that, while the inflow to the upper stream segment remains fixed as a model parameter, ground-water and surfacewater inflows to each lake are balanced by water that discharges to its downstream stream segment. As a result, the stream system, as described in the input to test simulation 2, acts as a highly effective drain for the lake/aquifer system. The depth of flow in stream segment 2 is about 2.5 ft and the depth of flow in stream segment 3 generally is about 2.5-3 ft. The volume of water leaking from the aquifer to the stream generally is about 2 to 3 percent of the flow of each reach.

In this test simulation, the time step length did not exceed 12 d. This restriction was made necessary by the tendency of flows in the stream/lake system to become unstable and oscillate in successive time steps when the time-step length became greater than about 20 d. The tendency for oscillatory behavior is likely related to the relative rapidity of streamflow in relation to ground-water flow and the resulting large surfacewater fluxes that are computed. When time steps are large, minor approximation errors can produce large errors in the surface-water terms that are part of the water budgets for the lakes.

The steady-state run was prepared using the same techniques described for test simulation 1. In addition, initial stages in the upper and lower lakes were specified to be 120 ft and 115 ft, respectively. Minimum and maximum allowable stage ranges were specified as 97 ft (the lake bottom) and 130 ft, respectively. The solution for each lake stage in each MODFLOW iteration was expected to satisfy a closure criterion of 0.001 ft in no more than 50 iterations.

Results (app. 2) show that MODFLOW required 30 iterations to achieve a steady-state solution, far less than the 472 required in test simulation 1. In early iterations, the steady-state solution for equilibrium lake stage took as many as 17 iterations, far more than the maximum of 2 iterations per time step required in test simulation 1.

The test problem was rerun with the width of the stream segments increased to 7 ft. However, the steady-state MODFLOW run could not be made to converge, even by the use of initial values close to the known solution. The exact cause of the instabilities was not determined. Further work is needed to develop techniques for obtaining stable steady-state solutions when large surface-water fluxes characterize a stream-lake system. When the stream segments widths were specified to be 6.5 ft, convergence of the solution was achieved in 75 MODFLOW iterations, in each of which as many as 21 iterations were required for convergence of lake stages to equilibrium.

Test Simulation 3: Sublake Separation and Coalescence

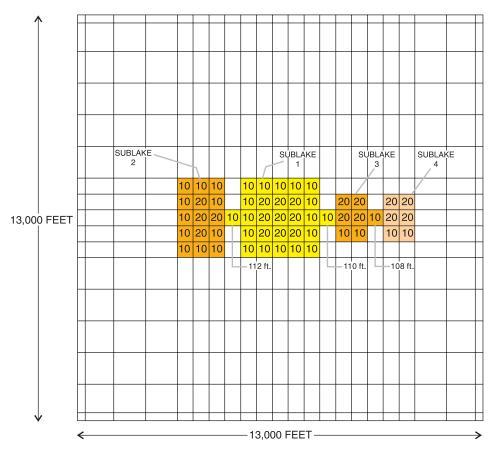
The hypothetical lake of test simulation 3 (app. 4) has four pools sufficiently deep that they do not dry in the simulated drying scenario. The pools are separated by shallow areas that do become dry during the simulated drying scenario, but are inundated during

simulated periods of normal recharge and drying. A situation is thus posed for analysis using the Lake Package in which a single lake (fig. 8) dries and separates into several isolated pools, each having its own stage and water budget, during periods of extended drying with little recharge. Then, during periods of normal recharge and drying, the pools coalesce back into a single lake having a single stage and water budget.

It was noted previously that the Lake Package can represent this situation if the potentially separate pools are treated consistently as separate lakes. Specifications are entered as part of the input data to indicate that groups of these pools (sublakes) coalesce into a single lake when the stages of one or more exceed specified "sill elevations." These specifications entail the identification of sets of lakes where one is consid-

ered a center lake and the others as potentially connected sublakes. The specifications are heirarchical in that a sublake of one specification can be a center lake for a subsequent specification of a set of lakes. The program logic considers all sets of center lakes and sublakes in each time step to develop the largest possible set of connected sublakes. Then, stages of all the sublakes in the identified connected lake system are equalized, subject to the restriction that no sublake can be drawn down below its sill elevation.

The first line of the Lake Package input specifies that there are four lakes in the simulation. The matrix input of the Basic, Block-Centered Flow, and Lake Packages (app. 4) show the grid cells occupied by the sublakes, with the Lake Package input identifying the individual sublakes by number. The lakes are



Shaded areas depict sublakes or pools. Numbers in shaded blocks indicate simulated depth of sublake in that column of grid cells.

Figure 8. Model grid representing a lake that is subdivided into separate pools as the stage decreases and is connected by shallow areas when the stage increases in test simulation 3.

described as occurring in the uppermost two layers of the five-layer grid. The grid of test simulation 1 has been enlarged laterally by the addition of five columns to accommodate the four-lake system (app. 4, input for the BCF package), although the overall dimension remains the same. Lines near the end of the Lake Package input that appear before the specification of recharge and evapotranspiration rates specify that there are two connected lake systems and specify the sublakes and their sill elevations. The first specification identifies sublake 1 as a center lake and sublakes 2 and 3 as potentially connected to sublake 1 at sill elevations of 112 and 110 ft, respectively. The next specification identifies sublake 3 as a center lake and sublake 4 as potentially connected to sublake 3 at a sill elevation of 108 ft. At each time step, the program logic attempts to identify the largest possible set of connected sublakes, possibly all four sublakes.

Aquifer hydraulic conductivity, leakance, hydraulic conductivity of the lakebed, and storage coefficients are the same as for test simulation 1 (app. 4, input data for the Block-Centered Flow and Lake Packages), although the grid has changed. The initial head in the aquifer and initial lake stage are 115 ft (app. 4, input data for the Basic and Lake Packages). Boundary head values are specified by the Flow and Head Boundary Package (app. 4) to slope linearly from 160 ft on the western boundary to 140 ft on the eastern boundary, as in all previous test simulations, and do not vary with time. In the first of two 400-day stress periods, which is the drying period, aquifer and lake recharge are zero, but the lake evaporation rate is high (0.0412 ft/d) (app. 4, input data for the Lake and Recharge Packages). The specified rate of maximum potential aquifer ET for the first stress period also is high (0.0412 ft/d). This rate is the same as for the drying/rewetting scenario of test simulation 1. The ET surface has been expanded and revised to show the presence of the fourlake system (app. 4, input data for the Evapotranspiration Package). In the second of the two stress periods, representing normal recharge and drying conditions, aquifer and lake recharge rates are 0.0116 ft/d, and the lake evaporation rate is 0.0103 ft/d. The specified rate of maximum potential ET for the aguifer is 0.0141 ft/d.

The sublakes are connected in the beginning of the test simulation. The output from time step 15 (simulation time 66 d) (app. 4, selected pages from printed results) shows that slightly different stages, ranging from 112.39 to 112.46 ft, are computed for the four sublakes by individual sublake water-budget

equations, and the stages are then equalized to 112.40 ft after the program logic determines that all four sublakes are connected. The output lists the volume corrections associated with the slight stage corrections. These values are listed again as "connected lake influxes" in the lake budget summary. By time step 20 (simulation time 95 d), the stages in sublakes 1 and 2 have dropped below the sill elevation of 112 ft. Lakes 1, 3, and 4 are still connected and their stages are equalized at 111.36 ft. The stage in lake 2 is computed by the normal water-budget procedure to be 111.41 ft. By time step 30, only sublakes 3 and 4 are connected, at a stage of 109.34 ft. In time step 40, the water-budget stage (before equalization with other connected lakes) of smaller sublake 4 is still above the sill elevation, but the stage adjustment lowers the stage below the sill elevation, which is considered to be physically unrealistic. A program check activates an additional logical process to set the stage of sublake 4 at 108 ft and to put the remaining excess water in sublake 3, raising the stage of sublake 3 slightly by 0.01 ft to 107.08 ft. All of the stage adjustments described thus far and in the following paragraphs preserve the overall volume of water in the lakes. By time step 50 (simulation time 400 d), none of the sublakes are connected, and each has a stage and water budget independent of the others.

After normal recharge and drying rates are reestablished in stress period 2, aquifer heads and sublake stages begin to rise. By time step 25 (simulation time 529 d), the water-budget stage of sublake 3 has reached 110.15 ft, above the sill elevation of 110 ft, although the water-budget stage of the larger sublake 1 is only 102.96 ft. Sublake 3 is connected to sublake 4, which has a water-budget stage of 110.53 ft, because the intervening sill elevation is only 108 ft. The stage equalization process recomputes a common stage below 110 ft, because of the greater surface area of sublake 1. However, such a stage reduction for sublakes 3 and 4 is considered unrealistic because it should not be possible to lower the stages of sublake 3 or sublake 4, which connects to sublake 1 through sublake 3, below the sill elevation of 110 ft. The logic checks in the Lake Package detect these inconsistencies, and the stages of lakes 3 and 4 are set at the sublake 3 sill elevation of 110 ft. The stage of sublake 1 is then recomputed to be 103.35 ft, only slightly greater than that computed by its independent waterbudget equation.

In time step 30 (simulation time 569 d), the stages of all three sublakes are computed by their independent water budgets to be above the respective sill elevations for each sublake (112 ft for sublake 2, 110 ft for sublake 3, and 108 ft for sublake 4), and the stage of center lake is computed to be 108.33 ft. But, the equalization calculation lowers the three sublakes below the 110-ft sill elevation. Therefore, the stages of sublakes 2, 3, and 4 are set at the appropriate sill elevations (112 ft and 110 ft). The corrected stage of center lake is then computed to be 108.83 ft.

By time step 40 (simulation time 667 d), the four computed water-budget stages range from 114.03 to 114.62 ft, all sublakes are connected, and the equalized stage is 114.24 ft. The MODFLOW cumulative-volume water budget for the aquifer at the end of time step 40 estimates the percent discrepancy to be zero to two decimal places, indicating a good balance among computed influxes and effluxes. Beneath the sublakes, aquifer heads are above 113 ft and range substantially higher elsewhere.

Test Simulation 4: Simulation of Solute Concentrations

This test case is designed to illustrate the solute-transport capabilities of the Lake Package (app. 5). The test case is inspired by a sewage plume in a sand and gravel aquifer in Cape Cod, Massachusetts, as documented by LeBlanc (1984). At the Cape Cod site, effluent from a sewage treatment plant was the source of a plume of contaminated water. One edge of the plume appeared to intersect and (or) pass under part of Ashumet Pond. The test case is a highly simplified and idealized abstraction of the field conditions at the


Table 1. Parameters and properties used in test simulation 4

[ft/d, foot per day; ft, foot; d, day; µg/L, micrograms per liter]

Parameter/property	Value
Horizontal hydraulic conductivity	250 ft/d
Vertical hydraulic conductivity	125 ft/d
Thickness	120 ft
Porosity	0.30
Lakebed leakance	10.0 d ⁻¹
Recharge rate	4.79 x 10 ⁻³ ft/d
Longitudinal dispersivity	20.0 ft
Horizontal transverse dispersivity	2.0 ft
Vertical transverse dispersivity	0.2 ft
Diffusion coefficient	$0.0 \text{ ft}^2/\text{d}$
Initial concentration	0.0 μg/L
Source concentration	500 μg/L

Cape Cod site. Although parameter values and boundary conditions were selected on the basis of reported field conditions, this example analysis is not intended to yield an accurate simulation of the actual flow field or observed plume in Cape Cod.

In the test case, the aquifer is moderately permeable and is assumed to have homogeneous properties and uniform thickness (table 1). The boundary conditions, which are illustrated in figure 9, were designed to produce flow that is generally from north to south.



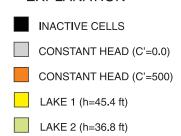


Figure 9. Boundary conditions and areal grid for test simulation 4.

Constant-head conditions were specified along the northern and southern edges of the model domain, and no-flow boundaries set along the east and west edges. Constant-head elevations were specified as 50.0 ft along the north boundary, except at the nodes representing the inflow from the sewage treatment effluent where the fixed heads were 50.15 ft in the two middle nodes and 50.10 in the two outer nodes. The constant-head elevations were set at 28.0 ft along the southern boundary. Two lakes are located within the model domain, although the lakes are not connected to each other or to any streams. Uniform recharge is applied to the top model layer. It is assumed that the average flow field could be adequately represented by a steady-state head distribution.

Because boron-concentration data were available for both the plume and the sewage effluent, boron was selected as the analog for the Cape Cod test case. For this test simulation, it was assumed that boron is a nonreactive constituent. It was further assumed that molecular diffusion is negligible in contributing to solute spreading at the field scale. As a result, hydrodynamic dispersion could be related solely to mechanical dispersion, which is computed in MOC3D as a

function of the specified dispersivity of the medium and the velocity of the flow field. Initial concentrations of boron in the aquifer and in the lakes were assumed to be zero, whereas the concentration in the sewage effluent was assumed to be $500~\mu g/L$ at all times. The solute-transport model was run for a stress period of $25~\nu g$ years.

For the numerical model, the aquifer was discretized into 8 layers (each 15 ft thick), 36 rows (at equal spacing of 405.7 ft), and 23 columns (at equal spacing of 403.7 ft). The constant-head boundaries were placed in all 8 layers at the map locations shown in figure 9. The contaminant source, however, was introduced only into the upper two model layers (that is, in a total of 8 cells altogether). The lakes were assumed to penetrate only the first model layer. Selected parts of the input data files are shown in appendix 5; the complete set of input data files will be available for downloading over the internet at the same site where the code is available.

Selected output for this test problem is also shown in appendix 5. The strongly implicit procedure was used to solve the flow equation. A total of 752 iterations were required to converge to a solution.

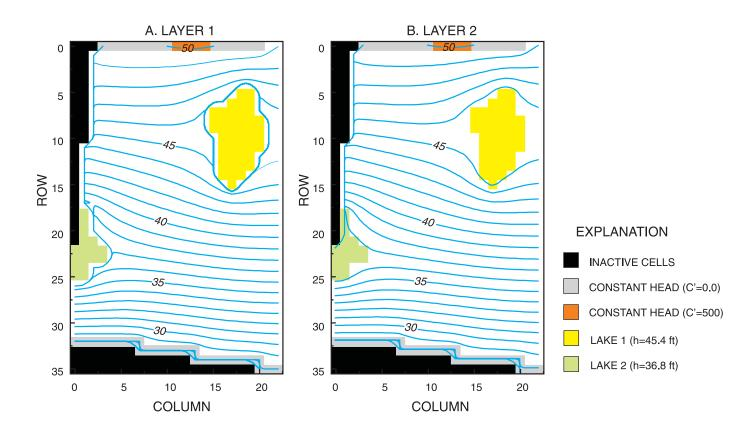


Figure 10. Calculated steady-state heads in (A) layer 1 and (B) layer 2.

The simulation required 36 min 23 sec of central processing unit (CPU) time on a Silicon Graphics Unix workstation. The calculated steady-state head distributions in layers 1 and 2 are shown in figure 10. The heads in layers 3 through 8 are almost identical to the heads shown for layer 2 (fig. 10b). As expected, the flow is generally from north to south, and the impact of the lakes on the flow field is substantial. In layer 1 (fig. 10a), the position of the lake corresponds with inactive aquifer cells; in layer 2, the good hydraulic connection with the lakebed results in nearly a flat horizontal hydraulic gradient in head under the lake. The northern part of the lake gains water through ground-water discharge to the lake, whereas the southern part of the lake loses water through ground-water recharge to the aquifer. As listed in the main MOD-FLOW output file (app. 5), the model calculated the steady-state stage in lake 1 to equal 45.4 ft and in lake 2 to equal 36.8 ft. Because of recharge over the entire surface, there is a slight vertically downward flow in most areas. Overall, the heads show a good qualitative agreement with the observed water-table map for the area of the sewage plume on Cape Cod (LeBlanc, 1984, p. 8). Lake 1 in the model is the analogue for Ashumet Pond.

The MOC3D solute-transport model required 1,128 time increments to solve the transport equation for a 25-year stress period. The solution used the implicit dispersion solver, 27 particles per cell, and a value of CELDIS = 0.75. The calculated boron concentration in lake 1 during the 25-year simulation period is shown in figure 11. (This plot was constructed from the output file from the GAGE

package—testcase.gs1 in this case—after converting the output units of time in days to time in years.) The leading edge of the plume reaches the upstream edge of lake 1 after about 4 years, at which time, the concentration in the lake begins to increase rapidly. After about 23 years, the part of the plume close to the source and near the lake has stabilized and the concentration in the lake reaches an equilibrium concentration of about $31 \, \mu g/L$.

As the lake concentration increases, the lake acts as a source of contamination to the aquifer in the areas where the aquifer is gaining water (or being recharged) by seepage losses out of the lake. Although the lake substantially dilutes the contaminants entering from the aquifer, in effect, the lake provides a short circuit for the transmission of low levels of the contaminant. This is evident in figure 12, which shows the computed solute distributions in layers 1, 3, and 5 after 25 years. The low-concentration part of the plume emanating from the downgradient side of lake 1 has advanced farther, and is wider, than the main plume that emanated directly from the source at the northern edge of the model. A comparison of concentration levels at different depths in the system indicates that in the southern half of the area, concentrations generally increase with depth. In contrast, in the northern half of the area, but downgradient from the source, the highest concentrations occur in layer 3. These various patterns result from the dilution effect of recharge of uncontaminated water at the water table coupled with the consequent downward component of flow, which causes the solute to sink slowly as it migrates to the south.

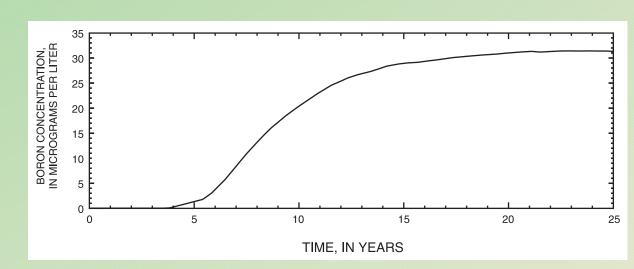
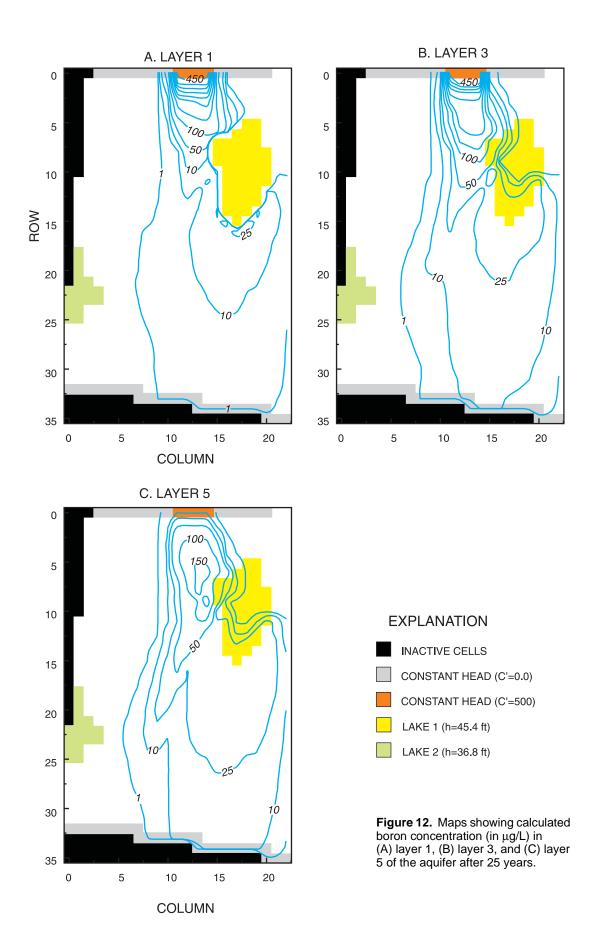


Figure 11. Plot showing calculated boron concentration in lake 1 for 25-year simulation period.



The length of the transport time increment in this example is about 8.1 days. It is assumed that complete mixing occurs within the lake in this time or less. But even if it took two to three times longer for lake water to effectively mix completely, it probably would not induce any meaningful errors in the solution. If this were the case, the increase in lake concentration at the southern side of the lake (farthest from the inflow seepage area) might lag that shown in fig. 11 by an equivalent period of time (shifting the curve to the right by an amount that is insignificant relative to the 25-year time scale). Similarly, the inflow of contaminants from the lake to the aquifer near the downgradient side of the lake may lag by a few weeks relative to what was computed here, which also would have an insignificant effect on the position of the plume shown in fig. 12.

Calculating the lake concentration directly would not have been possible if the lakes in this system had been represented using other available MODFLOW packages or options, such as general-head boundaries or constant-head boundaries. Similarly, it would not have been possible to simulate the impact of the time-varying solute concentration in the lake on the downgradient ground-water system. This test case demonstrates that these effects can be important. The inclusion in the Lake Package of the ability to calculate lake concentrations will enhance its applicability to a broader range of field problems.

IMPLEMENTATION OF THE LAKE-AQUIFER INTERACTION PACKAGE IN THE GROUND-WATER FLOW MODEL

The Lake-Aquifer Interaction Package (LAK3), also referred to simply as the Lake Package, is designed for incorporation into the USGS threedimensional finite-difference modular ground-water flow model (MODFLOW), which was documented by McDonald and Harbaugh (1988). LAK3 was specifically designed for incorporation into MODFLOW-96 (Harbaugh and McDonald, 1996a,b) but has also been revised for use with MODFLOW-2000 (Harbaugh and others, 2000). LAK1 is the designation of the Lake Package developed by Cheng and Anderson (1993), and LAK2 is used to designate the Lake Package prepared by the first author for the earlier (1988) version of MODFLOW. The version of the Lake Package reported by Council (1998) also received the LAK2 designation.

LAK3 consists mainly of six FORTRAN subroutines (modules) that are called by the MAIN program of MODFLOW: LAK3AL, LAK3RP, LAK3AD, LAK3ST, LAK3FM, and LAK3BD. The first three characters identify the modules as being part of the Lake Package; the next character identifies the version number of the module, and the last two characters identify the type of procedures performed by the module according to conventions used in common with other MODFLOW packages. The division of procedures among the various modules is also consistent with other MODFLOW packages. LAK3AL allocates memory to arrays used by the rest of the package; LAK3RP reads input data and prepares coefficient arrays for use in computations; LAK3AD advances the lake budget to the next time step; LAK3ST sets the IBOUND array for recharge and ET calculations; LAK3FM formulates the aquifer leakage terms added to the ground-water solution matrices; and LAK3BD computes the water budget for each lake. Subsequent sections provide expanded descriptions of these six modules. In addition, a seventh module (LSN3RP) is called internally within the LAK3RP module (MODFLOW-96) or from MAIN (MODFLOW-2000) to retrieve stream/lake interface parameters. Revisions to the MAIN program include adding the alpha code LAK in position 22 of the CUNIT data statement. Using the alpha code LAK in the first field of a line in the input list of input file unit designations tells the model that the Lake Package will be used in the current MODFLOW run.

In many potential applications of MODFLOW and the Lake Package, cells that are either part of the aquifer or those designated as lake volume cells could become dry as a result of applied stresses that would lower the water table or lake stage. Module LAK3ST was developed to scan vertical columns of grid cells to determine whether lake volume grid cells were present in the vertical columns, and if so, whether these cells were dry. The result, in the case of recharge and ET applied to the uppermost wetted cell in a grid column, was to determine whether or not aquifer recharge and ET fluxes should be applied in a given vertical column of grid cells. Depending on results of the scan, entries in the IBOUND array of MODFLOW were temporarily modified (given negative values) so that aquifer recharge and ET would be applied to the correct vertical columns of the model grid. A subsequent call to LAK3ST resets the IBOUND array elements to their previous values. LAK3ST is called before and after MODFLOW calls to RCH5FM, RCH5BD, EVT6FM, and EVT6BD.

The ET Package was modified as part of a recent USGS study using the Lake Package (Merritt, 2000) to apply ET fluxes to the uppermost wetted cell (option NEVTOP = 3) and renamed EVT6. (The capability to choose the uppermost wetted cell for recharge was available in previous versions of the Recharge Package). The present Lake Package is fully compatible with both EVT6 and the previously available ET package (EVT5), and with any choice of a value for NEVTOP acceptable to the package used, as the argument lists are the same. However, the appropriate module names have to be used in the call statements in the MAIN package.

Module LAK3AL

A generalized flow chart for module LAK3AL is shown in figure 13. Operations are carried out in the following order.

- 1. Print message identifying the package.
- Read the number of lakes (NLAKES) and the cellby-cell storage flag (ILKCB). Read the degree of implicitness (THETA) and, if a MODFLOW steady-state solution is specified (ISS > 0), the maximum number of iterations and convergence criterion for lake stage computation by Newton's method.
- 3. Allocate storage for the arrays (table 2) used by the Lake Package for aquifer head/lake stage simulation with MODFLOW. Other arrays used for solute transport simulation with MOC3D are listed separately in a subsequent section.
- 4. Calculate and print the amount of space used by LAK3.
- 5. Return.

Module LAK3RP

A generalized flow chart for module LAK3RP is shown in figure 14. Operations are carried out in the following order.

- 1. Read initial lake stages. If steady-state run, also read maximum and minimum allowable lake stages.
- 2. If MOC3D is to be used for solute transport calculations, read initial solute concentrations for all lakes.

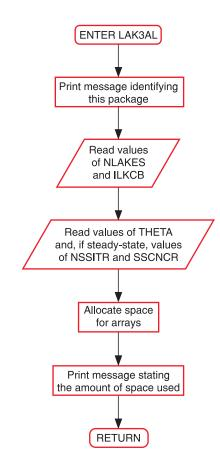


Figure 13. Generalized flow chart of the module LAK3AL.

- 3. Read array for each layer showing location of lakes in that layer of the grid. Read array for each layer specifying lakebed leakances for each grid cell in the layer.
- 4. Search lake location matrix, column by column, to identify aquifer cells that border lake volume grid cells. For each lake/aquifer interface, store cell location, interface orientation, the associated lake identification number, and the lakebed leakance. Set LKNODE equal to the number of interfaces detected and print table of interface information. (LKNODE should be less than the default value of MXLKND, which is two times NODES, where NODES is the total number of cells in the MODFLOW grid. If the number of interfaces detected exceeds MXLKND, the MODFLOW run terminates with an error message.)

Table 2. Arrays used by the Lake Package for aquifer head/lake stage simulation

[Dimensions: MXLKND, maximum allowable number of lake/aquifer cell interfaces; NLAKES, number of lakes; NSS, number of stream segments; NODES, total number of cells in model grid; NCOL, NROW, and NLAY, the number of columns, rows, and layers, respectively, in the MODFLOW grid; NCLS, number of connected lake systems, ICMAX, maximum number of sublakes in a connected-lake system]

	Location	
Variable name (Dimensions)	in X-Array	Definition
BEDLAK(MXLKND)	LCCOND	Lakebed leakances at lake/aquifer cell faces
CNDFCT(MXLKND)	LCCNDF	Lake/aquifer conductances or unit depth conductances across lake/aquifer cell faces
ILAKE(5,MXLKND)	ICLAKE	Grid location, orientation, and lake ID of lake/aquifer cell interface
STAGES(NLAKES)	LCSTAG	Lake initial stages
PRCPLK(NLAKES)	LCLKPR	Lake precipitation rates
EVAPLK(NLAKES)	LCLKEV	Lake evaporation rates
WTHDRW(NLAKES)	LCWTDR	Lake artificial withdrawal rates
RNF(NLAKES)	LCRNF	Overland runoff rates for lakes
ITRB(NLAKES,NSS)	INTRB	ID's of stream segments flowing into lakes
IDIV(NLAKES,NSS)	INDV	ID's of stream segments flowing out of lakes
STGOLD(NLAKES)	ISTGLD	Lake stages at the end of the previous time step
STGNEW(NLAKES)	ISTGNW	Lake stages computed in the current time step
ICS(NLAKES)	IICS	Number of sublakes in each multiple-sublake system
ISUB(NLAKES,NLAKES)	IISUB	Lake ID's of sublakes in multiple-sublake systems
SILLVT(NLAKES,NLAKES)	ISILL	Sill elevations between sublakes in multiple-lake systems
MSUB(NLAKES,NLAKES)	IMSUB	Identifiers of lakes in connected set
MSUB1(NLAKES)	IMSUB1	Number of connected lake sets determined by lake package
LKARR(NODES)	IBNLK	Location of lakes in grid
LKARR1(NROW,NCOL,NLAY)	IBNLK	Location of lakes in grid
BDLKNC(NODES)	ILKBL	Lakebed leakance values
BDLKN1(NROW,NCOL,NLAY)	ILKBL	Lakebed leakance values
EVAP(NLAKES)	LKACC1	Evaporation flux for each lake during the current time step
PRECIP(NLAKES)	LKACC2	Recharge flux for each lake during the current time step
SEEP(NLAKES)	LKACC3	Ground-water seepage flux for each lake during the current time step
SURFA(NLAKES)	LKACC4	Current surface area for each lake
SURFIN(NLAKES)	LKACC5	Sum of stream inflows for each lake during the current time step
SURFOT(NLAKES)	LKACC6	Sum of stream outflows for each lake during the current time step
VOL(NLAKES)	LKACC7	Current total volume of each lake
GWIN(NLAKES)	LKACC8	Ground-water seepage influx to each lake during the current time step
GWOUT(NLAKES)	LKACC9	Ground-water seepage efflux from each lake during the current time step
DELH(NLAKES)	LKACC10	Computed lake stage change for each lake during the current time step
TDELH(NLAKES)	LKACC11	Cumulative lake stage change for each lake from the beginning of the run
NCNT(NLAKES)	LKNCNT	Temporary array of counters used in connected-lake logic
KSUB(NLAKES)	LKKSUB	Temporary array of lake numbers used in connected-lake logic
STGADJ(NLAKES)	LKSADJ	Stage adjustments for connected lakes
FLXINL(NLAKES)	LKFLXI	Connected-lake interchange fluxes
NCNST(NLAKES)	LKNCNS	Temporary array of counters used in connected-lake logic
SVT(NLAKES)	LKSVT	Temporary array of sill elevations used in connected-lake logic
JCLS(NCLS,ICMX)	LKJCLS	Temporary array of counters used in connected-lake logic
LDRY(NODES)	LKDRY	Indices of lake cells that are dry in the current time step
BOTTMS(NLAKES)	IBTMS	Bottom elevations of lakes
BGAREA(NLAKES)	IAREN	Surface areas of lakes in uppermost layer
NCNCVR(NLAKES)	LKNCN	Counters used to indicate convergence of lake stages in steady-state simulation
DSRFOT(NLAKES)	LKDSR	Sums of stage-flow derivatives used in steady-state solution for lake stages
SSMN(NLAKES)	LKSSMN	Minimum lake stages allowed in steady-state solution
SSMX(NLAKES)	LKSSMX	Maximum lake stages allowed in steady-state solution
SUMCNN(NLAKES)	LKCNN	Sums of conductances used in lake seepage calculations
SUMCHN(NLAKES)	LKCHN	Sums of conductances times heads used in lake seepage calculations

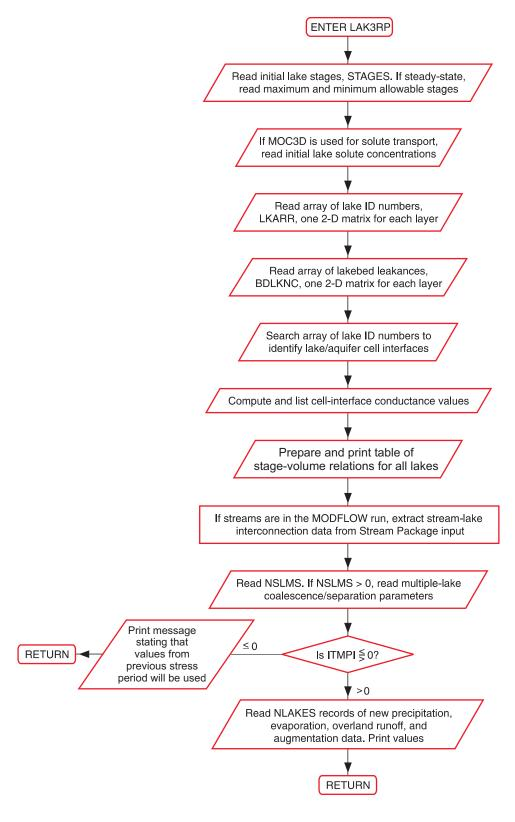


Figure 14. Generalized flow chart of the module LAK3RP.

- 5. Compute lake/aquifer cell-interface conductances (CNDFCT) based on lakebed leakances and the aguifer hydraulic conductivity. Values for lateral cell-interface conductances (across vertical interfaces) are computed as unit depth quantities. Values for vertical cell-interface conductances are absolute quantities. Both lateral cellinterface conductance/depth values and vertical cell-interface conductances are computed by determining the conductance of fluid movement through a distance of half a grid cell of aquifer material (either CNDFC2 or CVWD/2), computing the lakebed conductance (CNDFC1) based on the input leakance values, and combining the two values harmonically. If the "wet-dry" option of MODFLOW is not used (IWTFLG = 0), vertical cell-interface conductances are based solely on the specified input lakebed leakance values (CNDFCT = CNDFC1). If lateral anisotropy exists, aguifer material conductances in the lateral column direction are multiplied by the specified factor (TRPY). For each lake, the lowest elevation of the lake bottom is detected and saved in the array BOTTMS. A table of cell-interface conductances is printed.
- 6. Prepare tables of stage/volume relations for all lakes, and print in a format that is readily conducive to graphical display. Each table has 150 values that range from the bottom of the lake to an arbitrary elevation above the bottom of the uppermost model layer.
- 7. If streams are in the MODFLOW run, call module LSN3RP to extract stream-lake interconnection data from input to the Stream Package. Inflowing and outflowing stream segment numbers are stored in arrays ITRB and IDIV, respectively, and the maximum numbers of inflowing and outflowing streams for all the lakes are stored as variables NTRB and NDV, respectively.
- 8. Read NSLMS, the number of multiple-lake systems. If NSLMS is greater than zero, read NSLMS pairs of records, the first of which identifies lakes as sublakes of multiple-sublake systems that can coalesce into a connected lake or divide into separate lakes. The second record of each pair gives the sill elevations at which the center lake and the sublakes are connected. Print a table of input specifications.
- 9. Check the value of ITMP1. If it is less than or equal to zero, previously specified values of lake recharge, evaporation, overland runoff, and

withdrawal rates will be used in the current stress period. If ITMP1 is greater than zero, new values for lake recharge, evaporation, overland runoff, and withdrawal rates will be read for use in the current stress period. Print table of values input in this step.

10. Return.

Module LSN3RP

A generalized flow chart for module LSN3RP is shown in figure 15. Operations are carried out in the following order.

1. Loop through array of stream segments used by the Stream Package. If the stream segment flows into a lake (the value of IOTSG associated with the stream segment < 0), save segment number in array ITRB used by the Lake Package. If stream segment originates in a lake (the value of IDI-VAR associated with the stream segment < 0), save segment number in array IDIV used by the Lake Package.




Figure 15. Generalized flow chart of the module LSN3RP.

- 2. Compute the maximum number of streams inflowing into any lake and store as variable NTRB used by the Lake Package. Compute the maximum number of streams originating in any lake and store as variable NDV used by the Lake Package.
- 3. Return.

Module LAK3AD

A generalized flow chart for module LAK3AD is shown in figure 16. Operations are carried out in the following order.

- 1. If this is the first time step of the simulation, set the values of the array STGOLD equal to the values of the array STAGES that contains the initial stages of all lakes in the simulation.
- 2. If this is not the first time step of the first stress period, reset the values of STGOLD to the values of STGNEW, values of lake stage that were computed in the just-completed previous time step.
- 3. If solute transport is being simulated with MOC3D, initialize matrix of cell-by-cell flow terms, FLOB, to zero.
- 4. Return.

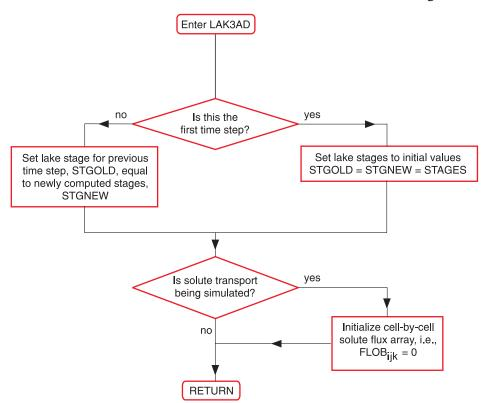


Figure 16. Generalized flow chart of the module LAK3AD.

Module LAK3ST

Module LAK3ST is called once before each of the MODFLOW calls to RCH5FM, EVT6FM, RCH5BD, and EVT6BD with the parameter NFLG set equal to 0. The module is called again after each of those MODFLOW calls with the parameter NFLG set equal to 1. A generalized flow chart for module LAK3ST is shown in figure 17. Operations are carried out in the following order.

- 1. Loop through the array of lake/aquifer cell interfaces. For interfaces in the vertical direction only (ITYPE = 0), if NFLG = 0, set the IBOUND value of the overlying lake cell equal to -7, but only if the lake stage is sufficiently high that the cell contains water. If the overlying cell does not contain water, the IBOUND value is set equal to 0 (actually, the value should already be 0). If NFLG = 1, the IBOUND value of the overlying lake cell is reset to 0.
- 2. Return.

Module LAK3FM

A generalized flow chart for module LAK3FM is shown in figure 18. Operations are carried out in the following order.

- Sum stream inflows into each lake and stream outflows from each lake. If the MODFLOW solution is steady-state, sum the stream outflow/stage derivative values computed by the Stream Package.
- 2. If the MODFLOW solution is transient, skip to step 3. If the MODFLOW solution is steady-state, then perform a maximum of NSSITR iterations of the Newton's method solution for equilibrium lake stages, or until the solution converges (maximum lake stage <SSCNCR). In each Newton's method iteration. compute and sum seepage rates (FLOBOT) for all lake/aquifer cell interfaces, compute and sum recharge and evaporation fluxes for

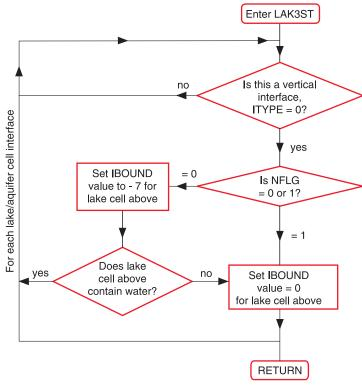


Figure 17. Generalized flow chart of the module LAK3ST.

the lake surface, and then apply the Newton's method formula to update the equilibrium stage estimate for each lake.

3. Compute and sum seepage rates (FLOBOT) for all lake/aquifer cell interfaces, while incrementally adjusting the MODFLOW solution matrices RHS and HCOF for the cell seepage rates and summing recharge and evaporation fluxes for the lake surface. The calculation of cell face seepage is slightly different for lateral interfaces than for vertical interfaces because the conductance values stored for lateral interfaces are for a unit thickness and must be adjusted for the saturated thicknesses of the surficial or convertible (LAYCON =1 or 3) grid cells. For a vertical interface, the values used to increment the RHS matrix element and whether or not the HCOF matrix element is incremented depend on whether the aquifer head is above or below the bottom of the lake cell. Values of sums for evaporation (EVAP), precipitation (PRECIP), and lake surface area (SURFA) are incremented only for vertical interfaces and when the overlying lake volume cell is at least partly saturated.

- 4. Apply the water-budget equation to recompute the stage (STGNEW) of each lake. The recomputed stage is used only if the cell seepage estimates are partly implicit and the MODFLOW solution is transient and requires more than one iteration.
- 5. Return.

Module LAK3BD

A generalized flow chart for module LAK3BD is shown in figure 19. Because of the complexity of the logic for analyzing multiple-lake systems for connectedness, an additional flow chart is included (fig. 20) to present these procedures in greater detail than can be shown in figure 19.

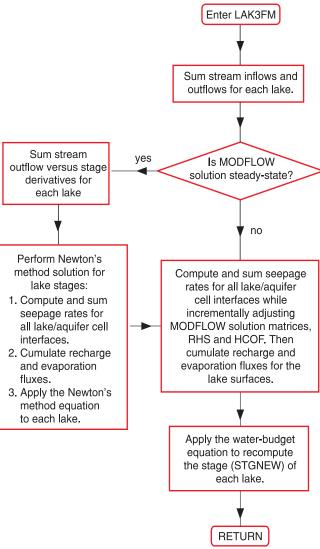


Figure 18. Generalized flow chart of the module LAK3FM.

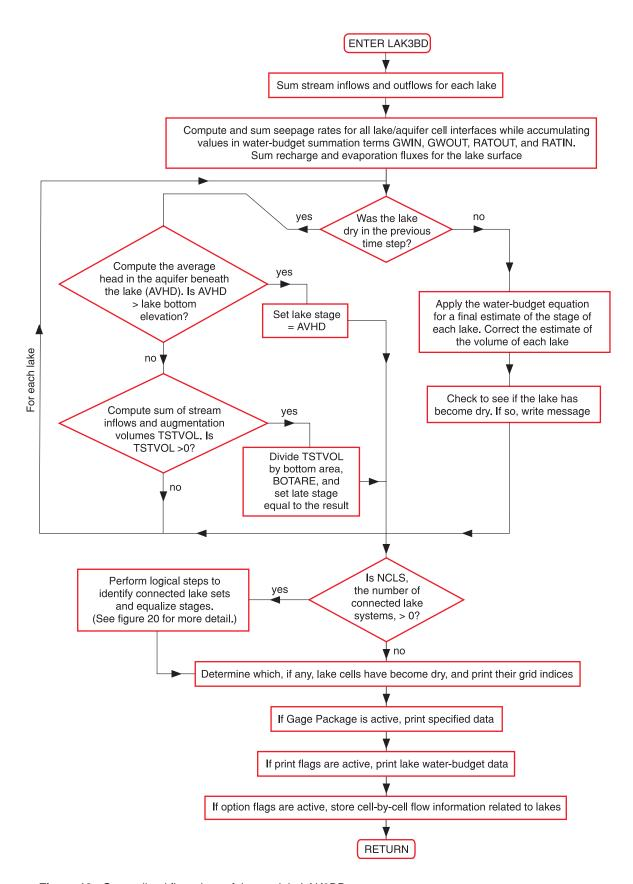
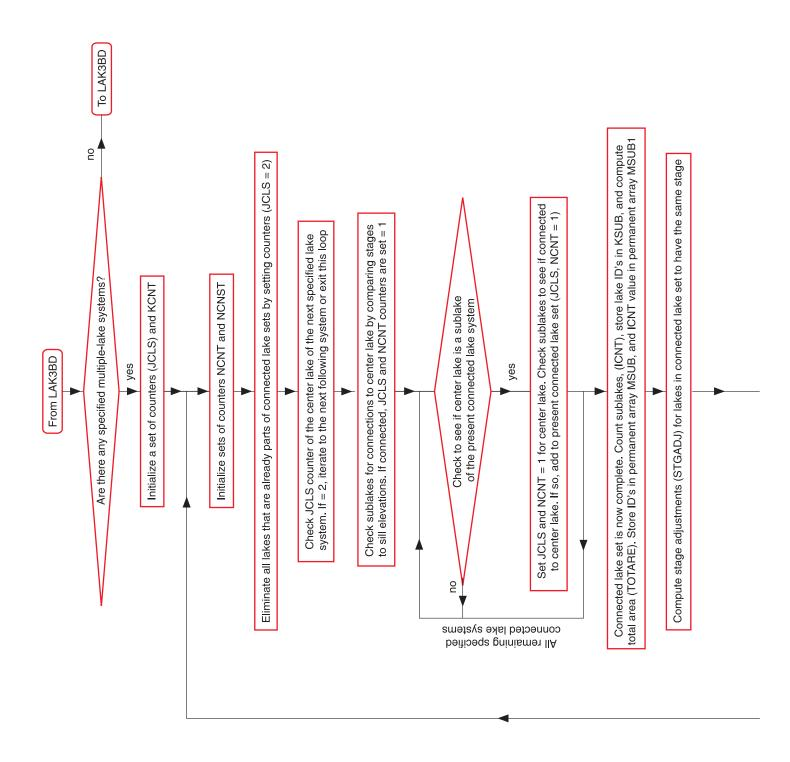


Figure 19. Generalized flow chart of the module LAK3BD.



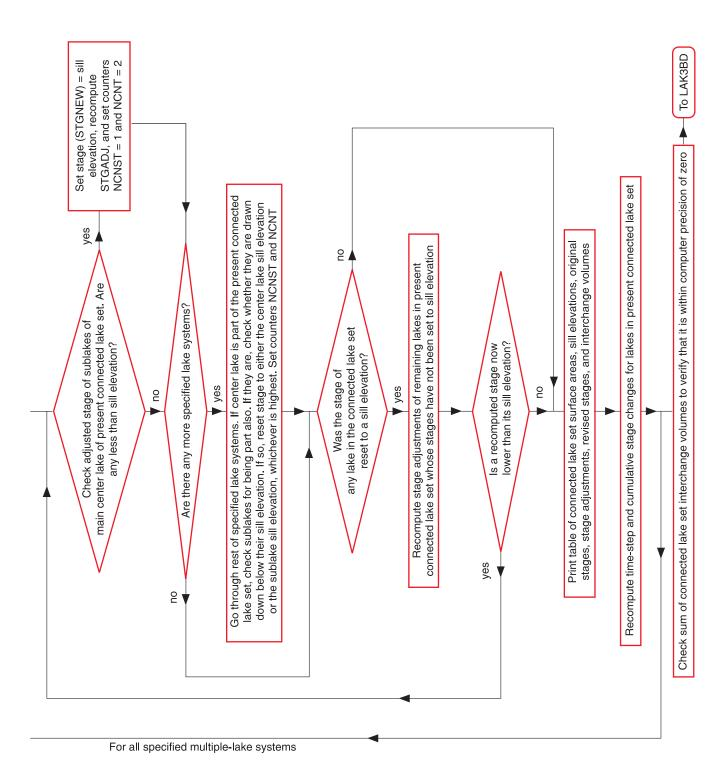


Figure 20. Generalized flow chart of the procedure for analyzing multiple-lake systems in module LAK3BD.

- Operations are carried out in the following order.
- Sum stream inflows into each lake and stream outflows from each lake. Individual streamflow quantities were previously computed and stored by the Stream Package of MODFLOW.
- 2. A final set of calculations to determine the rates of seepage (FLOBOT) through the lake/aquifer cell interfaces is performed. The calculations for lateral and vertical interfaces are similar to those described in module LAK3FM. Recharge (PRECIP) and evaporation (EVAP) fluxes for each lake are summed for vertical interfaces and when the overlying lake volume cell is at least partly saturated, as are lake surface areas (SURFA) and volumes (VOL). Values are integrated over the time step before summation.
- 3. After each calculation of a value of seepage through a lake/aquifer cell interface, values are accumulated in the water-budget summation terms. Depending on a user input specification, all seepage terms are printed or stored in cell-bycell flow terms. All seepage inflows to lakes for each lake (GWIN) and for all lakes (RATOUT) are summed. All seepage outflows from lakes for each lake (GWOUT) and for all lakes (RATIN) are summed. Individual lake seepage sums are to be used for printouts of individual lake budgets, and totals for all lakes are to be used for printouts and analysis of the aquifer water budget.
- 4. If the volume of water in a lake from the previous time step is positive (lake is not dry), the water-budget equation is used for a final estimate of the stage and volume of each lake. This step is omitted in MODFLOW steady-state runs. A check is performed to determine whether the new volume of the lake is less than zero (if the lake has become dry).
- 5. If the lake volume from the previous time step was less than zero (the lake was dry), the average head in aquifer grid cells beneath the deepest part of the lake is computed and compared with the bottom elevation of the lake. If the average head value exceeds the bottom elevation of the lake, reset the lake stage to the average head value. This rewets the previously dry lake. If the lake remains dry, sum stream inflows and artificial augmentation inflows. If this sum is positive, divide by the bottom surface area and set the rewetted lake stage equal to the result.
- 6. If multiple-sublake systems are specified in the simulation (NCLS > 0), the list of multiple-sublake systems is processed to determine sets of connected lakes. After the current stages of sublakes of a center lake are checked against sill elevations to determine whether they are connected to the center lake, center lakes of other sublake systems are checked to determine if they are connected sublakes of the original system. If they are connected sublakes, sublakes of the other systems are checked to determine if they are also part of the connected system. When the complete set of connected sublakes is determined, stages are equalized in all sublakes of the connected system based on current lake surface areas. A subsequent check determines whether any sublakes have been lowered below their sill elevations by this procedure. If so, those sublake stages are fixed at the appropriate sill elevation and the equalization procedure is performed again, subject to the constraints on the volume of water contributed by lakes with stages set equal to their sill elevations. All lakes previously identified as part of connected lake systems are excluded from further consideration as the logic proceeds in the loop to subsequent specifications of center lake/sublake systems. Time-step and cumulative stage changes are recomputed for all lakes that are part of connected lake systems. A check on the sum of connected lake interchange volumes is performed. The procedures for analyzing multiple-lake systems for connectedness are presented in figure 20.
- 7. A check is made for lake volume cells that have become dry. The total number of such cells and their grid indices are printed.
- 8. If the Gage Package is being used and solute transport is not being computed, ASCII-formatted records of the current simulation time and the newly computed lake stage and volume are written to the chosen file.
- 9. If print flags have the right values, Lake Package summary tables with time-step information, lake budget information, new stages, stage changes, lake volumes, and surface areas are printed.
- 10. If option flags have the right values, seepage rates and fluxes are entered into cell-by-cell flow storage locations.
- 11. Return.

INTEGRATION WITH SOLUTE-TRANSPORT PACKAGE

The solute-transport package of MODFLOW (Konikow and others, 1996; Kipp and others, 1998) has been modified to ensure compatibility with the Lake Package, which is documented in this report, and with the Stream Package (D.E. Prudic and L.F. Konikow, written commun., 2000). The new code allows the model to calculate the concentration of a single solute in a lake or series of lakes based on a mass-balance approach that accounts for all inflows and outflows of

both water and solute. Thus, the model allows solute to From main be routed through a stream **MODFLOW** routine network that may connect to a lake and accounts for Solve flow equation for time step (MODFLOW) Calculate stream budget Update solute concentration for flow time step in isolated and headwater lakes (Subroutine STRM3BD) (Subroutine CILK3BD) Formulate solute source-Route solute through sink terms at stream nodes: stream network; update preliminary downstream concentration in streams routing of solute (based on and interconnected lakes known lake concentrations (Subroutines CSTR3BD & CLAK3BD) (subroutine CSTR3FM) Compute solute budgets Formulate solute sourcefor streams and lakes; sink terms at lake nodes; use update solute source terms known lake concentrations for transport equation (subroutine CLAK3FM) (Subroutines CSTR3BD & CLAK3BD) Solve solute-transport equation for next transport time increment time step (MOC3D) completed? yes Total Final yes no simulation time output; completed? end

Figure 21. Flow chart illustrating major calculation steps in integrated lake, stream, and solute-transport packages, starting with solution to flow equation by MODFLOW solver package.

inputs from (and seepage losses to) heterogeneous ground-water systems, in which the solute concentration may vary greatly in space and time.

The major steps in the calculation procedure of the integrated package are illustrated in figure 21. Solute concentrations in lakes are determined by calculations in four separate modules (subroutines). Several important steps, however, have been integrated directly into the Lake Package subroutines, which have been programmed to recognize whether or not solute transport is being simulated simultaneously with use of the Lake Package. Thus, allocation of space for variable arrays used in calculating lake solute concentrations are made in the LAK3AL subroutine and required input data are read by the LAK3AL and LAK3RP subroutines. For the benefit of those users who may want to examine or modify

the Fortran source code, the new variables introduced to the code to enable calculation of lake concentrations are defined in table 3, which also shows the dimensions of arrays and their location within the main X-array of MODFLOW.

To obtain a solution to the ground-water solute-transport equation where a lake is losing water to the aquifer, it is also necessary to use the lake package to define $C'_{j,i,k}$, where $C'_{j,i,k}$ is the concentration in a fluid source to cell *i.i.k* (see Konikow and others. 1996, eq. 55). Therefore, equation 19 is solved at the beginning of each time increment used to solve the transport equation, but after a solution to the ground-water flow equation has been obtained. This allows us to define the value of $C'_{i,i,k}$ at grid locations where the seepage flux across a lake/aquifer cell interface is into the aquifer, as required to solve the solute-transport equation for the next time

Table 3. List of new Lake Package variables related to solute concentration

[Dimensions: NLAKES, number of lakes; NSOL, number of solute species; NCOL, NROW, and NLAY, the number of columns, rows, and layers, respectively, in the MODFLOW grid; and LKNODE, the number of interfaces between lake cells and active aquifer cells]

Array name (Dimensions)	Location in X-Array	Definition
CLAKE(NLAKES,NSOL)	LSLAKE	Concentration in lake (initial values specified in input data; updated in code)
CPPT(NLAKES,NSOL)	LSPPT	Solute concentration in precipitation on each lake (input data)
CAUG(NLAKES,NSOL)	LSAUG	Concentration in specified augmentation to a lake (a negative withdrawal) (input data)
CRUNF(NLAKES,NSOL)	LSRNF	Concentration in overland runoff into lake (input data)
CGWL(NSOL)	LSCGWL	Concentration in fluid flux between ground water and lake (intermediate variable used during summation calculations)
CSLAKE(NLAKES,NSOL)	LSSLAK	Solute mass in lake during time increment based on concentration at end of previous time increment
CSWIN(NLAKES,NSOL)	LSSWIN	Total solute mass entering lake in streamflow from tributary streams
CSWOUT(NLAKES,NSOL)	LSSWOT	Total solute mass out of a lake into streams draining lake
SOLPPT(NLAKES,NSOL)	LSSPPT	Solute mass entering lake in precipitation
CWDRAW(NLAKES,NSOL)	LSCDRW	Solute mass entering or leaving a lake in specified withdrawals
CSRUN(NLAKES,NSOL)	LSSRUN	Solute mass entering lake in overland runoff
CGWIN(NLAKES,NSOL)	LSGWIN	Solute mass entering lake from ground-water discharge
CGWOUT(NLAKES,NSOL)	LSGWOT	Solute mass leaving lake in seepage loss to ground water
VOL(NLAKES)	LKACC7	Volume of water in each lake
VOLOLD(NLAKES)	LSOVOL	Volume of water in lake at end of previous time step
LKDONE(NLAKES)	LSDONE	Flag indicating that concentrations have been updated for this lake (if LKDONE>0)
KLK(NLAKES)	LSKLK	Flag indicating that lake has tributary inflow (if KLK>0)
CLKSUM(NSOL)	LSLKSM	Summation term for solute mass in lakes that comprise a multiple lake system
FLOB(LKNODE)	LSFLOB	Flux between lake and aquifer by cell (L ³ /T)
RATECO(LKNODE,NSOL)	LSRTCO	Solute mass flux between aquifer cell and lake cell during previous transport time increment
ALKIN(NSOL)	LSALKI	Cumulative solute mass into aquifer by seepage out of all lakes within transport subgrid during one time increment
ALKOUT(NSOL)	LSALKO	Cumulative solute mass out of aquifer by seepage into all lakes within transport subgrid during one time increment
IGENLK(NCOL,NROW,NLAY)	LSIGLK	Flag indicating whether a lake node is gaining or losing water to a lake; affects particle movement routine in MOC3D

increment, as $C_{j,i,k}' = C_l^{n-1}$. This means that groundwater recharge from a lake during a transport time increment carries with it the solute concentration in the lake at the start of that time increment. Similarly, in solving equation 19 at the start of a transport time increment, it is also assumed that the concentration in water entering the lake from the ground-water system, C_{si} , equals the concentration in the aquifer at that cell at the end of the previous transport time increment.

To solve the ground-water solute-transport equation accurately, it is common for transport time increments to be smaller than the length of the time step used to solve the ground-water flow equation. In such cases,

the fluid fluxes between the lake and the aquifer calculated for the flow time step are applied (at the same rate) to every transport time increment during that flow time step, but the concentrations in the lake and in the aquifer are updated more frequently.

In the mass-balance calculations for the solutetransport model, for a lake/aquifer interface across which the lake is gaining water from the aquifer during a given time increment, the solute mass flux between the aquifer and the lake is assumed to equal the flow rate times the average concentration at the aquifer node between the start and end of the time increment;

that is,
$$m = q(\Delta t)[(C_{j,i,k}^{n-1} + C_{j,i,k}^n)/2].$$

If the solute-transport equation is solved using one of the particle tracking algorithms (F-type MOC or MOCIMP in the transport name file), then special attention must be given to the specification of fluid sources or sinks as either "strong" or "weak." This information is specified in Data Set 13 of the input data file for MOC3D (Kipp and others, 1998, or Konikow and others, 1996). As discussed, a "strong" source (or sink) cell is one in which all flow leaving (or entering) the cell is associated with the specified flux boundary condition, and there is no cell-to-cell flow into a strong source cell (or out of a strong sink cell). These conditions affect the particle movement and the particle regeneration-removal schemes inherent in the MOC3D transport model. Although some trial and error adjustments may be required, in many cases, it would be a reasonable first approximation to assume that all lake cells represent strong fluid sources or sinks. This would require setting IGENPT = 1 at all nodes corresponding to lake cells.

The lake package includes a number of output control parameters. These control the frequency and type of output written to the MODFLOW listing file or to separate output files. These parameters also control the frequency of writing output related to the solute calculations. Output related to solute transport, however, is written to the MOC3D listing file (FTYPE = CLST). Solute output from the lake package is also constrained by the MOC3D output control parameter NPNTCL, which is a flag for frequency of printing concentration data. Also, if the Gage Package is implemented simultaneously with solute transport and the Lake Package, the solute concentration at the location of the "gage" will be recorded (in addition to other parameters) at the end of every transport time increment.

Module CLAK3FM

The purpose of this subroutine is to formulate the solute source/sink terms for the solution to the solute-transport equation. The code checks all lake cells, and wherever the lake/aquifer interaction induces flow into the aquifer, the solute mass flux for that cell of the transport subgrid is stored. The source concentration is assumed to be the concentration in the lake at the end of the previous time flow time step (or at the start of the present time step). The fluid flux is determined from the implicitly calculated heads and the updated lake stages for the end of the present flow time step. The fluid and solute mass fluxes into the aquifer for the next transport time increment are then accumulated in

the SRCFLO and SRCSOL arrays, respectively, for use later in solving the transport equation. Where the lake is gaining water from the aquifer (a fluid sink in terms of aquifer flux), the fluid flux to the lake is added to any other sink terms for that cell.

Module CILK3BD

This subroutine is called after the solute-transport equation has been solved for a transport time increment. The purpose of this subroutine is to calculate solute budget terms for all lakes for the present transport time increment. Because solute has not yet been routed through the stream network, the lake solute budgets cannot be completed for any lake that has inflow from a stream. Therefore, the solute budgets can be completed and the solute concentrations updated for only lakes that are isolated or lakes that are headwater lakes (that is, they have stream outflows, but not stream inflows).

After computations for all individual lakes are finished, the subroutine checks to see if any of the lakes for which new solute concentrations were calculated are part of a set of connected lakes. If they are, then a new uniform average concentration for all lakes in the lake set is calculated on the basis of complete mixing of water and solute in all lakes that compose a lake set.

The updated concentrations in headwater lakes are then passed to the Stream Package to allow the routing of solute through the stream network.

Module CLAK3BD

In a stream network, a lake can serve as the source of inflow to a stream segment or as the receiver of ouflow from a stream segment. As the Stream Package progresses in routing solute downstream, it determines whether the solute concentration in a lake that provides inflow to a stream has been updated. If not, the reason is that the lake also had streamflow entering it. However, by the time such a lake is evaluated by the Stream Package, the computation of stream inflow would have already been completed because the lake receives inflow from streams higher in the network. At this point, subroutine CLAK3BD is called to complete the solute budget terms for the lake that has not yet been updated. The purpose of subroutine CLAK3BD is thus to update the concentration in such a lake for the present transport time increment.

As before in subroutine CILK3BD, this routine also checks to see if the lake is part of a set of connected lakes. If so, then a new uniform average concentration for all lakes in that lake set is calculated on the basis of complete mixing of water and solute in all lakes that compose a lake set.

After the updating of the concentration in this lake or lake set is completed, the routing of solute through the stream network can continue.

Module CLAK3AD

After the solute routing through the stream network has been completed, and the concentrations in all lakes have been updated, subroutine CLAK3AD is called to advance the calculations to the next transport time increment. To accomplish this, the solute budgets for all lakes are computed and updated. The lake solute budgets and concentrations are then available for output, if indicated. If the Gage Package is active, then lake concentrations are written to the appropriate separate output file for each lake where a gaging station is located.

This subroutine also updates the solute source term for lake/aquifer interface cells where the aquifer is gaining water from the lake. The SRCSOL array is updated to account for the new lake concentration. The fluid flow terms for both sources and sinks are not updated until a new flow time step is completed (because that is when ground-water heads are recalculated).

SUMMARY

The Lake Package documented in this report enhances the capabilities of MODFLOW, the U.S. Geological Survey's three-dimensional, finite-difference, modular, ground-water model. This package allows for development of more realistic simulations of aquifers that interact with lakes than could be implemented previously.

The Lake Package computes water fluxes between grid cells designated as part of a lake and adjacent grid cells representing the aquifer. Lake budgets account for atmospheric, surface, water, and subsurface fluxes into and out of each lake; the model computes new lake stages and lake volumes that are consistent with a balanced water budget. The Lake Package has been designed to interface with the U.S. Geological

Survey's Stream Package, so that a complex stream-lake system can be accurately represented.

The surface area of a lake may expand or contract, depending on changes in stage and the specified lake geometry. At one extreme, with declining lake stages, lakes may dry up partially or completely, and may subsequently rewet if conditions change over time. With rising lake stages, adjacent lakes may coalesce to form a larger lake having a uniform water level over the joint area. With falling lake stages, and depending on the bathymetry of the lake bottom, a large lake may divide into separate sublakes, each having a distinct water level.

If MODFLOW is implemented with the MOC3D package activated to simulate solute transport in the aquifer, then the new Lake Package will also compute a solute budget for the lakes. Just as both specified and calculated fluid fluxes provide the basis for the water budget and calculations of stage changes over time, tracking all solute fluxes into and out of a lake allows for the calculation of changes in solute concentration in the lake. Also, where a lake is recharging the aquifer, the solute in the recharge water may create a solute "plume" in the aquifer. At present, the model assumes that the solute is nonreactive.

Four test cases were documented to demonstrate the accuracy of the lake calculations and to illustrate the range of conditions for which the package is applicable. The Lake Package is applicable to a wide range of hydrogeological problems involving lake/aquifer systems.

REFERENCES CITED

Cheng, X., and Anderson, M.P., 1993, Numerical simulation of ground-water interaction with lakes allowing for fluctuating lake levels: Ground Water, v. 31, no. 6, p. 929-933.


Chow, V.T., 1959, Open-channel hydraulics: New York, McGraw-Hill, 680 p.

Council, G.W., 1998, A lake package for MODFLOW: Proceedings of MODFLOW 98 Conference, October 4-8, 1998, Golden, Colorado, v. 2, p. 675-682.

Fenske, J.P., Leake, S.A., and Prudic, D.E., 1996, Documentation of a computer program (RES1) to simulate leakage from reservoirs using the modular finite-difference ground-water flow model (MODFLOW): U.S. Geological Survey Open-File Report 96-364, 51 p.

- Harbaugh, A.W., and McDonald, M.G., 1996a, Programmer's documentation for MODFLOW-96, an update to the U.S. Geological Survey modular finite-difference ground-water flow model: U.S. Geological Survey Open-File Report 96-486, 220 p.
- ——— 1996b, User's documentation for MODFLOW-96, an update to the U.S. Geological Survey modular finitedifference ground-water flow model: U. S. Geological Survey Open-File Report 96-485, 56 p.
- Harbaugh, A.W., Banta, E.R., Hill, M.C., and McDonald,
 M.G., 2000, MODFLOW-2000, the U.S. Geological
 Survey modular ground-water model—User guide to
 modularization concepts and the ground-water
 flow process: U.S. Geological Survey Open-File
 Report 00-92, 121 p.
- Hunt, R.J., and Krohelski, J.T., 1996, The application of an analytic element model to investigate groundwater-lake interactions at Pretty Lake, Wisconsin: Journal of Lake and Reservoir Management, v. 12, no. 4, p. 487-495.
- Kipp, K.L., Jr., Konikow, L.F., and Hornberger, G.Z., 1998,
 An implicit dispersive transport algorithm for the U.S.
 Geological Survey MOC3D solute-transport model:
 U.S. Geological Survey Water-Resources Investigations
 Report 98-4234, 54 p.
- Konikow, L.F., Goode, D.J., and Hornberger, G.Z., 1996,
 A three-dimensional method-of-characteristics solute-transport model (MOC3D): U.S. Geological Survey
 Water-Resources Investigations Report 96-4267, 87 p.
- Leake, S.A. and Lilly, M.R., 1997, Documentation of a computer program (FHB1) for assignment of transient specified-flow and specified-head boundaries in applications of the modular finite-difference ground-water flow model (MODFLOW): U.S. Geological Survey Open-File Report 97-571, 50 p.
- Leake, S.A., and Prudic, D.E., 1991, Documentation of a computer program to simulate aquifer-system compaction using the modular finite-difference ground-water flow model: Techniques of Water Resources Investigations of the U.S. Geological Survey, Book 6, Chap. A2, 68 p.
- LeBlanc, D.R., 1984, Sewage plume in a sand and gravel aquifer, Cape Cod, Massachusetts: U.S. Geological Survey Water-Supply Paper 2218, 28 p.

- Lee, T.M., 1996, Hydrogeologic controls on the groundwater interactions with an acidic lake in karst terrain, Lake Barco, Florida: Water Resources Research, v. 32, no. 4, p. 831-844.
- McDonald, M.G., and Harbaugh, A.W., 1988, A modular, three-dimensional, finite-difference ground-water flow model: U.S. Geological Survey Techniques of Water-Resources Investigations, Book 6, Chap. A1, 586 p.
- Merritt, M.L., 1997, Simulation of the water-table altitude in the Biscayne aquifer, southern Dade County, Florida, water years 1945-89: U.S. Geological Survey Water-Supply Paper 2458, 148 p., 9 pl.
- Merritt, M.L., 2000, Simulation of the interaction of karstic Lakes Magnolia and Brooklyn with the Upper Floridan aquifer, southwestern Clay County, Florida: U.S. Geological Survey Water-Resources Investigations Report 00-4204.
- Nair, S.K., and Wilsnack, M.M., 1998, A comparison of two approaches to simulating lake-ground water interactions with MODFLOW: Proceedings of MODFLOW 98 Conference, October 4-8, 1998, Golden, Colorado: v. 2, p. 871-878.
- Press, W.H., Flannery, B.P., Teukolsky, S.A., and Vetterling, W.T., 1989, Numerical recipes, the art of scientific computing (FORTRAN version): Cambridge University Press, Cambridge, U. K., 702 p.
- Prudic, D.E., 1989, Documentation of a computer program to simulate stream-aquifer relations using the modular finite-difference ground-water flow model: U.S. Geological Survey Open-File Report 88-729, 113 p.
- Sacks, L.A., Herman, J.S., Konikow, L.F., and Vela, A.L., 1992, Seasonal dynamics of groundwater-lake interactions at Donana National Park, Spain: Journal of Hydrology, v. 136, no. 2, p. 123-154.
- Swain, E.D., Howie, Barbara, and Dixon, Joann, 1996, Description and field analysis of a coupled groundwater/surface-water flow model (MODFLOW/ BRANCH) with modifications for structures and wetlands in southern Dade County, Florida: U.S. Geological Survey Water-Resources Investigations Report 96-4118, 67 p.
- Winter, T.C., 1981, Uncertainties in estimating the water balance of lakes: Water Resources Bulletin, v. 17, no. 1, p. 82-115.



APPENDIX 1: DATA INPUT INSTRUCTIONS FOR LAKE PACKAGE

MODFLOW Name File

The simulation of the interaction of lakes with the aquifer is activated by including a record in the MOD-FLOW name file using the file type (Ftype) "LAK" to indicate that such calculations are to be made in the model and to specify the related input data file. The user can optionally specify that lake stages are to be written using the Gage Package by including a record in the MODFLOW name file using the file type (Ftype) "GAGE" that specifies the selected input data file identifying the lakes.

Lake Package Input Data

Input for the Lake Package is read from the unit specified in the MODFLOW name file. The input consists of nine separate data sets, each consisting of one or more records, as described in detail below. These data are used to specify information about the physical geometry of the lakes, hydraulic properties of the lakebeds, and the degree of hydraulic stress originating from atmospheric and anthropogenic sources, as well as specifying certain output control parameters. Spatial and temporal units of input data specifications should be consistent with other data input for the MODFLOW run.

In the following section, parameters are indicated as being optional by their enclosure in brackets. All input variables are read using free formats, unless specifically indicated otherwise. In free format, variables are separated by one or more spaces, or by a comma and, optionally, one or more spaces. It is important to note that, in free format, blank spaces are not read as zeroes and a blank field cannot be used to set a parameter value to zero.

For Each Simulation:

These data are read by module LAK3AL.

Record 1. Data: NLAKES ILKCB

NLAKES Number of separate lakes.

ILKCB Whether or not to write cell-by-cell flows (yes if ILKCB> 0, no otherwise). If ILKCB< 0 and

ICBCFL is not equal to 0, the cell-by-cell flows will be printed in the standard output file.

Notes:

- 1. Sublakes of multiple-lake systems are considered separate lakes for input purposes. The variable NLAKES is used, with certain internal assumptions and approximations, to dimension arrays for the simulation.
- 2. If data are being read using the fixed format mode, then each field should be entered using I10 format.
- 3. ICBCFL is specified in the input to the Output Control Package of MODFLOW.

Record 2. Data: THETA {NSSITR SSCNCR}

THETA Explicit (THETA = 0.0), semi-implicit (0.0 < THETA < 1.0), or implicit (THETA = 1.0) solution for lake stages.

52 Documentation of a Computer Program to Simulate Lake-Aquifer Interaction Using the MODFLOW Ground-Water Flow Model and the MOC3D Solute-Transport Model

NSSITR Maximum number of iterations for Newton's method solution for equilibrium lake stages in each

MODFLOW iteration for steady-state aquifer head solution. Only read if ISS (option flag input to

BCF Package of MODFLOW indicating steady-state solution) is not zero.

SSCNCR Convergence criterion for equilibrium lake stage solution by Newton's method. Only read if ISS

is not zero.

Notes:

1. NSSITR and SSCNCR are not needed for a transient solution (ISS = 0) and should be omitted when the solution is transient.

- 2. If data are being read using the fixed format mode, then the data should be entered using format (F10.4,I10,F10.4).
- 3. THETA should be set equal to zero if a steady-state solution is to be performed.

For the First Stress Period Only:

These data are read by module LAK3RP.

Record 3. Data: STAGES {SSMN SSMX} {CLAKE(1).........CLAKE(NSOL)}

STAGES The initial stage of each lake at the beginning of the run.

SSMN Minimum stage allowed for each lake in steady-state solution.

SSMX Maximum stage allowed for each lake in steady-state solution.

CLAKE The initial concentrations in each lake at the beginning of the model run. Values are entered for

NSOL constituents. The value of NSOL is passed from MOC3D. CLAKE values are ignored if

entered in MODFLOW runs.

Notes:

- 1. This data set should consist of one line for each lake, where line 1 includes data for lake 1, and line n includes data for lake n. There must be exactly NLAKES lines of data.
- 2. SSMN and SSMX are not needed for a transient run and must be omitted when the solution is transient.
- 3. CLAKE is an optional parameter, and is only read if solute transport is being simulated. In that case, if more than one solute is being simulated, then there should be a string of NSOL values of CLAKE (where NSOL is the number of solutes) on one line. The default value of NSOL is NSOL = 1.
- 4. If data are being read using the fixed format mode, then each field should be entered using F10.4 format.

For Each Stress Period:

These data are read by module LAK3RP.

Record 4. Data: ITMP ITMP1 LWRT

ITMP > 0, read lake definition data (records 5-7, and, optionally, records 8 and 9);

= 0, no lake calculations this stress period;

< 0, use lake definition data from last stress period.

ITMP1 > 0 or = 0, read new recharge, evaporation, runoff, and withdrawal data for each lake, and associated concentrations if needed for MOC3D runs;

< 0, use recharge, evaporation, runoff, and withdrawal data, and concentrations, if needed, from last stress period.

LWRT > 0, suppresses printout from the lake package.

Notes:

- 1. ICBCFL < 0 or = 0 also suppresses printout from the lake package. ICBCFL is specified in the input to the Output Control Package of MODFLOW.
- 2. If data are being read using the fixed format mode, then each field should be entered using I10 format.
- 3. Lake definition data are restricted to cells for which IBOUND and WETDRY values have been set to zero.

If ITMP > 0:

Record 5. Data: LKARR(NCOL,NROW)

A NCOL by NROW array is read for each layer in the grid by MODFLOW module U2DINT.

LKARR A value is read in for every grid cell. If LKARR(I,J,K) = 0, the grid cell is not a lake volume cell. If LKARR(I,J,K) > 0, its value is the identification number of the lake occupying the grid cell. LKARR(I,J,K) must not exceed the value NLAKES. If it does, or if LKARR(I,J,K) < 0, LKARR(I,J,K) is set to zero.

Notes:

1. Lake cells cannot be overlain by non-lake cells in a higher layer.

Record 6. Data: BDLKNC(NCOL,NROW)

A NCOL by NROW array is read for each layer in the grid by MODFLOW module U2DREL.

BDLKNC A value is read in for every grid cell. The value is the lakebed leakance that will be assigned to lake/aquifer interfaces that occur in the corresponding grid cell.

54 Documentation of a Computer Program to Simulate Lake-Aquifer Interaction Using the MODFLOW Ground-Water Flow Model and the MOC3D Solute-Transport Model

Notes:

- 1. If the wet-dry option flag (IWTFLG) is not active (cells cannot rewet if they become dry), then the BDLKNC values are assumed to represent the combined leakances of the lakebed material and the aquifer material between the lake and the centers of the underlying grid cells, i. e., the vertical conductance values (CV) will not be used in the computation of conductances across lake/aquifer boundary faces in the vertical direction.
- 2. IBOUND in the input to the Basic Package of MODFLOW and, if the IWTFLG option is active, WETDRY in the input to the BCF or other flow package of MODFLOW, should be set to zero for every cell for which LKARR is not equal to zero.

If ITMP > 0:

Record 7. Data: NSLMS

NSLMS The number of sublake systems if coalescing/dividing lakes are to be simulated (only in transient

runs). Enter 0 if no sublake systems are to be simulated.

Notes:

1. If data are being read using the fixed format mode, then NSLMS should be entered using format I5.

If ITMP > 0 and NSLMS > 0:

Record 8a. Data: IC ISUB(1) ISUB(2) ISUB(IC)

Record 8b. Data: SILLVT(2) SILLVT(IC)

IC The number of sublakes, including the center lake, in the sublake system being described in this

record.

ISUB The identification numbers of the sublakes in the sublake system being described in this record.

The center lake number is listed first.

SILLVT Sill elevation that determines whether the center lake is connected with a given sublake. One value

is entered in this record for each sublake in the order the sublakes are listed in the previous record.

Notes:

- 1. A pair of records (records 8a and 8b) is read for each multiple-lake system, i.e., NSLMS pairs of records. However, IC = 0 will terminate the input.
- 2. If data are being read using the fixed format mode, then each field of Record 8a should be entered using I5 format and each field of Record 8b should be entered using F10.4 format.

If ITMP1 > 0 or = 0.

Record 9a. Data: PRCPLK EVAPLK RNF WTHDRW

PRCPLK The rate of precipitation per unit area at the surface of a lake (L/T).

EVAPLK The rate of evaporation per unit area from the surface of a lake (L/T).

RNF

Overland runoff from an adjacent watershed entering the lake. If RNF > 0, it is specified directly as a volumetric rate, or flux (L^3/T). If RNF < 0, its absolute value is used as a dimensionless multiplier applied to the product of the lake precipitation rate per unit area (PRCPLK) and the surface area of the lake at its full stage (occupying all layer 1 lake cells).

WTHDRW

The volumetric rate, or flux (L^3/T) , of water removal from a lake by means other than rainfall, evaporation, surface outflow, or ground-water seepage. A negative value indicates augmentation. Normally, this would be used to specify the rate of artificial withdrawal from a lake for human water use, or if negative, artificial augmentation of a lake volume for esthetic or recreational purposes.

Notes:

1. When RNF is entered as a dimensionless multiplier (RNF < 0), it is considered to be the product of two proportionality factors. The first is the ratio of the area of the basin contributing runoff to the surface area of the lake when it is at full stage. The second is the fraction of the current rainfall rate that becomes runoff to the lake. This procedure provides a means for the automated computation of runoff rate from a watershed to a lake as a function of varying rainfall rate. For example, if the basin area is 10 times greater than the surface area of the lake, and 20 percent of the precipitation on the basin becomes overland runoff directly into the lake, then set RNF = -2.0.

If solute transport is also being simulated (Ftype "CONC" exists), then for each solute the following data are read:

Record 9b. Data: CPPT(NSOL) CRNF(NSOL) {CAUG(NSOL)}

CPPT The concentration of solute in precipitation onto the lake surface.

CRNF The concentration of solute in overland runoff directly into the lake.

CAUG The concentration of solute in water used to augment the lake volume.

Notes:

- 1. At least one of the above records will be read for each lake; i.e., NLAKES records, or sets of records, will be read. If MODFLOW is being run, only the first record is read. If MOC3D is being run, a set of two or more records will be read for each lake (see note 2).
- 2. If record 9b is included because solute transport is being simulated, then 9b should consist of one record (line) for each solute; each record must contain two or three values; and there must be as many records as the number of solutes being simulated (NSOL). The order of records must be that all necessary lines for 9b are listed for a given lake before line 9a for the next lake. For example, if the Lake Package is representing three lakes and the solute transport package is representing two solutes, then the order of data for Record 9 would be 9a, 9b, 9b, 9a, 9b, 9b, 9a, 9b, and 9b.
- 3. CAUG is an optional parameter, and is only read if the value of WTHDRW in 9a is negative (no value should be specified for CAUG if WTHDRW in 9a is positive, indicating withdrawal of water from the lake).
- 4. It is implicitly assumed that no solute is present in water evaporated from the lake surface.
- 5. If data are being read using the fixed format mode, then each field should be entered using F10.4 format.
- 56 Documentation of a Computer Program to Simulate Lake-Aquifer Interaction Using the MODFLOW Ground-Water Flow Model and the MOC3D Solute-Transport Model

Gaging (Monitoring) Station File (GAGE)

Lakes can be designated as having gaging stations located on them. For each such designated lake, the time and stage of that lake (and if solute transport is being simulated, the concentration of each solute) after each time step (and each transport time increment) will be written to a separate output file to facilitate graphical postprocessing of the calculated data. The input file for specifying gaging station locations is read if the file type (Ftype) "GAGE" is included in the MODFLOW name file.

For each simulation, if GAGE Package is used:

Record 1: Data: NUMGAGE

NUMGAGE Number of gaging stations

For each gaging station:

Record 2: Data: LAKE UNIT

LAKE Negative value of the lake number of the lake where the gage is located.

UNIT Unit number for output file.

Notes:

1. The user should specify a unique unit number for each gaging station and match those unit numbers to DATA file types and file names in the MODFLOW name file (Harbaugh and McDonald, 1996b).

- 2. The Gage Package can also be used in conjunction with the Stream Package to specify the location of a gaging station on a stream. Therefore, to guarantee that the code can distinguish between input for lakes and that for stream locations, lake numbers are specified as their negative value.
- 3. Data Set 2 must include exactly NUMGAGE lines (or records) of data. If NUMGAGE > 1, it is permissible to interleaf in Data Set 2 records for stream gaging stations (according to the format specified in the documentation for the Stream Package) with records for gages on lakes (according to the format described above). Data lines (records) within Data Set 2 can be listed in any arbitrary order.

58

APPENDIX 2

INPUT DATA SETS AND PRINTED RESULTS FOR TEST SIMULATION 1

This simulation demonstrates the capability of MODFLOW with the lake package to portray convergence to an equilibrium state in which the water budget of a lake is in balance with that of an aquifer having a regional hydraulic gradient. The first set of input data sets shown below are for a transient run to equilibrium. Additional input data sets for the Lake Package and partial output data sets are shown for a steady-state simulation and for the case where an equilibrium simulation is preceded by complete drying of the lake.

Listing of Input Data Sets for Test Simulation 1 - Transient Case

The input data set names and the unit numbers that they are associated with are identified in the namefile, the name of which is entered from the console at execution time. The following namefile data set was used for Test Simulation 1. The three entries on each line are an alpha character identification of the MODFLOW package, the logical unit number for the corresponding input data set, and the input data set name, and are separated by spaces.

LIST 6 unit6dn.96 5 unit5dn BAS 10 unit10dn BCF 11 unit11dn EVT 12 unit12b RCH SIP 13 unit13a FHB 21 unit21dn 16 unit16dn LAK OC 17 unit17d1 GAGE 33 unit33dn DATA 37 daunit37

- Designates main output file for MODFLOW
- ← Basic input data for MODFLOW
- ← Input for Block-Centered Flow Package
- Input for Evapotranspiration Package
- ← Input for Recharge Package
- ← Input parameters for strongly-implicit procedure
- ← Input data for Flow and Head Boundary Package
- ← Input data for Lake Package
- Output control data specifications
- Specifications for output gage locations
- ← Output unit for GAGE data



- 1 Ftype (that is, the type of file)
- 2 Unit number (arbitrarily selected)
- 3 File name (name chosen to reflect contents of file)

Listing of Input Data for Basic Package

Input for the Basic Package (BAS) follows the column headings below. The input consists of 102 records (lines). Input for the package is read from the FORTRAN unit number specified in the MAIN program.

Column Numbers

ows	C	onv	erc	genc	e t	.o e	equi	lik	oriu	ım :	in t	rar	sie	ent	mod	de.	; begin BAS Input
		LAY			NRC		_		COL			IPEF			IUMI		; second comment line
		5			1	L7			17			1				4	
																	; options line (blank)
		0				0											; IAPART, ISTRT
		5					2413									3	; IBOUND, 1st layer
1 -	1	-1	-1	-1	-1		-1	-1	-1	-1	-1	-1	-1		-1	-1	
	1	1	1	1	1	1	1	1	1	1	1	1	1	1		-1	
	1	1	1	1	1	1	1	1	1	1	1	1	1	1		-1	
	1	1	1	1	1	1	1	1	1	1	1	1	1	1		-1	
	1	1	1	1	1	1	1	1	1	1	1	1	1	1		-1	
	1	1	1	1	1	1	1	1	1	1	1	1	1	1		-1	
	1	1	1	1	1	0	0	0	0	0	1	1	1	1		-1	
	1	1	1	1	1	0	0	0	0	0	1	1	1	1		-1	
	1	1	1	1	1	0	0	0	0	0	1	1	1	1		-1	
	1	1	1	1	1	0	0	0	0	0	1	1	1	1		-1	
	1	1	1	1	1	0	0	0	0	0	1	1	1	1		-1	
	1	1	1	1	1	1	1	1	1	1	1	1	1	1		-1	
	1 1	1	1	1 1	1 1	1		-1 -1									
	1	1	1	1	1	1	1	1	1	1	1	1	1	1		-1	
	1	1	1	1	1	1	1	1	1	1	1	1	1	1		-1	
			_				-1	_						_			
_	_	5	_	_	_		2413			_	_	_	_	_	_	3	; IBOUND, 2nd layer
1 -	1	_	-1	-1	-1		-1		-1	-1	-1	-1	-1	-1	-1		, 12 0 01 12, 2110 141 01
	1	1	1	1	1	1	1	1	1	1	1	1	1	1		-1	
	1	1	1	1	1	1	1	1	1	1	1	1	1	1		-1	
	1	1	1	1	1	1	1	1	1	1	1	1	1	1		-1	
	1	1	1	1	1	1	1	1	1	1	1	1	1	1		-1	
1	1	1	1	1	1	1	1	1	1	1	1	1	1	1		-1	
1	1	1	1	1	1	1	1	1	1	1	1	1	1	1		-1	
1	1	1	1	1	1	1	0	0	0	1	1	1	1	1	1	-1	
1	1	1	1	1	1	1	0	0	0	1	1	1	1	1		-1	
1	1	1	1	1	1	1	0	0	0	1	1	1	1	1	1	-1	

1 1

1 1

1 1 1 1

1 1 1 1 1

1 1

1 1

-1 1 1 1 1 1 1

1 1

1 1 1 1 1 1 1 1 1 1 1 1

1 1 1 1

1 1 1 1 1 1 1 1

1 1 1 1 1 1 1 1 1

-1 1

-1 1

; IBOUND, 3rd layer

```
-1
     1
         1
                        1
                             1
                                    1
                                            1
                                                1
                                                    1
                                                        1
     1
-1
                    1
                        1
                            1
                                1
                                    1
                                        1
                                                            1
-1
                                                              -1
     1
         1
             1
                 1
                    1
                        1
                             1
                                1
                                    1
                                        1
                                            1
                                                1
                                                    1
                                                        1
                                                            1
                                    1
-1
     1
         1
             1
                 1
                    1
                        1
                            1
                                1
                                        1
                                            1
                                                1
                                                    1
                                                        1
                                                            1 -1
-1
     1
         1
             1
                 1
                    1
                        1
                            1
                                1
                                    1
                                        1
                                            1
                                                1
                                                    1
                                                        1
                                                            1 -1
-1
     1
         1
                 1
                    1
                        1
                             1
                                1
                                    1
                                        1
                                            1
                                                1
                                                    1
                                                        1
                                                            1
                                                               -1
                                    1
                                            1
                                                1
-1
    1
         1
             1
                 1
                    1
                        1
                             1
                                1
                                        1
                                                    1
                                                        1
                                                            1 -1
   -1 -1 -1
               -1 -1 -1 -1 -1 -1 -1 -1 -1 -1 -1 -1
-1
          5
                                                                                ; IBOUND, 4th layer
                       1(24I3)
                                                               3
       -1
           -1
               -1
                   -1
                       -1
                                   -1
                                               -1 -1 -1
                                    1
-1
    1
         1
             1
                 1
                    1
                        1
                             1
                                1
                                        1
                                            1
                                                1
                                                    1
                                                        1
                                                            1
                                                              -1
-1
     1
                 1
                    1
                        1
                             1
                                1
                                    1
                                        1
                                            1
                                                1
                                                    1
                                                        1
                                                            1
                                                              -1
-1
                    1
                        1
                             1
                                    1
                                                            1
         1
                 1
-1
         1
                 1
                    1
                        1
                             1
                                 1
                                    1
                                        1
                                            1
                                                1
                                                    1
                                                        1
                                                            1
                                                               -1
-1
     1
         1
             1
                 1
                    1
                        1
                            1
                                1
                                    1
                                        1
                                            1
                                                1
                                                    1
                                                        1
                                                            1 -1
                                                            1 -1
-1
     1
         1
             1
                 1
                    1
                        1
                            1
                                1
                                    1
                                        1
                                            1
                                                1
                                                    1
                                                        1
                                    1
                                        1
                                            1
                                                1
-1
     1
         1
             1
                 1
                    1
                        1
                             1
                                1
-1
     1
             1
                 1
                    1
                        1
                             1
                                1
                                    1
                                        1
                                                1
-1
                                    1
                                            1
                                                1
                                                            1 -1
     1
         1
             1
                 1
                    1
                        1
                            1
                                1
                                        1
                                                    1
                                                        1
-1
    1
         1
                1
                    1
                                1
                                    1
                                        1
                                            1
                                                1
                                                    1
                                                        1
                                                            1 -1
            1
                        1
                            1
-1
     1
         1
             1
                 1
                    1
                        1
                             1
                                1
                                    1
                                        1
                                            1
                                                1
                                    1
                                        1
                                            1
                                                1
-1
     1
         1
                 1
                    1
                        1
                             1
                                1
                                                    1
                                                        1
                                                            1
                                                               -1
-1
     1
         1
             1
                 1
                    1
                        1
                            1
                                1
                                    1
                                        1
                                            1
                                                1
                                                    1
                                                        1
                                                            1
                                                              -1
-1
     1
         1
             1
                 1
                    1
                        1
                            1
                                1
                                    1
                                        1
                                            1
                                                1
                                                    1
                                                        1
                                                            1 -1
    1
         1
            1
                1
                    1
                        1
                            1
                                1
                                    1
                                        1
                                            1
                                                1
                                                    1
                                                        1
                                                            1
-1
   -1
       -1
                   -1
                       -1
                           -1
                               -1
                                   -1
                                                           -1
           -1
               -1
                                       -1
                                           -1
                                               -1
                                                   -1
                                                       - 1
          5
                       1(24I3)
                                                               3
                                                                                ; IBOUND, 5th layer
   -1
       -1
                       -1
                           -1
                                                              -1
-1
           -1
               -1
                   -1
                               -1
                                   -1
                                       -1
                                           -1
                                               -1
                                                   -1
                                                      -1 -1
-1
     1
         1
             1
                 1
                    1
                        1
                             1
                                 1
                                    1
                                        1
                                            1
                                                1
                                                    1
                                                        1
                                                            1
                                                               -1
-1
                                    1
                                                1
     1
         1
             1
                 1
                    1
                        1
                             1
                                1
                                        1
                                            1
                                                    1
                                                        1
                                                            1
                                                              -1
                                                1
-1
     1
         1
             1
                 1
                    1
                        1
                             1
                                1
                                    1
                                        1
                                            1
                                                              -1
                 1
                                1
                                    1
                                        1
                                            1
                                                1
                                                    1
                                                        1
                                                            1 -1
-1
     1
         1
             1
                    1
                        1
                             1
-1
                                    1
                                        1
                                            1
                                                1
                                                        1
     1
         1
             1
                 1
                    1
                        1
                            1
                                1
                                                    1
                                                            1 -1
-1
     1
         1
             1
                 1
                    1
                        1
                            1
                                1
                                    1
                                        1
                                            1
                                                1
                                                    1
                                                        1
                                                            1 -1
-1
                    1
                        1
                                1
                                    1
                                        1
                                            1
                                                1
                                                    1
                                                        1
                                                            1 -1
                                    1
                                        1
                                            1
                                                1
                                                        1
-1
     1
         1
                 1
                    1
                        1
                             1
                                 1
                                                    1
                                                            1
                                                               -1
-1
     1
         1
             1
                 1
                    1
                        1
                            1
                                1
                                    1
                                        1
                                            1
                                                1
                                                    1
                                                        1
                                                            1 -1
     1
                                    1
                                        1
                                            1
                                                1
                                                        1
-1
         1
             1
                 1
                    1
                        1
                             1
                                1
                                                            1 -1
-1
     1
         1
             1
                 1
                    1
                        1
                             1
                                1
                                    1
                                        1
                                            1
                                                1
                                                    1
                                                        1
                                                            1
-1
     1
         1
             1
                 1
                    1
                        1
                             1
                                1
                                    1
                                        1
                                            1
                                                1
                                                    1
                                                        1
                                                            1 -1
                                            1
-1
     1
         1
                    1
                        1
                            1
                                1
                                    1
                                        1
                                                1
                                                    1
                                                        1
                                                            1 -1
                 1
-1 -1 -1
           -1
               -1 -1 -1 -1 -1 -1 -1 -1 -1 -1 -1 -1 -1
     -999.
                                                                               ; HNOFLO
          0
                   115.
                                                                               ; Initial head, layer 1
          0
                   115.
                                                                               ; Initial head, layer 2
          0
                   115.
                                                                               ; Initial head, layer 3
          0
                                                                               ; Initial head, layer 4
                   115.
                                                                               ; Initial head, layer 5
          0
                   115.
                                                                               ; PERLEN, NSTP, TSMULT
     5000.
                    100
                                1.02
```

Listing of Input Data for Block-Centered Flow Package

Input for the Block-Centered Flow Package (BCF) follows the column headings below. The input consists of 128 records (lines). Input for the package is read from FORTRAN unit number 10, as specified in the namefile.

3	3	0 3 3				0		0	.0			1			1.	. 0	1	0	; BCF inpu
3		0 10 50.		1	1. 1.	0 (7	F10	.0) 100	0.		10	00.			000		1000.	500.	; TRPY ; DELR
		00. 00. 10		1	500 000.		F10	50 25			5	00.		1	000	0	1000.	1000.	; DELC
	5	50. 00.			.000 500 000			100 50 25	0.			00.			000).	1000. 1000.	500. 1000.	, DELC
		0 0 0 0			0.2 30 107 3	0	4F3									8	; hydra ; botto ; vertic	m elevation	tivity, layer
0 0 0 0 0 0 0 0 0 0 0 0 0 0 0 0 0 0 0	0 1 1 1 1 1 1 1 1 1 1 1 1 1 1 1 1 1 1 1	0 1 1 1 1 1 1 1 1 1 1 1 1 1 1 1 1 1 1 1	0 1 1 1 1 1 1 1 1 1 1 1 1 1 1 1 1 1 1 1	0 1 1 1 1 1 1 1 1 1 1 1 1 1 1 1 1 1 1 1	0 1 1 1 1 1 1 1 1 1 1 1 1 1 1 1 1 1 1 1	0 1 1 1 1 1 0 0 0 0 0 0 1 1 1 1 1 1 1	0 1 1 1 1 1 0 0 0 0 0 1 1 1 1 1 1 1 1 1	0 1 1 1 1 1 0 0 0 0 0 1 1 1 1 0 0	0 1 1 1 1 1 0 0 0 0 0 0 1 1 1 1 1 1	0 1 1 1 1 1 0 0 0 0 0 0 1 1 1 1 1 1 1 0	0 1 1 1 1 1 1 1 1 1 1 1 1 1 1 1 1 1 1 1	0 1 1 1 1 1 1 1 1 1 1 1 1 1 1 1 1 1 1 1	0 1 1 1 1 1 1 1 1 1 1 1 1 1 1 1 1 1 1 1	0 1 1 1 1 1 1 1 1 1 1 1 1 1 1 1 1 1 1 1	0 1 1 1 1 1 1 1 1 1 1 1 1 1 1 1 1 1 1 1				
		0 0 0 0 0 0		0.	0. 107	2	4F3	. 0)								8	; hydraulic ; bottom ele ; vertical le ; secondary	conductivit evation, lay- akance, lay- storage coo ion, layer 2	er 2
0 0 0 0 0 0 0 0 0 0 0 0 0 0 0 0 0 0 0	0 1 1 1 1 1 1 1 1 1 1 1 1 1 1 1 1 1 1	0 1 1 1 1 1 1 1 1 1 1 1 1 1 1 1 1 0 0	0 1 1 1 1 1 1 1 1 1 1 1 1 1 1 1 1 1	0 1 1 1 1 1 1 1 1 1 1 1 1 1 1 1 1 1 1 1		0 1 1 1 1 1 1 1 1 1 1 1 1 1 1 1 1 1 1 1	0 1 1 1 1 1 1 0 0 0 1 1 1 1 1 1 1 1 1	0 1 1 1 1 1 1 0 0 0 1 1 1 1 1 1 0 0	0 1 1 1 1 1 1 0 0 0 1 1 1 1 1 1 1 1 1 1	0 1 1 1 1 1 1 1 1 1 1 1 1 1 1 1 1 1 1 1	0 1 1 1 1 1 1 1 1 1 1 1 1 1 1 1 1 1 1 1	0 1 1 1 1 1 1 1 1 1 1 1 1 1 1 1 1 1 1 1	0 1 1 1 1 1 1 1 1 1 1 1 1 1 1 1 1 1 1 1	0 1 1 1 1 1 1 1 1 1 1 1 1 1 1 1 1 1 1 1	0 1 1 1 1 1 1 1 1 1 1 1 1 1 1 1 1 1 1 1				icient, layer

```
0
                      0.2
                                                                               ; secondary storage coefficient, layer 3
                                                                               ; top elevation, layer 3
          0
                      97.
        10
                     -0.2(24F3.0)
                                                                      8
                                                                               ; wet-dry, layer 3
                                                                       0
0
    0
        0
             O
                 Ω
                      0
                          0
                               0
                                   0
                                        0
                                            0
                                                 0
                                                     0
                                                          0
                                                              0
                                                                   0
0
                                   1
    1
        1
             1
                 1
                      1
                          1
                               1
                                        1
                                            1
                                                 1
                                                     1
                                                          1
                                                              1
                                                                   1
                                                                       0
0
    1
        1
             1
                 1
                      1
                           1
                               1
                                   1
                                        1
                                            1
                                                 1
                                                     1
                                                          1
                                                              1
                                                                   1
                                                                       0
                                                                   1
0
    1
                 1
                      1
                                   1
                                        1
                                            1
                                                 1
                                                     1
                                                          1
                                                              1
                                                                       0
        1
             1
                           1
                               1
0
    1
        1
             1
                 1
                      1
                           1
                               1
                                   1
                                        1
                                            1
                                                 1
                                                     1
                                                          1
                                                              1
                                                                   1
                                                                       0
0
    1
             1
                      1
                           1
                               1
                                   1
                                        1
                                            1
                                                 1
                                                     1
                                                          1
                                                              1
                                                                   1
                                                                       0
                                            1
Ω
    1
        1
             1
                 1
                      1
                           1
                               1
                                   1
                                        1
                                                 1
                                                     1
                                                          1
                                                              1
                                                                   1
                                                                       0
0
    1
        1
             1
                 1
                      1
                           1
                               1
                                   1
                                        1
                                            1
                                                 1
                                                     1
                                                          1
                                                              1
                                                                   1
                                                                       0
0
    1
        1
             1
                 1
                      1
                           1
                               1
                                   1
                                        1
                                            1
                                                 1
                                                     1
                                                          1
                                                              1
                                                                   1
                                                                       0
                               1
                                   1
                                        1
                                            1
                                                 1
                                                     1
                                                          1
                                                              1
                                                                   1
0
    1
        1
             1
                 1
                      1
                           1
                                                                       0
0
                      1
                           1
                               1
                                   1
                                        1
                                            1
                                                 1
                                                     1
                                                          1
                                                              1
                                                                   1
                                                                       0
    1
        1
             1
                 1
             1
                      1
                           1
                               1
                                   1
                                        1
                                            1
                                                 1
                                                     1
                                                                   1
        1
                 1
                                            1
0
    1
        1
             1
                 1
                      1
                           1
                               1
                                   1
                                        1
                                                 1
                                                     1
                                                         1
                                                              1
                                                                   1
                                                                       0
                                   1
                                            1
0
    1
        1
             1
                 1
                      1
                          1
                               1
                                        1
                                                 1
                                                     1
                                                         1
                                                              1
                                                                   1
                                                                       0
0
        1
             1
                 1
                      1
                          1
                               1
                                   1
                                        1
                                            1
                                                 1
                                                     1
                                                          1
                                                              1
                                                                   1
                                                                       0
0
    1
             1
                      1
                          1
                                   1
                                        1
                                            1
                                                 1
                                                     1
                                                         1
                                                              1
                                                                   1
                                                                       0
        1
                 1
                               1
    0
        0
             0
                 0
                      0
                          0
                               0
                                   0
                                        0
                                            0
                                                 0
                                                     0
                                                          0
                                                              0
                                                                   0
                                                                       0
          0
                  0.0003
                                                                               ; primary storage coefficient, layer 4
                                                                               ; hydraulic conductivity, layer 4
          0
                      30.
          0
                      77.
                                                                               ; bottom elevation, layer 4
          0
                                                                               ; vertical leakance, layers 4 and 5
                       3.
          0
                      0.2
                                                                               ; secondary storage coefficient, layer 4
          0
                      87.
                                                                               ; top elevation, layer 4
                     -0.2(24F3.0)
                                                                      8
                                                                               ; wet-dry, layer 4
        10
                                                                       0
0
    0
        0
             0
                 0
                      0
                           0
                               0
                                   0
                                        0
                                            0
                                                 0
                                                      0
                                                          0
                                                              0
                                                                   0
0
                                        1
                                                     1
                                                              1
                                                                       0
    1
        1
             1
                 1
                      1
                           1
                               1
                                   1
                                            1
                                                 1
                                                          1
                                                                   1
0
    1
        1
             1
                 1
                      1
                           1
                               1
                                   1
                                        1
                                            1
                                                 1
                                                     1
                                                          1
                                                              1
                                                                   1
                                                                       0
                                                                   1
0
    1
        1
             1
                 1
                      1
                           1
                               1
                                   1
                                        1
                                            1
                                                 1
                                                     1
                                                          1
                                                              1
                                                                       0
                                   1
                                            1
                                                                   1
0
    1
        1
             1
                 1
                      1
                           1
                               1
                                        1
                                                 1
                                                     1
                                                          1
                                                              1
                                                                       0
0
    1
        1
             1
                 1
                      1
                           1
                               1
                                   1
                                        1
                                            1
                                                 1
                                                     1
                                                          1
                                                              1
                                                                   1
                                                                       0
0
    1
                           1
                               1
                                   1
                                        1
                                            1
                                                 1
                                                     1
                                                          1
                                                                   1
                                                                       0
0
             1
                               1
                                   1
                                        1
                                            1
                                                 1
                                                     1
                                                          1
                                                              1
                                                                   1
                                                                       0
    1
        1
                 1
                      1
                           1
0
    1
        1
             1
                 1
                      1
                           1
                               1
                                   1
                                        1
                                            1
                                                 1
                                                     1
                                                          1
                                                              1
                                                                   1
                                                                       0
0
    1
        1
             1
                 1
                      1
                           1
                               1
                                   1
                                        1
                                            1
                                                 1
                                                     1
                                                          1
                                                              1
                                                                   1
                                                                       0
                                   1
                                        1
                                            1
                                                 1
                                                     1
                                                          1
                                                              1
                                                                   1
0
    1
        1
             1
                 1
                      1
                           1
                               1
                                                                       0
                                   1
                                        1
                                            1
                                                 1
                                                     1
                                                                   1
0
    1
             1
                 1
                      1
                           1
                               1
                                                          1
                                                              1
                                                                       0
        1
    1
        1
             1
                 1
                      1
                           1
                               1
                                   1
                                        1
                                            1
                                                 1
                                                     1
                                                                   1
                                                                       0
0
    1
        1
             1
                 1
                      1
                          1
                               1
                                   1
                                        1
                                            1
                                                 1
                                                     1
                                                         1
                                                              1
                                                                   1
                                                                       0
0
    1
        1
             1
                 1
                      1
                          1
                               1
                                   1
                                        1
                                            1
                                                 1
                                                     1
                                                         1
                                                              1
                                                                   1
                                                                       0
0
        1
             1
                 1
                      1
                          1
                               1
                                   1
                                        1
                                            1
                                                 1
                                                     1
                                                          1
                                                              1
                                                                   1
                                                                       0
    0
        0
             0
                 0
                      0
                          0
                               0
                                   0
                                        0
                                            0
                                                 0
                                                     0
                                                          0
                                                              0
                                                                   0
                                                                       0
0
          0
                 0.0003
                                                                               ; primary storage coefficient, layer 5
          0
                      30.
                                                                               ; hydraulic conductivity, layer 5
          0
                                                                               ; bottom elevation, layer 5
                      67.
          0
                                                                               ; secondary storage coefficient, layer 5
                      0.2
          0
                      77.
                                                                               ; top elevation, layer 5
        10
                     -0.2(24F3.0)
                                                                      8
                                                                               ; wet-dry, layer 5
0
    0
        0
             0
                 0
                      0
                          0
                               0
                                   0
                                        0
                                            0
                                                 0
                                                     0
                                                          0
                                                              0
                                                                   0
                                                                       0
0
    1
        1
             1
                 1
                      1
                          1
                               1
                                   1
                                        1
                                            1
                                                 1
                                                     1
                                                          1
                                                              1
                                                                   1
                                                                       0
                                                          1
                                                                   1
0
    1
        1
             1
                 1
                      1
                           1
                               1
                                   1
                                        1
                                            1
                                                 1
                                                     1
                                                              1
                                                                       0
0
                                   1
                                        1
                                            1
                                                 1
                                                     1
                                                          1
                                                              1
                                                                   1
                                                                       0
    1
        1
             1
                 1
                      1
                           1
                               1
0
    1
        1
             1
                 1
                      1
                           1
                               1
                                   1
                                        1
                                            1
                                                 1
                                                     1
                                                          1
                                                              1
                                                                   1
                                                                       0
0
    1
        1
             1
                 1
                      1
                           1
                               1
                                   1
                                        1
                                            1
                                                 1
                                                     1
                                                          1
                                                              1
                                                                   1
                                                                       0
0
    1
             1
                 1
                      1
                           1
                               1
                                   1
                                        1
                                            1
                                                 1
                                                     1
                                                          1
                                                              1
                                                                   1
                                                                       0
        1
0
    1
                      1
                           1
                               1
                                   1
                                        1
                                            1
                                                 1
                                                     1
                                                          1
                                                              1
                                                                   1
                                                                       0
        1
             1
                 1
0
    1
                           1
                               1
                                   1
                                        1
                                            1
                                                 1
                                                     1
                                                          1
                                                                   1
                                                                       0
0
    1
        1
             1
                 1
                      1
                           1
                               1
                                   1
                                        1
                                            1
                                                 1
                                                     1
                                                          1
                                                              1
                                                                   1
                                                                       0
0
        1
             1
                 1
                      1
                           1
                               1
                                   1
                                        1
                                            1
                                                 1
                                                     1
                                                          1
                                                              1
                                                                   1
                                                                       0
    1
0
        1
             1
                 1
                      1
                           1
                               1
                                   1
                                        1
                                            1
                                                 1
                                                     1
                                                          1
                                                              1
                                                                   1
                                                                       0
                                            1
                                                 1
0
    1
                 1
                      1
                           1
                               1
                                   1
                                        1
                                                     1
                                                          1
                                                              1
                                                                   1
                                                                       0
        1
             1
0
    1
        1
             1
                 1
                      1
                          1
                               1
                                   1
                                        1
                                            1
                                                 1
                                                     1
                                                         1
                                                              1
                                                                   1
                                                                       0
             1
                 1
                      1
                          1
                               1
                                   1
                                        1
                                            1
                                                 1
                                                     1
                                                                       0
0
             1
                 1
                      1
                          1
                               1
                                   1
                                        1
                                            1
                                                 1
                                                     1
                                                         1
                                                              1
                                                                   1
                                                                       0
    1
        1
0
    0
        0
             0
                 0
                      0
                          0
                               0
                                   0
                                        0
                                            0
                                                 0
                                                     0
                                                          0
                                                              0
                                                                   0
                                                                       0
```

Listing of Input Data for Evapotranspiration Package

Input for the Evapotranspiration Package (EVT) follows the column headings below. The input consists of 22 records (lines). Input for the package is read from FORTRAN unit number 11, as specified in the namefile.

```
Column Numbers
                                                                            8
                                                                                              10
                  2.
                           3
                                     4
                                                                                     9
        1
                                                                                                        11
3
                  0
                                                        ; EVT input - NEVTOP, IEVTCB
        1
                  1
                                                        ; input options INSURF,INEVTR,INEXDP,INIEVT
       11
               1.0(19F6.1)
                                               8
                                                        : ET surface
160.0 159.0 157.4 155.9 154.3 152.7 151.6 150.8 150.0 149.2 148.4 147.3 145.7 144.1 142.6 141.0 140.0
160.0 159.0 157.4 155.9 154.3 152.7 151.6 150.8 150.0 149.2 148.4 147.3 145.7 144.1 142.6 141.0 140.0
160.0 159.0 157.4 155.9 154.3 152.7 151.6 150.8 150.0 149.2 148.4 147.3 145.7 144.1 142.6 141.0 140.0
160.0 159.0 157.4 155.9 154.3 152.7 151.6 150.8 150.0 149.2 148.4 147.3 145.7 144.1 142.6 141.0 140.0
160.0 159.0 157.4 155.9 154.3 152.7 151.6 150.8 150.0 149.2 148.4 147.3 145.7 144.1 142.6 141.0 140.0
160.0 159.0 157.4 155.9 154.3 152.7 151.6 150.8 150.0 149.2 148.4 147.3 145.7 144.1 142.6 141.0 140.0
160.0 159.0 157.4 155.9 154.3 152.7 105.0 105.0 105.0 105.0 105.0 147.3 145.7 144.1 142.6 141.0 140.0
160.0 159.0 157.4 155.9 154.3 152.7 105.0 95.0 95.0 95.0 105.0 147.3 145.7 144.1 142.6 141.0 140.0
160.0\ 159.0\ 157.4\ 155.9\ 154.3\ 152.7\ 105.0\ 95.0\ 95.0\ 95.0\ 105.0\ 147.3\ 145.7\ 144.1\ 142.6\ 141.0\ 140.0
160.0 159.0 157.4 155.9 154.3 152.7 105.0 95.0 95.0 95.0 105.0 147.3 145.7 144.1 142.6 141.0 140.0
160.0 159.0 157.4 155.9 154.3 152.7 105.0 105.0 105.0 105.0 105.0 147.3 145.7 144.1 142.6 141.0 140.0
160.0 159.0 157.4 155.9 154.3 152.7 151.6 150.8 150.0 149.2 148.4 147.3 145.7 144.1 142.6 141.0 140.0
160.0 159.0 157.4 155.9 154.3 152.7 151.6 150.8 150.0 149.2 148.4 147.3 145.7 144.1 142.6 141.0 140.0
160.0 159.0 157.4 155.9 154.3 152.7 151.6 150.8 150.0 149.2 148.4 147.3 145.7 144.1 142.6 141.0 140.0
160.0 159.0 157.4 155.9 154.3 152.7 151.6 150.8 150.0 149.2 148.4 147.3 145.7 144.1 142.6 141.0 140.0
160.0 159.0 157.4 155.9 154.3 152.7 151.6 150.8 150.0 149.2 148.4 147.3 145.7 144.1 142.6 141.0 140.0
160.0 159.0 157.4 155.9 154.3 152.7 151.6 150.8 150.0 149.2 148.4 147.3 145.7 144.1 142.6 141.0 140.0
        0
             0.0141
                                                        ; maximum ET rate
        0
                15.
                                                        ; extinction depth
```

Listing of Input Data for Recharge Package

Input for the Recharge Package (RCH) follows the column headings below. The input consists of 3 records (lines). Input for the package is read from FORTRAN unit number 12, as specified in the namefile.

			С	olumn Num	nbers			
1	. 2	3	4		5	6	7	8
1234567890	1234567890	1234567890	1234567890	123456789	0123456789	012345678	9012345678	90
3	0				; RC	CH input - NR	CHOP,IRCHCI	В
1	. 0				; inp	out options IN	RECH,INIRCH	I
0	0.0116				; rec	harge rate		

Listing of Input Data for Strongly-Implicit Procedure Package

Input for the Strongly-Implicit Procedure Package (SIP) follows the column headings below. The input consists of 2 records (lines). Input for the package is read from FORTRAN unit number 13, as specified in the namefile.

			Colum	n Numbers			
1	2	3	4	5	6	7	8
123456789012	345678901234	5678901234	15678901234	5678901234	5678901234	5678901234	567890
500	5				; SIP input	- MXITER,NF	PARM

Listing of Input Data for the Flow and Head Boundary Package

Input for the Flow and Head Boundary Package (FHB) follows the column headings below. The input consists of 324 records (lines). Input for the package is read from FORTRAN unit number 21, as specified in the namefile. The fourth column is not used by MODFLOW but may be used by MOC3D.

						O FIID :
1	0	320	0	0	0	0 ; FHB input
21	1.0	1				; simulation times for input
0.0						
21	1.0	1				; boundary head values
1	1	1	160	160.00		
1	2	1	160	160.00		
1	3	1	160	160.00		
1	4	1	160	160.00		
(162 records h	nave been or	nitted ass	ianina h	eads in all	lavers	on the west and east boundaries
to 160 and 140					2	
5	14	17	140	140.00		
5	15	17	140	140.00		
5	16	17	140	140.00		
5	17	17	140	140.00		
1	1	2	150	158.85		
1	1	3	150	157.31		
1	1	J		155.77		
1	1	4	150			
1 1 1 2 1 1 1 1 1 1 1 1 1 1 1 1 1 1 1 1	, 1	5	150	154.23	-	
						oss the northern and southern
					een 160	and 140 feet.)
5	17	13	140	145.77		
5	17	14	144	144.23		
5	17	15	140	142.69		
5	17	16	140	141.15		

Listing of Input Data for the Lake Package

Input for the Lake Package (LAK) follows the column headings below. The input consists of 50 records (lines). Input for the package is read from FORTRAN unit number 16, as specified in the namefile.

	0	1				0											; LAK input - NLAKES,ILKCB ; THETA
	11	0.0															; initial stage
		1				0			0								; input/output options
		16				1(2	413)								3	; lake position array, layer 1
0	0	0	0	0	0	Ò	0	0	0	0	0	0	0	0	0	0	, 1
0	0	0	0	0	0	0	0	0	0	0	0	0	0	0	0	0	
0	0	0	0	0	0	0	0	0	0	0	0	0	0	0	0	0	
0	0	0	0	0	0	0	0	0	0	0	0	0	0	0	0	0	
0	0	0	0	0	0	0	0	0	0	0	0	0	0	0	0	0	
0	0	0	0	0	0	0	0	0	0	0	0	0	0	0	0	0	
0	0	0	0	0	0	1	1	1	1	1	0	0	0	0	0	0	
0	0	0	0	0	0	1	1	1	1	1	0	0	0	0	0	0	
0	0	0	0	0	0	1	1	1	1	1	0	0	0	0	0	0	
0	0	0	0	0	0	1	1	1	1	1	0	0	0	0	0	0	
0	0	0	0	0	0	1	1	1	1	1	0	0	0	0	0	0	
0	0	0	0	0	0	0	0	0	0	0	0	0	0	0	0	0	
0	0	0	0	0	0	0	0	0	0	0	0	0	0	0	0	0	
0	0	0	0	0	0	0	0	0	0	0	0	0	0	0	0	0	
0	0	0	0	0	0	0	0	0	0	0	0	0	0	0	0	0	
0	0	0	0	0	0	0	0	0	0	0	0	0	0	0	0	0	
0	0	0	0	0	0	0	0	0	0	0	0	0	0	0	0	0	
		16				1(2	413)								3	; lake position array, layer 2
0	0	0	0	0	0	0	0	0	0	0	0	0	0	0	0	0	
0	0	0	0	0	0	0	0	0	0	0	0	0	0	0	0	0	
0	0	0	0	0	0	0	0	0	0	0	0	0	0	0	0	0	
0	0	0	0	0	0	0	0	0	0	0	0	0	0	0	0	0	

()	0	0	0	0	0	0	0	0	0	0	0	0	0	0	0	0	
()	0	0	0	0	0	0	0	0	0	0	0	0	0	0	0	0	
()	0	0	0	0	0	0	0	0	0	0	0	0	0	0	0	0	
()	0	0	0	0	0	0	1	1	1	0	0	0	0	0	0	0	
()	0	0	0	0	0	0	1	1	1	0	0	0	0	0	0	0	
()	0	0	0	0	0	0	1	1	1	0	0	0	0	0	0	0	
()	0	0	0	0	0	0	0	0	0	0	0	0	0	0	0	0	
()	0	0	0	0	0	0	0	0	0	0	0	0	0	0	0	0	
()	0	0	0	0	0	0	0	0	0	0	0	0	0	0	0	0	
()	0	0	0	0	0	0	0	0	0	0	0	0	0	0	0	0	
()	0	0	0	0	0	0	0	0	0	0	0	0	0	0	0	0	
()	0	0	0	0	0	0	0	0	0	0	0	0	0	0	0	0	
()	0	0	0	0	0	0	0	0	0	0	0	0	0	0	0	0	
			0				0											; lake position array, layer 3
			0				0											; lake position array, layer 4
			0				0											; lake position array, layer 5
			0			0.1	0											; lakebed leakance array, layer 1
			0			0.1	0											; lakebed leakance array, layer 2
			0			0.1	0											; lakebed leakance array, layer 3
			0			0.1	0											; lakebed leakance array, layer 4
			0			0.1	0											; lakebed leakance array, layer 5
			0															; number of coalescing lake systems
	0	.0	116		0.	010	3		0	.0			0.0					; recharge,ET,runoff,withdrawal rates

Listing of Input Data for the Output-Control Package

Input for the Output-Control Package (OC) follows the column headings below. The input consists of 241 records (lines). Input for the package is read from FORTRAN unit number 17, as specified in the namefile.

			Col	umn N	Numbers			
1	2	3	4		5	6	7	8
2345678901234	1567890123	4567890123450	5789012	34567	8901234	5678901234	5678901234	156789
-14	9	18	19		; format	ting and file u	nit options	
0	0	0	1	1	; output	options, time	step 1	
0	0	0	0		; head-d	rawdown prin	t/file options, ti	ime step
0	0	0	1	2	; time st	ep 2		
0	0	0	0					
0	0	0	1	3	; time st	ep 3		
0	0	0	0					
0	0	0	1	4	; time st	ep 4		
0	0	0	0					
0	0	0	1	5	; time st	ep 5		
0	0	0	0					
0	0	0	1	6	; time st	ер б		
0	0	0	0					
0	0	0	1	7	; time st	ep 7		
0	0	0	0					
0	0	0	1	8	; time st	ep 8		
0	0	0	0					
0	0	0	1	9	; time st	ep 9		
0	0	0	0					
1	1	1	1	10	; time st	ep 10		
0	0	0	0					
0	0	0	0					
0	0	0	0					
0	0	0	0					
1	0	0	0					
The previous	24 lines a	are repeated	9 more	time	s.)			

Documentation of a Computer Program to Simulate Lake-Aquifer Interaction Using the MODFLOW Ground-Water Flow Model and the MOC3D Solute-Transport Model

Listing of Input Data for the Gage Package

Input for the Gage Package (GAGE) follows the column headings below. The input consists of 2 records (lines). Input for the package is read from FORTRAN unit number 33, as specified in the namefile.

			Colum	n Numbers			
1	2	3	4	5	6	7	8
123456789012345	678901234	56789012349	5678901234	5678901234	56789012345	678901234	567890

1 pumber of gages

1 ; number of gages

-1 37 ; lake or stream segment number and output unit number

Selected Pages from Printed Results for Test Simulation 1 - Transient Case

(Title lines and beginning of input data)

1 MODFLOW
U.S. GEOLOGICAL SURVEY MODULAR FINITE-DIFFERENCE GROUND-WATER FLOW MODEL

5 LAYERS 17 ROWS 17 COLUMNS

1 STRESS PERIOD(S) IN SIMULATION

MODEL TIME UNIT IS DAYS

(Output from LAK3AL module of Lake Package)

LAK3 -- LAKE PACKAGE, VERSION 3, 6/28/99 INPUT READ FROM UNIT 16 SPACE ALLOCATION FOR 2890 GRID CELL FACES ADJACENT TO LAKES MAXIMUM NUMBER OF LAKES IS 1 FOR THIS SIMULATION CELL-BY-CELL SEEPAGES WILL NOT BE PRINTED OR SAVED

THETA = .00 METHOD FOR UPDATING LAKE STAGES IN ITERATIONS OF THE SOLUTION FOR AQUIFER HEADS.

0.0 IS EXPLICIT, 0.5 IS CENTERED, AND 1.0 IS FULLY IMPLICIT.

24602 ELEMENTS IN X ARRAY ARE USED BY THE LAKE PACKAGE

(Output from LAK3RP module of Lake Package)

INITIAL LAKE STAGE: LAKE STAGE

1 110.000

LAKE ID ARRAY FOR LAYER

READING ON UNIT 16 WITH FORMAT: (2413)

	1	2	3	4	5	6	7	8	9	10	11	12	13	14	15	16	17
1		0	0		0	0	0	0	0	0							
2	0	0	0	0	0	0	0	0	0	0	0	0	0	0	0	0	0
3	Ö	0	Ö	0	Ö	0	Ö	0	0	Ö	Ö	Ö	0	0	Ö	0	Ö
4	0	0	0	0	0	0	0	0	0	0	0	0	0	0	0	0	0
5	0	0	0	0	0	0	0	0	0	0	0	0	0	0	0	0	0
6	0	0	0	0	0	0	0	0	0	0	0	0	0	0	0	0	0
7	0	0	0	0	0	0	1	1	1	1	1	0	0	0	0	0	0
8	0	0	0	0	0	0	1	1	1	1	1	0	0	0	0	0	0
9	0	0	0	0	0	0	1	1	1	1	1	0	0	0	0	0	0
10	0	0	0	0	0	0	1	1	1	1	1	0	0	0	0	0	0
11	0	0	0	0	0	0	1	1	1	1	1	0	0	0	0	0	0
12	0	0	0	0	0	0	0	0	0	0	0	0	0	0	0	0	0
13	0	0	0	0	0	0	0	0	0	0	0	0	0	0	0	0	0
14	0	0	0	0	0	0	0	0	0	0	0	0	0	0	0	0	0
15	0	0	0	0	0	0	0	0	0	0	0	0	0	0	0	0	0
16	0	0	0	0	0	0	0	0	0	0	0	0	0	0	0	0	0
17	0	0	0	0	0	0	0	0	0	0	0	0	0	0	0	0	0
					LAKE	ID	ARRAY	FOR	LΑ	YER	2						

	1	2	3	4	5	6	7	8	9	10	11	12	13	14	15	16	17
1	0	0	0	0	0	0	0	0	0	0	0	0	0	0	0	0	0
2	0	0	0	0	0	0	0	0	0	0	0	0	0	0	0	0	0
3	0	0	0	0	0	0	0	0	0	0	0	0	0	0	0	0	0
4	0	0	0	0	0	0	0	0	0	0	0	0	0	0	0	0	0
5	0	0	0	0	0	0	0	0	0	0	0	0	0	0	0	0	0
6	0	0	0	0	0	0	0	0	0	0	0	0	0	0	0	0	0
7	0	0	0	0	0	0	0	0	0	0	0	0	0	0	0	0	0
8	0	0	0	0	0	0	0	1	1	1	0	0	0	0	0	0	0
9	0	0	0	0	0	0	0	1	1	1	0	0	0	0	0	0	0
10	0	0	0	0	0	0	0	1	1	1	0	0	0	0	0	0	0
11	0	0	0	0	0	0	0	0	0	0	0	0	0	0	0	0	0
12	0	0	0	0	0	0	0	0	0	0	0	0	0	0	0	0	0
13	0	0	0	0	0	0	0	0	0	0	0	0	0	0	0	0	0
14	0	0	0	0	0	0	0	0	0	0	0	0	0	0	0	0	0
15	0	0	0	0	0	0	0	0	0	0	0	0	0	0	0	0	0
16	0	0	0	0	0	0	0	0	0	0	0	0	0	0	0	0	0
17	0	0	0	0	0	0	0	0	0	0	0	0	0	0	0	0	0

LAKE ID ARRAY = 0 FOR LAYER 3

LAKE ID ARRAY = 0 FOR LAYER 4

LAKE ID ARRAY = 0 FOR LAYER 5

LAKEBED LEAKANCE ARRAY = .1000000 FOR LAYER 1

LAKEBED LEAKANCE ARRAY = .1000000 FOR LAYER 2

LAKEBED LEAKANCE ARRAY = .1000000 FOR LAYER 3

LAKEBED LEAKANCE ARRAY = .1000000 FOR LAYER 4

LAKEBED LEAKANCE ARRAY = .1000000 FOR LAYER 5

(Output from LAK3RP - List of Cell Interfaces Determined by Code)

LOCATIONS, LAKE #, INTERFACE TYPE FOR GRID CELLS ADJACENT TO LAKES

_____ LAYER # ROW # COLUMN # LAKE # INTERFACE TYPE LAKEBED LEAKANCE 1 7 6 1 1 .10000 8 9 .10000 1 1 .10000 10 11 .10000 1 1 .10000 2 1 6 .10000 7 2 0 .10000 .10000 2 8 0 .10000 2 8 2 9 0 .10000 2 9 .10000 2 10 0 .10000 .10000 2 10 2 11 .10000 1 2 7 1 12 .10000 1 6 8 1 2 .10000 2 7 8 1 0 .10000

2	7	8	1	2	.10000
3	8	8	1	0	.10000
3	9	8	1	0	.10000
3	10	8	1	0	.10000
2	11	8	1	0	.10000
2	11	8	1	2	.10000
1	12	8	1	2	.10000
1	6	9	1	2	.10000
2	7	9	1	0	.10000
2	7	9	1	2	.10000
3	8	9	1	0	.10000
3	9	9	1	0	.10000
3	10	9	1	0	.10000
2	11	9	1	0	.10000
2	11	9	1	2	.10000
1	12	9	1	2	.10000
1	6	10	1	2	.10000
2	7	10	1	0	.10000
2	7	10	1	2	.10000
3	8	10	1	0	.10000
3	9	10	1	0	.10000
3	10	10	1	0	.10000
2	11	10	1	0	.10000
2	11	10	1	2	.10000
1	12	10	1	2	.10000
1	6	11	1	2	.10000
2	7	11	1	0	.10000
2	8	11	1	0	.10000
2	8	11	1	1	.10000
2	9	11	1	0	.10000
2	9	11	1	1	.10000
2	10	11	1	0	.10000
2	10	11	1	1	.10000
2	11	11	1	0	.10000
1	12	11	1	2	.10000
1	7	12	1	1	.10000
1	8	12	1	1	.10000
1	9	12	1	1	.10000
1	10	12	1	1	.10000
1	11	12	1	1	.10000

NUMBER OF LAKE-AQUIFER CELL INTERFACES = 57

(Output from LAK3RP - List of Cell Interface Conductance Values)

		С			INTE	RFACE COND	UCTANCES F	OR LAKES		
L		0								
A		L	L	T	(IF TYP	E = 1 OR 2	, CONDUCTA	NCES ARE P	ER UNIT TH	ICKNESS.)
Y	R	U	Α	Y						
E	0	M	K	P			LAKEBED	C O N	D U C T A	N C E S
R	W	N	E	E	DELTA Y	DELTA X	LEAKANCE	LAKEBED	AQUIFER	COMBINED
1	7	6	1	1	5.00E+02	1.00E+03	1.00E-01	5.00E+01	3.00E+01	1.88E+01
1	8	6	1	1	5.00E+02	1.00E+03	1.00E-01	5.00E+01	3.00E+01	1.88E+01
1	9	6	1	1	5.00E+02	1.00E+03	1.00E-01	5.00E+01	3.00E+01	1.88E+01
1	10	6	1	1	5.00E+02	1.00E+03	1.00E-01	5.00E+01	3.00E+01	1.88E+01
1	11	6	1	1	5.00E+02	1.00E+03	1.00E-01	5.00E+01	3.00E+01	1.88E+01
1	6	7	1	2	1.00E+03	5.00E+02	1.00E-01	5.00E+01	3.00E+01	1.88E+01
2	7	7	1	0	5.00E+02	5.00E+02	1.00E-01	2.50E+04	7.50E+05	2.46E+04

2	8	7	1	0	5.00E+02	5.00E+02	1.00E-01	2.50E+04	7.50E+05	2.46E+04
2	8	7	1	1	5.00E+02	5.00E+02	1.00E-01	5.00E+01	6.00E+01	2.73E+01
2	9	7	1	0	5.00E+02	5.00E+02	1.00E-01	2.50E+04	7.50E+05	2.46E+04
2	9	7	1	1	5.00E+02	5.00E+02	1.00E-01	5.00E+01	6.00E+01	2.73E+01
2	10	7	1	0	5.00E+02	5.00E+02	1.00E-01	2.50E+04	7.50E+05	2.46E+04
2	10	7	1	1	5.00E+02	5.00E+02	1.00E-01	5.00E+01	6.00E+01	2.73E+01
2	11	7	1	0	5.00E+02	5.00E+02	1.00E-01	2.50E+04	7.50E+05	2.46E+04
1	12	7	1	2	1.00E+03	5.00E+02	1.00E-01	5.00E+01	3.00E+01	1.88E+01
1	6	8	1	2	1.00E+03	5.00E+02	1.00E-01	5.00E+01	3.00E+01	1.88E+01
2	7	8	1	0	5.00E+02	5.00E+02	1.00E-01	2.50E+04	7.50E+05	2.46E+04
2	7	8	1	2	5.00E+02	5.00E+02	1.00E-01	5.00E+01	6.00E+01	2.73E+01
3	8	8	1	0	5.00E+02	5.00E+02	1.00E-01	2.50E+04	7.50E+05	2.46E+04
3	9	8	1	0	5.00E+02	5.00E+02	1.00E-01	2.50E+04	7.50E+05	2.46E+04
3	10	8	1	0	5.00E+02	5.00E+02	1.00E-01	2.50E+04	7.50E+05	2.46E+04
2	11	8	1	0	5.00E+02	5.00E+02	1.00E-01	2.50E+04	7.50E+05	2.46E+04
2	11	8	1	2	5.00E+02	5.00E+02	1.00E-01	5.00E+01	6.00E+01	2.73E+01
1	12	8	1	2	1.00E+03	5.00E+02	1.00E-01	5.00E+01	3.00E+01	1.88E+01
1	6	9	1	2	1.00E+03	5.00E+02	1.00E-01	5.00E+01	3.00E+01	1.88E+01
2	7	9	1	0	5.00E+02	5.00E+02	1.00E-01	2.50E+04	7.50E+05	2.46E+04
2	7	9	1	2	5.00E+02	5.00E+02	1.00E-01	5.00E+01	6.00E+01	2.73E+01
3	8	9	1	0	5.00E+02	5.00E+02	1.00E-01	2.50E+04	7.50E+05	2.46E+04
3	9	9	1	0	5.00E+02	5.00E+02	1.00E-01	2.50E+04	7.50E+05	2.46E+04
3	10	9	1	0	5.00E+02	5.00E+02	1.00E-01	2.50E+04	7.50E+05	2.46E+04
2	11	9	1	0	5.00E+02	5.00E+02	1.00E-01	2.50E+04	7.50E+05	2.46E+04
2	11	9	1	2	5.00E+02	5.00E+02	1.00E-01	5.00E+01	6.00E+01	2.73E+01
1	12	9	1	2	1.00E+03	5.00E+02	1.00E-01	5.00E+01	3.00E+01	1.88E+01
1	6	10	1	2	1.00E+03	5.00E+02	1.00E-01	5.00E+01	3.00E+01	1.88E+01
2	7	10	1	0	5.00E+02	5.00E+02	1.00E-01	2.50E+04	7.50E+05	2.46E+04
2	7	10	1	2	5.00E+02	5.00E+02	1.00E-01	5.00E+01	6.00E+01	2.73E+01
3	8	10	1	0	5.00E+02	5.00E+02	1.00E-01	2.50E+04	7.50E+05	2.46E+04
3	9	10	1	0	5.00E+02	5.00E+02	1.00E-01	2.50E+04	7.50E+05	2.46E+04
3	10	10	1	0	5.00E+02	5.00E+02	1.00E-01	2.50E+04	7.50E+05	2.46E+04
2	11	10	1	0	5.00E+02	5.00E+02	1.00E-01	2.50E+04	7.50E+05	2.46E+04
2	11	10	1	2	5.00E+02	5.00E+02	1.00E-01	5.00E+01	6.00E+01	2.73E+01
1	12	10	1	2	1.00E+03	5.00E+02	1.00E-01	5.00E+01	3.00E+01	1.88E+01
1	6	11	1	2	1.00E+03	5.00E+02	1.00E-01	5.00E+01	3.00E+01	1.88E+01
2	7	11	1	0	5.00E+02	5.00E+02	1.00E-01	2.50E+04	7.50E+05	2.46E+04
2	8	11	1	0	5.00E+02	5.00E+02	1.00E-01	2.50E+04	7.50E+05	2.46E+04
2	8	11	1	1	5.00E+02	5.00E+02	1.00E-01	5.00E+01	6.00E+01	2.73E+01
2	9	11	1	0	5.00E+02	5.00E+02	1.00E-01	2.50E+04	7.50E+05	2.46E+04
2	9	11	1	1	5.00E+02	5.00E+02	1.00E-01	5.00E+01	6.00E+01	2.73E+01
2	10	11	1	0	5.00E+02	5.00E+02	1.00E-01	2.50E+04	7.50E+05	2.46E+04
2	10	11	1	1	5.00E+02	5.00E+02	1.00E-01	5.00E+01	6.00E+01	2.73E+01
2	11	11	1	0	5.00E+02	5.00E+02	1.00E-01	2.50E+04	7.50E+05	2.46E+04
1	12	11	1	2	1.00E+03	5.00E+02	1.00E-01	5.00E+01	3.00E+01	1.88E+01
1	7	12	1	1	5.00E+02	1.00E+03	1.00E-01	5.00E+01	3.00E+01	1.88E+01
1	8	12	1	1	5.00E+02	1.00E+03	1.00E-01	5.00E+01	3.00E+01	1.88E+01
1	9	12	1	1	5.00E+02	1.00E+03	1.00E-01	5.00E+01	3.00E+01	1.88E+01
1	10	12	1	1	5.00E+02	1.00E+03	1.00E-01	5.00E+01	3.00E+01	1.88E+01
1	11	12	1	1	5.00E+02	1.00E+03	1.00E-01	5.00E+01	3.00E+01	1.88E+01

(Output from LAK3RP - Computed stage/volume relation)

STAGE/VOLUME RELATION FOR LAKE 1

```
STAGE
       VOLUME
97.0000 0.000E+00
97.2000 4.500E+05
97.4000 9.000E+05
97.6000 1.350E+06
97.8000 1.800E+06
98.0000 2.250E+06
98.2000 2.700E+06
98.4000 3.150E+06
98.6000 3.600E+06
98.8000 4.050E+06
99.0000 4.500E+06
99.2000 4.950E+06
99.4000 5.400E+06
99.6000 5.850E+06
99.8000 6.300E+06
100.0000 6.750E+06
```

(110 similar lines omitted)

```
122.1996 1.175E+08
122.3996 1.187E+08
122.5996 1.200E+08
122.7996 1.212E+08
122.9996 1.225E+08
123.1996 1.237E+08
123.3996 1.250E+08
123.5996 1.262E+08
123.7996 1.275E+08
123.9996 1.287E+08
124.1996 1.300E+08
124.3996 1.312E+08
124.5996 1.325E+08
124.7996 1.337E+08
124.9996 1.350E+08
125.1996 1.362E+08
125.3996 1.375E+08
125.5996 1.387E+08
125.7996 1.400E+08
125.9996 1.412E+08
126.1996 1.425E+08
126.3996 1.437E+08
126.5995 1.450E+08
126.7995 1.462E+08
126.9995 1.475E+08
```

MIIMBER	OF	CONNECTED	T.AKE	SYSTEMS	TN	SIMULATION IS	. 0

LAKE	PRECIP	EVAP	RUNOFF	WITHDRAW	BOTTOM	AREA
1	.0116	.0103	0.000E+00	0.000E+00	9.700E+01	6.250E+06
(Output f	or time step	10)				

8 ITERATIONS FOR TIME STEP 10 IN STRESS PERIOD 1

MAXIMUM HEAD CHANGE FOR EACH ITERATION:

HEAD CHANGE HEAD CHANGE HEAD CHANGE HEAD CHANGE LAYER, ROW, COL LAYER, ROW, CO

1.591 .8838 .3710 .5573E-01 .7130E-02
(1, 14, 4) (5, 11, 3) (5, 8, 4) (4, 11, 4) (5, 10, 4)
-.6893E-03 -.2124E-03 -.7416E-04
(2, 7, 3) (5, 8, 3) (4, 9, 3)

HEAD/DRAWDOWN PRINTOUT FLAG = 1 TOTAL BUDGET PRINTOUT FLAG = 1 CELL-BY-CELL FLOW TERM FLAG = 1

OUTPUT FLAGS FOR EACH LAYER:

	HEAD	DRAWDOWN	HEAD	DRAWDOWN
LAYER	PRINTOUT	PRINTOUT	SAVE	SAVE
1	0	0	0	0
2	0	0	0	0
3	0	0	0	0
4	0	0	0	0
5	1	0	0	0
0	LAKE CELL	S ARE DRY.		

PERIOD 1 TIME STEP 10 TIME STEP LENGTH 1.9138E+01 PERIOD TIME 1.7535E+02 TOTAL SIMULATION TIME 1.7535E+02

(Output for time step 10 - Water budget for lake)

HYDROLOGIC BUDGET SUMMARIES FOR SIMULATED LAKES

LAKE STAGE PRECIP EVAP RUNOFF

1 113.60 .13875E+07 .12320E+07 .00000

 LAKE
 INFLOW
 OUTFLOW
 INFLOW
 OUTFLOW

 1
 .28758E+07
 .00000
 .00000
 .00000

WATER CONNECTED LAKE UPDATED TIME-STEP STAGE CHANGE
LAKE USE INFLUX VOLUME SURFACE AREA TIME STEP CUMULATIVE
1 .00000 .00000 .63765E+08 .62500E+07 .48502 3.6023

	1	2	3	4	5	6	7	8	9	10
	160.0									
2	160.0	157.0	153.0	150.0	147.8	146.2	145.1	144.5	143.8	143.
3	160.0	154.6	147.1	141.8		137.0				134.
4	160.0	153.0	143.2	135.9	132.0	130.2	129.5	129.1	128.9	128.
5	160.0	152.3	141.1	132.9	128.5	126.3	125.4	125.0	124.8	124.
6	160.0		140.3	131.6	126.7	123.5	121.0	120.3	120.1	120.
7	160.0	151.9	140.0	131.1	125.9	121.1	113.6	113.4	113.3	113.
8	160.0	151.9	139.9	131.0	125.6	120.4	113.4	113.1	113.1	113.
9	160.0	151.9	139.9	130.9	125.5	120.2	113.3	113.1	113.1	113.
10	160.0	151.9	139.9	131.0	125.6	120.4	113.4	113.1	113.1	113.
11	160.0	151.9	140.0	131.1	125.9	121.1	113.6	113.4	113.3	113.
12	160.0	152.0	140.3	131.6	126.7	123.5	121.0	120.3	120.1	120.
13	160.0	152.3	141.1	132.9	128.5	126.3	125.4	125.0	124.8	124.
14	160.0	153.0	143.2	135.9	132.0	130.2	129.5	129.1	128.9	128.
15	160.0	154.6	147.1	141.8	138.7	137.0	136.1	135.7	135.3	134.
16	160.0	157.0	153.0	150.0	147.8	146.2	145.1	144.5	143.8	143.
16 17					147.8 154.4					
		159.1	157.5	155.9		152.8	151.6	150.8	150.0	149.
	160.0	159.1 HEAD I	157.5 N LAYER	155.9 5 AT	154.4	152.8 TIME ST	151.6 EP 10 I	150.8	150.0	149.
17	160.0	159.1 HEAD I	157.5 N LAYER 13	155.9 5 AT 14	154.4 END OF	152.8 TIME ST 16	151.6 EP 10 I 17	150.8	150.0	149.
17	11	159.1 HEAD I 12 147.2	157.5 N LAYER 13145.6	155.9 5 AT 14	154.4 END OF 15 142.5	152.8 TIME ST 16140.9	151.6 EP 10 I 17 140.0	150.8	150.0	149.
17	160.0 	159.1 HEAD I 12 147.2 141.6	157.5 N LAYER 13 145.6 140.4	155.9 5 AT 14 144.1 139.4	154.4 END OF 15 142.5 139.0	152.8 TIME ST 16 140.9 139.2	151.6 EP 10 I 17 140.0 140.0	150.8	150.0	149.
17	160.0 	159.1 HEAD I 12 147.2 141.6 134.1	157.5 N LAYER 13 145.6 140.4	155.9 5 AT 14 144.1 139.4 133.7	154.4 END OF 15 142.5 139.0 134.8	152.8 TIME ST 16 140.9 139.2	151.6 EP 10 I 17 140.0 140.0 140.0	150.8	150.0	149.
17 1 2 3 4	160.0 	159.1 HEAD I 12 147.2 141.6 134.1 128.8	157.5 N LAYER 13 145.6 140.4 133.6 129.1	155.9 5 AT 14 144.1 139.4 133.7 130.1	154.4 END OF 15 142.5 139.0 134.8 132.4	152.8 TIME ST 16 140.9 139.2 137.4 136.4	151.6 EP 10 I 17 140.0 140.0 140.0 140.0	150.8	150.0	149.
17 1 2 3 4 5	160.0 11 148.4 142.5 134.5 128.7 125.0	159.1 HEAD I 12 147.2 141.6 134.1 128.8 125.6	157.5 N LAYER 13 145.6 140.4 133.6 129.1 126.7	155.9 5 AT 14 144.1 139.4 133.7 130.1 128.4	154.4 END OF 15 142.5 139.0 134.8 132.4	152.8 TIME ST 16 140.9 139.2 137.4 136.4 136.0	151.6 EP 10 I 17 140.0 140.0 140.0 140.0	150.8	150.0	149.
17 1 2 3 4	11 	159.1 HEAD I 12 147.2 141.6 134.1 128.8 125.6 123.1	157.5 N LAYER 13 145.6 140.4 133.6 129.1 126.7 125.3	155.9 5 AT 14 144.1 139.4 133.7 130.1 128.4 127.5	154.4 END OF 15 142.5 139.0 134.8 132.4 131.3 130.9	152.8 TIME ST 16 140.9 139.2 137.4 136.4 136.0 135.9	151.6 EP 10 I 17 140.0 140.0 140.0 140.0 140.0	150.8	150.0	149.
17 1 2 3 4 5 6 7	11 148.4 142.5 134.5 128.7 125.0 120.9 113.6	159.1 HEAD I 12 147.2 141.6 134.1 128.8 125.6 123.1 120.8	157.5 N LAYER 13 145.6 140.4 133.6 129.1 126.7 125.3 124.5	155.9 5 AT 14 144.1 139.4 133.7 130.1 128.4 127.5 127.2	154.4 END OF 15 142.5 139.0 134.8 132.4 131.3 130.9 130.7	152.8 TIME ST 16 140.9 139.2 137.4 136.4 136.0 135.9 135.8	151.6 EP 10 I 17 140.0 140.0 140.0 140.0	150.8	150.0	149.
17 1 2 3 4 5 6 7 8	11	159.1 HEAD I 12 147.2 141.6 134.1 128.8 125.6 123.1 120.8 120.1	157.5 N LAYER 13 145.6 140.4 133.6 129.1 126.7 125.3 124.5 124.3	155.9 5 AT 14 144.1 139.4 133.7 130.1 128.4 127.5 127.2 127.1	154.4 END OF 15 142.5 139.0 134.8 132.4 131.3 130.9 130.7 130.7	152.8 TIME ST 16 140.9 139.2 137.4 136.4 136.0 135.9 135.8	151.6 EP 10 I 17 140.0 140.0 140.0 140.0 140.0 140.0 140.0	150.8	150.0	149.
17 1 2 3 4 5 6 7	11	159.1 HEAD I 12 147.2 141.6 134.1 128.8 125.6 123.1 120.8 120.1 119.9	157.5 N LAYER 13 145.6 140.4 133.6 129.1 126.7 125.3 124.5 124.3	155.9 5 AT 14 144.1 139.4 133.7 130.1 128.4 127.5 127.2 127.1 127.1	154.4 END OF 15 142.5 139.0 134.8 132.4 131.3 130.9 130.7 130.7	152.8 TIME ST 16 140.9 139.2 137.4 136.4 136.0 135.9 135.8 135.8	151.6 EP 10 I 17 140.0 140.0 140.0 140.0 140.0 140.0	150.8	150.0	149.
17 1 2 3 4 5 6 7 8	11	159.1 HEAD I 12 147.2 141.6 134.1 128.8 125.6 123.1 120.8 120.1	157.5 N LAYER 13 145.6 140.4 133.6 129.1 126.7 125.3 124.5 124.3	155.9 5 AT 14 144.1 139.4 133.7 130.1 128.4 127.5 127.2 127.1	154.4 END OF 15 142.5 139.0 134.8 132.4 131.3 130.9 130.7 130.7	152.8 TIME ST 16 140.9 139.2 137.4 136.4 136.0 135.9 135.8	151.6 EP 10 I 17 140.0 140.0 140.0 140.0 140.0 140.0 140.0 140.0	150.8	150.0	149.
17 1 2 3 4 5 6 7 8 9 10	160.0 11 148.4 142.5 134.5 128.7 125.0 120.9 113.6 113.3 113.3	159.1 HEAD I 12 147.2 141.6 134.1 128.8 125.6 123.1 120.8 120.1 119.9 120.1	157.5 N LAYER 13 145.6 140.4 133.6 129.1 126.7 125.3 124.5 124.3 124.2	155.9 5 AT 14 144.1 139.4 133.7 130.1 128.4 127.5 127.2 127.1 127.1	154.4 END OF 15 142.5 139.0 134.8 132.4 131.3 130.9 130.7 130.7 130.7	152.8 TIME ST 16 140.9 139.2 137.4 136.4 136.0 135.9 135.8 135.8 135.8	151.6 EP 10 I 17 140.0 140.0 140.0 140.0 140.0 140.0 140.0 140.0 140.0	150.8	150.0	149.
17 1 2 3 4 5 6 7 8 9 10 11	11	159.1 HEAD I 12 147.2 141.6 134.1 128.8 125.6 123.1 120.8 120.1 119.9 120.1 120.8	157.5 N LAYER 13 145.6 140.4 133.6 129.1 126.7 125.3 124.5 124.3 124.5 124.3	155.9 5 AT 14 144.1 139.4 133.7 130.1 128.4 127.5 127.2 127.1 127.1 127.1	154.4 END OF 15 142.5 139.0 134.8 132.4 131.3 130.9 130.7 130.7 130.7 130.7	152.8 TIME ST 16 140.9 139.2 137.4 136.4 136.0 135.9 135.8 135.8 135.8	151.6 EP 10 I 17 140.0 140.0 140.0 140.0 140.0 140.0 140.0 140.0 140.0	150.8	150.0	149.
17 1 2 3 4 5 6 7 8 9 10 11 12	11	159.1 HEAD I 12 147.2 141.6 134.1 128.8 125.6 123.1 120.8 120.1 119.9 120.1 120.8 123.1	157.5 N LAYER 13 145.6 140.4 133.6 129.1 126.7 125.3 124.5 124.3 124.5 124.3 124.5	155.9 5 AT 14 144.1 139.4 133.7 130.1 128.4 127.5 127.2 127.1 127.1 127.1 127.2	154.4 END OF 15 142.5 139.0 134.8 132.4 131.3 130.9 130.7 130.7 130.7 130.7 130.7	152.8 TIME ST 16 140.9 139.2 137.4 136.4 136.0 135.9 135.8 135.8 135.8 135.8	151.6 EP 10 I 17 140.0 140.0 140.0 140.0 140.0 140.0 140.0 140.0 140.0 140.0	150.8	150.0	149.
17 1 2 3 4 5 6 7 8 9 10 11 12 13	160.0 11 148.4 142.5 134.5 128.7 125.0 120.9 113.6 113.3 113.3 113.3 113.6 120.9 125.0	159.1 HEAD I 12 147.2 141.6 134.1 128.8 125.6 123.1 120.8 120.1 119.9 120.1 120.8 123.1 125.6	157.5 N LAYER 13 145.6 140.4 133.6 129.1 126.7 125.3 124.5 124.3 124.2 124.3 124.5 125.3 126.7	155.9 5 AT 14 144.1 139.4 133.7 130.1 128.4 127.5 127.2 127.1 127.1 127.1 127.1 127.5 128.4	154.4 END OF 15 142.5 139.0 134.8 132.4 131.3 130.9 130.7 130.7 130.7 130.7 130.7 130.7	152.8 TIME ST 16 140.9 139.2 137.4 136.4 136.0 135.8 135.8 135.8 135.8 135.8 135.8	151.6 EP 10 I 17 140.0 140.0 140.0 140.0 140.0 140.0 140.0 140.0 140.0 140.0 140.0	150.8	150.0	149.
17 1 2 3 4 5 6 7 8 9 10 11 12 13 14	160.0 11 148.4 142.5 134.5 128.7 125.0 120.9 113.6 113.3 113.3 113.3 113.6 120.9 125.0 128.7	159.1 HEAD I 12 147.2 141.6 134.1 128.8 125.6 123.1 120.8 120.1 119.9 120.1 120.8 123.1 125.6 123.1	157.5 N LAYER 13 145.6 140.4 133.6 129.1 126.7 125.3 124.5 124.3 124.2 124.3 124.5 125.3 126.7 129.1	155.9 5 AT 14 144.1 139.4 133.7 130.1 128.4 127.5 127.2 127.1 127.1 127.1 127.1 127.5 128.4 130.1	154.4 END OF 15 142.5 139.0 134.8 132.4 131.3 130.9 130.7 130.7 130.7 130.7 130.7 130.7 130.7	152.8 TIME ST 16 140.9 139.2 137.4 136.4 136.0 135.9 135.8 135.8 135.8 135.8 135.8 135.8 135.8	151.6 EP 10 I 17 140.0 140.0 140.0 140.0 140.0 140.0 140.0 140.0 140.0 140.0 140.0 140.0 140.0	150.8	150.0	149.

(Output for time step 10 - Water budget for aquifer showing lake seepage)

UMETRIC BUDGET FOR	ENTIRE MODEL AT	END OF TIME STEP 10 IN	STRESS PERIOD 1
CUMULATIVE VOLUMES	L**3	RATES FOR THIS TIME STE	P L**3/T
IN:		IN:	
STORAGE =	33100.9000	STORAGE =	.0000
CONSTANT HEAD =	353151900.0000	CONSTANT HEAD =	
ET =	.0000	ET =	.0000
RECHARGE =	305103300.0000	RECHARGE =	1740000.0000
SPECIFIED FLOWS =	.0000	SPECIFIED FLOWS =	.0000
LAKE SEEPAGE =	.0000	LAKE SEEPAGE =	.0000
TOTAL IN =	658288300.0000	TOTAL IN =	2689362.0000
OUT:		OUT:	
STORAGE =	598187800.0000	STORAGE =	2038967.0000
CONSTANT HEAD =	.0000	CONSTANT HEAD =	.0000
ET =	39010640.0000	ET =	500132.4000
RECHARGE =	.0000	RECHARGE =	.0000
SPECIFIED FLOWS =	.0000	SPECIFIED FLOWS =	.0000
LAKE SEEPAGE =	21090200.0000	LAKE SEEPAGE =	150266.0000
TOTAL OUT =	658288600.0000	TOTAL OUT =	2689365.0000
IN - OUT =	-320.0000	IN - OUT =	-3.5000

(Output for time step 10 - Time summary)

	TIME	SUMMA	ARY AT	END O	F TIME	STEP	10 IN	STRESS	PERIOD	1		
			SECON	DS	MINUT	ES	HOUE	RS	DAYS		YEARS	
TIME	STEP L	ENGTH	1.653	52E+06	27559	∍.	459	.31	19.13	8	5.23969E-	-02
STRESS	PERIOD	TIME	1.515	00E+07	2.5249	99E+05	5 4208	3.3	175.3	5	.48007	
	TOTAL	TIME	1.515	00E+07	2.5249	99E+05	5 4208	3.3	175.3	5	.48007	

.00 PERCENT DISCREPANCY =

.00

(Output for time step 100)

PERCENT DISCREPANCY =

4 ITERATIONS FOR TIME STEP 100 IN STRESS PERIOD 1

MAXIMUM HEAD CHANGE FOR EACH ITERATION:

 HEAD CHANGE
 HEAD CHANGE

 ${\tt HEAD/DRAWDOWN}$ PRINTOUT FLAG = 1 TOTAL BUDGET PRINTOUT FLAG = 1 CELL-BY-CELL FLOW TERM FLAG = 1

OUTPUT FLAGS FOR EACH LAYER:

	HEAD	DRAWDOWN	HEAD	DRAWDOWN
LAYER	PRINTOUT	PRINTOUT	SAVE	SAVE
1	0	0	0	0
2	0	0	0	0
3	0	0	0	0
4	0	0	0	0
5	1	0	0	0
0	LAKE CELL	S ARE DRY.		

PERIOD 1 TIME STEP 100 TIME STEP LENGTH 1.1374E+02 PERIOD TIME 5.0000E+03 TOTAL SIMULATION TIME 5.0000E+03

(Output for time step 100 - Water budget for lake)

HYDROLOGIC BUDGET SUMMARIES FOR SIMULATED LAKES

LAKE STAGE PRECIP EVAP RUNOFF
1 148.29 .82461E+07 .73220E+07 .00000

 LAKE
 INFLOW
 OUTFLOW
 INFLOW
 OUTFLOW

 1
 .19181E+07
 .28415E+07
 .00000
 .00000

 WATER
 CONNECTED LAKE
 UPDATED
 TIME-STEP
 STAGE
 CHANGE

 LAKE
 USE
 INFLUX
 VOLUME
 SURFACE AREA
 TIME STEP
 CUMULATIVE

 1
 .00000
 .00000
 .28055E+09
 .62500E+07
 -.13733E-03
 38.287

(Output for time step 100 - Table of aquifer heads in layer 5)

HEAD IN LAYER 5 AT END OF TIME STEP100 IN STRESS PERIOD 1 ______ 7 2 5 6 3 4 8 1 1 160.0 159.1 157.5 155.9 154.4 152.8 151.6 150.8 150.0 149.2 160.0 158.7 156.9 155.2 153.5 151.9 150.7 149.9 149.1 148.4 160.0 158.4 156.3 154.5 152.8 151.2 150.0 149.2 148.4 147.6 4 160.0 158.3 156.1 154.2 152.4 150.8 149.6 148.8 148.1 147.3 5 160.0 158.2 156.0 154.0 152.2 150.5 149.4 148.6 147.9 147.2 160.0 158.2 155.9 153.9 152.1 150.3 149.1 148.5 148.0 147.5 160.0 158.2 155.9 153.9 152.0 150.1 148.4 148.3 148.3 148.3 7 160.0 158.2 155.9 153.8 151.9 150.0 148.3 148.3 148.3 148.3 8 160.0 158.2 155.8 153.8 151.9 150.0 148.3 148.3 148.3 148.3 9 10 160.0 158.2 155.9 153.8 151.9 150.0 148.3 148.3 148.3 148.3 11 160.0 158.2 155.9 153.9 152.0 150.1 148.4 148.3 148.3 148.3 160.0 158.2 155.9 153.9 152.1 150.3 149.1 148.5 148.0 147.5 12 160.0 158.2 156.0 154.0 152.2 150.5 149.4 148.6 147.9 147.2 13 14 160.0 158.3 156.1 154.2 152.4 150.8 149.6 148.8 148.1 147.3 15 160.0 158.4 156.3 154.5 152.8 151.2 150.0 149.2 148.4 147.6 16 160.0 158.7 156.9 155.2 153.5 151.9 150.7 149.9 149.1 148.4 17 160.0 159.1 157.5 155.9 154.4 152.8 151.6 150.8 150.0 149.2

	11	12	13	14	15	16	17
1	148.4	147.2	145.6	144.1	142.5	140.9	140.0
2	147.6	146.4	144.8	143.3	141.8	140.5	140.0
3	146.9	145.7	144.1	142.7	141.3	140.2	140.0
4	146.5	145.4	143.8	142.4	141.1	140.1	140.0
5	146.5	145.3	143.7	142.3	141.0	140.1	140.0
6	146.8	145.5	143.8	142.2	141.0	140.1	140.0
7	148.2	145.9	143.9	142.3	141.0	140.1	140.0
8	148.2	146.0	143.9	142.3	141.0	140.1	140.0
9	148.2	146.0	143.9	142.3	141.0	140.1	140.0
10	148.2	146.0	143.9	142.3	141.0	140.1	140.0
11	148.2	145.9	143.9	142.3	141.0	140.1	140.0
12	146.8	145.5	143.8	142.2	141.0	140.1	140.0
13	146.5	145.3	143.7	142.3	141.0	140.1	140.0
14	146.5	145.4	143.8	142.4	141.1	140.1	140.0
15	146.9	145.7	144.1	142.7	141.3	140.2	140.0
16	147.6	146.4	144.8	143.3	141.8	140.5	140.0
17	148.4	147.2	145.6	144.1	142.5	140.9	140.0

(Output for time step 100 - Water budget for aquifer showing lake seepage)

VOLUMETRIC BUDGET FOR ENTIRE MODEL AT END OF TIME STEP100 IN STRESS PERIOD 1

CUMULATIVE VOLUMES L^{**3} RATES FOR THIS TIME STEP L^{**3}/T _____ -----IN: IN: STORAGE = 33131.2700 STORAGE = 5.6178E-02 CONSTANT HEAD = 1290829000.0000 CONSTANT HEAD = 166880.8000 ET = .00000 SPECIFIED FLOWS = TOTAL IN = 10070540000.0000 TOTAL IN = 1931864.0000 OUT: OUT: STORAGE = 1011716000.0000 STORAGE = 23.8247

CONSTANT HEAD = 38468440.0000 CONSTANT HEAD = 9491.0120

ET = 8742021000.0000 ET = 1905485.0000

.0000 RECHARGE = .0000
.0000 .0000 RECHARGE = .0000 SPECIFIED FLOWS = SPECIFIED FLOWS = .0000 LAKE SEEPAGE = 278344400.0000 LAKE SEEPAGE = 16863.9500 TOTAL OUT = 10070550000.0000 TOTAL OUT = 1931864.0000 IN - OUT = IN - OUT = -7168.0000.1250 PERCENT DISCREPANCY = .00 PERCENT DISCREPANCY = .00

	TIME	SUMMA	RY AT	END OF	TIME	STEP10	0 IN	STRESS	PERIOD	1		
			SECONI	os	MINUTE	ES	HOUR	RS	DAYS		YEARS	
TIME	STEP LI	ENGTH	9.8270	08E+06	1.6378	35E+05	2729	9.7	113.74		.31140	
STRESS	PERIOD	TIME	4.3200	02E+08	7.2000	03E+06	1.200	01E+05	5000.0		13.689	
	TOTAL	TIME	4.3200	02E+08	7.2000	03E+06	1.200	01E+05	5000.0		13.689	

Listing of Input Data Sets for Test Simulation 1 - Steady-State Case

Listing of Input Data for the Lake Package

Input for the Lake Package (LAK) follows the column headings below. The input consists of 50 records (lines). Input for the package is read from FORTRAN unit number 16, as specified in the namefile.

Column Numbers
1 2 3 4 5 5 6 7 8
12345678901234567890123456789012345678901234567890123456789012345678901234567890

$0.00 \\ 110.0 \\ 1$	0 50 0.001 100.0 170.0 0 0		; LAK input - NLAKES,ILKCB ; THETA,NSSITR,SSCNCR ; initial, minimum, maximum stages ; input/output options
0 0 0 0 0 0 0 0 0 0 0 0 0 0 0 0 0 0 0	1(24I3) 0 0 0 0 0 0 0 0 0 0 0 0 0 0 0 0 0 0 0	3 0 1 0 0 0 0	; lake position array, layer 1
0 0 0 0 0 0 0 0 0 0 0 0	0 0 0 0 0 0 0 0 0 0 0 0.10 0.10 0.10 0.1	0 0 0 0 0 0 0	; lake position array, layer 3; lake position array, layer 4; lake position array, layer 5; lakebed leakance array, layer 1; lakebed leakance array, layer 2; lakebed leakance array, layer 3; lakebed leakance array, layer 4; lakebed leakance array, layer 5; number of coalescing lake system

Selected Pages from Printed Results for Test Simulation 1 - Steady-State Case

Steady-State Simulation

```
(Title lines and beginning of input data)
```

```
INITIAL LAKE STAGE: LAKE STAGE SS MIN SS MAX

1 110.000 100.000 170.000
```

(Lake ID and leakance arrays omitted - they are the same as for the transient run)
(Interface and conductance tables omitted - they are the same as for the transient run)

NUMBER OF CONNECTED LAKE SYSTEMS IN SIMULATION IS 0

LAKE	PRECIP	EVAP	RUNOFF	WITHDRA	AW BOTTOM	AREA	
1	.0116	.0103 0	.000E+00	0.000E+	00 9.700E+01	6.250E+06	
ALL LAKE:	S CONVERGED	TO STEADY	-STATE AFTE	R 2	ITERATIONS		

AVERAGE SEED = .00000194 MINIMUM SEED = .00000137

5 ITERATION PARAMETERS CALCULATED FROM AVERAGE SEED:

```
.000000E+00 .962690E+00 .998608E+00 .999948E+00 .999998E+00
ALL LAKES CONVERGED TO STEADY-STATE AFTER 2 ITERATIONS
```

(459 similar records omitted - no more than one lake iteration after 281 MODFLOW iterations)

```
ALL LAKES CONVERGED TO STEADY-STATE AFTER 1 ITERATIONS
```

472 ITERATIONS FOR TIME STEP 1 IN STRESS PERIOD 1

MAXIMUM HEAD CHANGE FOR EACH ITERATION:

HEAD CHANGE HEAD CHANGE HEAD CHANGE HEAD CHANGE LAYER, ROW, COL LAYER, ROW, CO

```
30.76
            17.73
                      14.37
                                 27.25
                                           7.574
( 1, 2, 2) ( 1, 3, 3) ( 5, 14, 3) ( 1, 8, 4) ( 5, 12,
            .8803
                      1.145 .9846
  1.055
                                           .6372
( 1, 13, 3) ( 5, 6, 8) ( 1, 6, 9) ( 5, 6, 10) ( 2, 8, 11)
            .5908
                                 .5902
                      .7517
                                           .8456
  .8307
( 2, 11, 7) ( 5, 9, 9) ( 5, 10, 8) ( 3, 8, 10) ( 3, 10,
                      .5453
  .5684
            .5713
                                 .8003
( 2, 7, 7) ( 5, 10, 8) ( 3, 8, 10) ( 3, 10, 8) ( 2, 8, 11)
```

⁷⁸ Documentation of a Computer Program to Simulate Lake-Aquifer Interaction Using the MODFLOW Ground-Water Flow Model and the MOC3D Solute-Transport Model

(174 similar lines omitted)

```
.1458E-03 .1548E-03 .1326E-03 .2007E-03 .1304E-03
(2, 7, 7) (5, 10, 8) (3, 8, 10) (3, 10, 8) (3, 8, 10)
  .1792E-03 .1277E-03 .1648E-03 .1292E-03 .1813E-03
( 2, 7, 7) ( 5, 9, 9) ( 5, 10, 8) ( 2, 9, 11) ( 2, 11, 9)
  .1158E-03 .1116E-03 .1116E-03 .1615E-03 .1204E-03
(2, 7, 7) (5, 10, 8) (3, 8, 10) (3, 10, 8) (3, 8, 10)
  .1511E-03 .9660E-04
(2, 7, 7) (5, 9, 9)
```

(Lake budget data)

0 LAKE CELLS ARE DRY.

PERIOD 1 TIME STEP 1 TIME STEP LENGTH 1.0000E+00 PERIOD TIME 1.0000E+00 TOTAL SIMULATION TIME 1.0000E+00

HYDROLOGIC BUDGET SUMMARIES FOR SIMULATED LAKES

LAKE STAGE PRECIP EVAP RUNOFF 1 148.28 72500. 64375. .00000

GROUND WATER SURFACE WATER LAKE INFLOW OUTFLOW INFLOW OUTFLOW 1 16884. 24955. .00000 .00000

WATER CONNECTED LAKE UPDATED TIME-STEP STAGE CHANGE INFLUX VOLUME SURFACE AREA TIME STEP CUMULATIVE LAKE USE 1 .00000 .00000 .28052E+09 .62500E+07 .00000 38.284

HEAD IN LAYER 5 AT END OF TIME STEP 1 IN STRESS PERIOD 1 ______

	1	2	3	4	5	6	7	8	9	10
1	160.0	158.9	157.3	155.8	154.2	152.7	151.5	150.8	150.0	149.2
2	160.0	158.6	156.7	155.1	153.4	151.9	150.7	149.9	149.1	148.4
3	160.0	158.4	156.3	154.5	152.8	151.1	150.0	149.2	148.4	147.6
4	160.0	158.3	156.1	154.2	152.4	150.8	149.6	148.8	148.1	147.3
5	160.0	158.2	155.9	154.0	152.2	150.5	149.4	148.6	147.9	147.2
6	160.0	158.2	155.9	153.9	152.1	150.3	149.1	148.5	148.0	147.5
7	160.0	158.2	155.9	153.8	152.0	150.1	148.4	148.3	148.3	148.3
8	160.0	158.2	155.8	153.8	151.9	150.0	148.3	148.3	148.3	148.3
9	160.0	158.2	155.8	153.8	151.9	150.0	148.3	148.3	148.3	148.3
10	160.0	158.2	155.8	153.8	151.9	150.0	148.3	148.3	148.3	148.3
11	160.0	158.2	155.9	153.8	152.0	150.1	148.4	148.3	148.3	148.3
12	160.0	158.2	155.9	153.9	152.1	150.3	149.1	148.5	148.0	147.5
13	160.0	158.2	155.9	154.0	152.2	150.5	149.4	148.6	147.9	147.2
14	160.0	158.3	156.1	154.2	152.4	150.8	149.6	148.8	148.1	147.3
15	160.0	158.4	156.3	154.5	152.8	151.1	150.0	149.2	148.4	147.6
16	160.0	158.6	156.7	155.1	153.4	151.9	150.7	149.9	149.1	148.4
17	160.0	158.9	157.3	155.8	154.2	152.7	151.5	150.8	150.0	149.2
1										

11 12 13 14 15 16 17
1 148.5 147.3 145.8 144.2 142.7 141.1 140.0 2 147.6 146.4 144.9 143.4 141.9 140.6 140.0 3 146.9 145.7 144.2 142.7 141.4 140.3 140.0 4 146.5 145.4 143.8 142.4 141.1 140.2 140.0 5 146.5 145.3 143.7 142.3 141.0 140.1 140.0 6 146.8 145.5 143.8 142.2 141.0 140.1 140.0 7 148.2 145.9 143.9 142.3 141.0 140.1 140.0 8 148.2 146.0 143.9 142.3 141.0 140.1 140.0 9 148.2 146.0 143.9 142.3 141.0 140.1 140.0 10 148.2 146.0 143.9 142.3 141.0 140.1 140.0 11 148.2 145.9 143.9 142.3 141.0 140.1 140.0 12 146.8 145.5 143.8 142.2 141.0 140.1 140.0 13 146.5 145.3 143.7 142.3 141.0 140.1 140.0 14 146.5 145.4 143.8 142.2 141.0 140.1 140.0 15 146.9 145.7 144.2 142.7 141.0 140.1 140.0 16 147.6 146.4 144.9 143.4 141.1 140.2 140.0 17 148.5 147.3 145.8 144.2 142.7 141.4 140.3 140.0 1
2 147.6 146.4 144.9 143.4 141.9 140.6 140.0 3 146.9 145.7 144.2 142.7 141.4 140.3 140.0 4 146.5 145.4 143.8 142.4 141.1 140.2 140.0 5 146.5 145.3 143.7 142.3 141.0 140.1 140.0 6 146.8 145.5 143.8 142.2 141.0 140.1 140.0 7 148.2 145.9 143.9 142.3 141.0 140.1 140.0 8 148.2 146.0 143.9 142.3 141.0 140.1 140.0 9 148.2 146.0 143.9 142.3 141.0 140.1 140.0 10 148.2 145.9 143.9 142.3 141.0 140.1 140.0 11 148.2 145.9 143.9 142.3 141.0 140.1 140.0 12 146.8 145.5 143.8 142.2 141.0 140.1 140.0 13 146.5 145.3 143.7 142.3 141.0 140.1 140.0 14 146.5 145.4 143.8 142.2 141.0 140.1 140.0 15 146.9 145.7 144.2 142.7 141.4 140.3 140.0 16 147.6 146.4 144.9 143.4 141.9 140.6 140.0 17 148.5 147.3 145.8 144.2 142.7 141.1 140.0 18 VOLUMETRIC BUDGET FOR ENTIRE MODEL AT END OF TIME STEP L**3/T
3 146.9 145.7 144.2 142.7 141.4 140.3 140.0 4 146.5 145.4 143.8 142.4 141.1 140.2 140.0 5 146.5 145.3 143.7 142.3 141.0 140.1 140.0 6 146.8 145.5 143.8 142.2 141.0 140.1 140.0 7 148.2 145.9 143.9 142.3 141.0 140.1 140.0 8 148.2 146.0 143.9 142.3 141.0 140.1 140.0 9 148.2 146.0 143.9 142.3 141.0 140.1 140.0 10 148.2 146.0 143.9 142.3 141.0 140.1 140.0 11 148.2 145.9 143.9 142.3 141.0 140.1 140.0 12 146.8 145.5 143.8 142.2 141.0 140.1 140.0 13 146.5 145.3 143.7 142.3 141.0 140.1 140.0 14 146.5 145.4 143.8 142.2 141.0 140.1 140.0 15 146.9 145.7 144.2 142.7 141.0 140.1 140.0 16 147.6 146.4 144.9 143.4 141.9 140.6 140.0 17 148.5 147.3 145.8 144.2 142.7 141.1 140.0 18 VOLUMETRIC BUDGET FOR ENTIRE MODEL AT END OF TIME STEP 1 IN STRESS PERIOD 1 CUMULATIVE VOLUMES L**3 RATES FOR THIS TIME STEP L**3/T
4 146.5 145.4 143.8 142.4 141.1 140.2 140.0 5 146.5 145.3 143.7 142.3 141.0 140.1 140.0 6 146.8 145.5 143.8 142.2 141.0 140.1 140.0 7 148.2 145.9 143.9 142.3 141.0 140.1 140.0 8 148.2 146.0 143.9 142.3 141.0 140.1 140.0 9 148.2 146.0 143.9 142.3 141.0 140.1 140.0 10 148.2 146.0 143.9 142.3 141.0 140.1 140.0 11 148.2 145.9 143.9 142.3 141.0 140.1 140.0 12 146.8 145.5 143.8 142.2 141.0 140.1 140.0 13 146.5 145.3 143.7 142.3 141.0 140.1 140.0 14 146.5 145.4 143.8 142.2 141.0 140.1 140.0 15 146.9 145.7 144.2 142.7 141.1 140.2 140.0 16 147.6 146.4 144.9 143.4 141.9 140.6 140.0 17 148.5 147.3 145.8 144.2 142.7 141.1 140.0 18 VOLUMETRIC BUDGET FOR ENTIRE MODEL AT END OF TIME STEP 1 IN STRESS PERIOD 1 CUMULATIVE VOLUMES L**3 RATES FOR THIS TIME STEP L**3/T
5
6 146.8 145.5 143.8 142.2 141.0 140.1 140.0 7 148.2 145.9 143.9 142.3 141.0 140.1 140.0 8 148.2 146.0 143.9 142.3 141.0 140.1 140.0 9 148.2 146.0 143.9 142.3 141.0 140.1 140.0 10 148.2 146.0 143.9 142.3 141.0 140.1 140.0 11 148.2 145.9 143.9 142.3 141.0 140.1 140.0 12 146.8 145.5 143.8 142.2 141.0 140.1 140.0 13 146.5 145.3 143.7 142.3 141.0 140.1 140.0 14 146.5 145.4 143.8 142.2 141.0 140.1 140.0 15 146.9 145.7 144.2 142.7 141.4 140.2 140.0 16 147.6 146.4 144.9 143.4 141.9 140.6 140.0 17 148.5 147.3 145.8 144.2 142.7 141.1 140.0 1 VOLUMETRIC BUDGET FOR ENTIRE MODEL AT END OF TIME STEP 1 IN STRESS PERIOD 1
7 148.2 145.9 143.9 142.3 141.0 140.1 140.0 8 148.2 146.0 143.9 142.3 141.0 140.1 140.0 9 148.2 146.0 143.9 142.3 141.0 140.1 140.0 10 148.2 146.0 143.9 142.3 141.0 140.1 140.0 11 148.2 145.9 143.9 142.3 141.0 140.1 140.0 12 146.8 145.5 143.8 142.2 141.0 140.1 140.0 13 146.5 145.3 143.7 142.3 141.0 140.1 140.0 14 146.5 145.4 143.8 142.4 141.1 140.2 140.0 15 146.9 145.7 144.2 142.7 141.4 140.3 140.0 16 147.6 146.4 144.9 143.4 141.9 140.6 140.0 17 148.5 147.3 145.8 144.2 142.7 141.1 140.0 1 VOLUMETRIC BUDGET FOR ENTIRE MODEL AT END OF TIME STEP 1 IN STRESS PERIOD 1 CUMULATIVE VOLUMES L**3 RATES FOR THIS TIME STEP L**3/T
8 148.2 146.0 143.9 142.3 141.0 140.1 140.0 9 148.2 146.0 143.9 142.3 141.0 140.1 140.0 10 148.2 146.0 143.9 142.3 141.0 140.1 140.0 11 148.2 145.9 143.9 142.3 141.0 140.1 140.0 12 146.8 145.5 143.8 142.2 141.0 140.1 140.0 13 146.5 145.3 143.7 142.3 141.0 140.1 140.0 14 146.5 145.4 143.8 142.4 141.1 140.2 140.0 15 146.9 145.7 144.2 142.7 141.4 140.3 140.0 16 147.6 146.4 144.9 143.4 141.9 140.6 140.0 17 148.5 147.3 145.8 144.2 142.7 141.1 140.0 1 VOLUMETRIC BUDGET FOR ENTIRE MODEL AT END OF TIME STEP 1 IN STRESS PERIOD 1
9 148.2 146.0 143.9 142.3 141.0 140.1 140.0 10 148.2 146.0 143.9 142.3 141.0 140.1 140.0 11 148.2 145.9 143.9 142.3 141.0 140.1 140.0 12 146.8 145.5 143.8 142.2 141.0 140.1 140.0 13 146.5 145.3 143.7 142.3 141.0 140.1 140.0 14 146.5 145.4 143.8 142.4 141.1 140.2 140.0 15 146.9 145.7 144.2 142.7 141.4 140.3 140.0 16 147.6 146.4 144.9 143.4 141.9 140.6 140.0 17 148.5 147.3 145.8 144.2 142.7 141.1 140.0 1 VOLUMETRIC BUDGET FOR ENTIRE MODEL AT END OF TIME STEP 1 IN STRESS PERIOD 1
10 148.2 146.0 143.9 142.3 141.0 140.1 140.0 11 148.2 145.9 143.9 142.3 141.0 140.1 140.0 12 146.8 145.5 143.8 142.2 141.0 140.1 140.0 13 146.5 145.3 143.7 142.3 141.0 140.1 140.0 14 146.5 145.4 143.8 142.4 141.1 140.2 140.0 15 146.9 145.7 144.2 142.7 141.4 140.3 140.0 16 147.6 146.4 144.9 143.4 141.9 140.6 140.0 17 148.5 147.3 145.8 144.2 142.7 141.1 140.0 1 VOLUMETRIC BUDGET FOR ENTIRE MODEL AT END OF TIME STEP 1 IN STRESS PERIOD 1
11 148.2 145.9 143.9 142.3 141.0 140.1 140.0 12 146.8 145.5 143.8 142.2 141.0 140.1 140.0 13 146.5 145.3 143.7 142.3 141.0 140.1 140.0 14 146.5 145.4 143.8 142.4 141.1 140.2 140.0 15 146.9 145.7 144.2 142.7 141.4 140.3 140.0 16 147.6 146.4 144.9 143.4 141.9 140.6 140.0 17 148.5 147.3 145.8 144.2 142.7 141.1 140.0 1 VOLUMETRIC BUDGET FOR ENTIRE MODEL AT END OF TIME STEP 1 IN STRESS PERIOD 1
12 146.8 145.5 143.8 142.2 141.0 140.1 140.0 13 146.5 145.3 143.7 142.3 141.0 140.1 140.0 14 146.5 145.4 143.8 142.4 141.1 140.2 140.0 15 146.9 145.7 144.2 142.7 141.4 140.3 140.0 16 147.6 146.4 144.9 143.4 141.9 140.6 140.0 17 148.5 147.3 145.8 144.2 142.7 141.1 140.0 1 VOLUMETRIC BUDGET FOR ENTIRE MODEL AT END OF TIME STEP 1 IN STRESS PERIOD 1
13 146.5 145.3 143.7 142.3 141.0 140.1 140.0 14 146.5 145.4 143.8 142.4 141.1 140.2 140.0 15 146.9 145.7 144.2 142.7 141.4 140.3 140.0 16 147.6 146.4 144.9 143.4 141.9 140.6 140.0 17 148.5 147.3 145.8 144.2 142.7 141.1 140.0 1 VOLUMETRIC BUDGET FOR ENTIRE MODEL AT END OF TIME STEP 1 IN STRESS PERIOD 1
14 146.5 145.4 143.8 142.4 141.1 140.2 140.0 15 146.9 145.7 144.2 142.7 141.4 140.3 140.0 16 147.6 146.4 144.9 143.4 141.9 140.6 140.0 17 148.5 147.3 145.8 144.2 142.7 141.1 140.0 1 VOLUMETRIC BUDGET FOR ENTIRE MODEL AT END OF TIME STEP 1 IN STRESS PERIOD 1
15 146.9 145.7 144.2 142.7 141.4 140.3 140.0 16 147.6 146.4 144.9 143.4 141.9 140.6 140.0 17 148.5 147.3 145.8 144.2 142.7 141.1 140.0 1 VOLUMETRIC BUDGET FOR ENTIRE MODEL AT END OF TIME STEP 1 IN STRESS PERIOD 1
16 147.6 146.4 144.9 143.4 141.9 140.6 140.0 17 148.5 147.3 145.8 144.2 142.7 141.1 140.0 1 VOLUMETRIC BUDGET FOR ENTIRE MODEL AT END OF TIME STEP 1 IN STRESS PERIOD 1
17 148.5 147.3 145.8 144.2 142.7 141.1 140.0 1 VOLUMETRIC BUDGET FOR ENTIRE MODEL AT END OF TIME STEP 1 IN STRESS PERIOD 1 CUMULATIVE VOLUMES L**3 RATES FOR THIS TIME STEP L**3/T IN: IN: CONSTANT HEAD = 166883.1000 CONSTANT HEAD = 166883.1000
VOLUMETRIC BUDGET FOR ENTIRE MODEL AT END OF TIME STEP 1 IN STRESS PERIOD 1 CUMULATIVE VOLUMES L**3 RATES FOR THIS TIME STEP L**3/T IN: IN: CONSTANT HEAD = 166883.1000 CONSTANT HEAD = 166883.1000
VOLUMETRIC BUDGET FOR ENTIRE MODEL AT END OF TIME STEP 1 IN STRESS PERIOD 1 CUMULATIVE VOLUMES L**3 RATES FOR THIS TIME STEP L**3/T IN: IN: CONSTANT HEAD = 166883.1000 CONSTANT HEAD = 166883.1000
IN: IN: IN: CONSTANT HEAD = 166883.1000 CONSTANT HEAD = 166883.1000
CONSTANT HEAD = 166883.1000 CONSTANT HEAD = 166883.1000
CONSTANT HEAD = 166883.1000 CONSTANT HEAD = 166883.1000
RECHARGE = 1740000.0000 RECHARGE = 1740000.0000
SPECIFIED FLOWS = .0000 SPECIFIED FLOWS = .0000
LAKE SEEPAGE = 24954.6300 LAKE SEEPAGE = 24954.6300
TOTAL IN = 1931838.0000 TOTAL IN = 1931838.0000
OUT: OUT:
CONSTANT HEAD = 9490.4130 CONSTANT HEAD = 9490.4130
ET = 1905448.0000 ET = 1905448.0000
RECHARGE = .0000 RECHARGE = .0000
SPECIFIED FLOWS = .0000 SPECIFIED FLOWS = .0000 LAKE SEEPAGE = 16884.4900 LAKE SEEPAGE = 16884.4900
LARE SEEPAGE - 10004.4500 LARE SEEPAGE - 10004.4500
TOTAL OUT = 1931823.0000 TOTAL OUT = 1931823.0000
IN - OUT = 14.5000 IN - OUT = 14.5000
PERCENT DISCREPANCY = .00 PERCENT DISCREPANCY = .00
TIME SUMMARY AT END OF TIME STEP 1 IN STRESS PERIOD 1 SECONDS MINUTES HOURS DAYS YEARS
TIME STEP LENGTH 86400. 1440.0 24.000 1.0000 2.73785E-03
STRESS PERIOD TIME 86400. 1440.0 24.000 1.0000 2.73785E-03
TOTAL TIME 86400. 1440.0 24.000 1.0000 2.73785E-03

Listing of Input Data Sets for Test Simulation 1 - Drying-Rewetting Case

Listing of Input Data for the Lake Package

Input for the Lake Package (LAK) follows the column headings below. The input consists of 52 records (lines). Input for the package is read from FORTRAN unit number 16, as specified in the namefile.

Column Numbers
1 2 3 4 5 6 7 8
1234567890123456789012345678901234567890123456789012345678901234567890

1 0.00 140.0	0			; LAK input - N ; THETA ; initial stage	LAKES,ILKCB
1	0	0		; input/output op	tions, stress period 1
16	1(2413)			3 ; lake position ar	ray, layer 1
0 0 0 0 0	0 0 0 0	0 0 0	0 0 0 0	0 0 0	
0 0 0 0	0 0 0 0	0 0 0	0 0 0 0	0 0	
0 0 0 0	0 0 0 0	0 0 0	0 0 0 0	0 0	
0 0 0 0	0 0 0 0	0 0 0	0 0 0 0	0 0	
0 0 0 0 0	0 0 0 0 0 0 0 1 1	0 0 0 1 1 1	0 0 0 0 0	0 0 0	
0 0 0 0	0 0 1 1	1 1 1	0 0 0 0	0 0	
0 0 0 0	0 0 1 1	1 1 1	0 0 0 0	0 0	
0 0 0 0	0 0 1 1	1 1 1	0 0 0 0	0 0	
0 0 0 0	$ \begin{array}{cccccccccccccccccccccccccccccccccccc$	1 1 1 0 0 0	0 0 0 0 0	0 0 0	
0 0 0 0	0 0 0 0	0 0 0	0 0 0 0	0 0	
0 0 0 0	0 0 0 0	0 0 0	0 0 0 0	0 0	
0 0 0 0	0 0 0 0	0 0 0	0 0 0 0	0 0	
0 0 0 0 0 0 0 0	0 0 0 0	0 0 0	0 0 0 0	0 0 0	
16	1(2413)		0 0 0 0	3 ; lake position ar	ray, layer 2
0 0 0 0	0 0 0 0	0 0 0	0 0 0 0	0 0	
0 0 0 0	0 0 0 0	0 0 0	0 0 0 0	0 0	
0 0 0 0 0	0 0 0 0 0	0 0 0	0 0 0 0 0	0 0 0	
0 0 0 0	0 0 0 0	0 0 0	0 0 0 0	0 0	
0 0 0 0	0 0 0 0	0 0 0	0 0 0 0	0 0	
0 0 0 0 0 0 0 0	$ \begin{array}{cccccccccccccccccccccccccccccccccccc$	0 0 0 1 1 0	0 0 0 0 0	0 0 0	
0 0 0 0	0 0 0 1	1 1 0	0 0 0 0	0 0	
0 0 0 0	0 0 0 1	1 1 0	0 0 0 0	0 0	
0 0 0 0	0 0 0 0	0 0 0	0 0 0 0	0 0	
0 0 0 0 0 0 0 0	0 0 0 0	0 0 0	0 0 0 0	0 0 0	
0 0 0 0 0	0 0 0 0 0 0 0	0 0 0	0 0 0 0	0 0	
0 0 0 0	0 0 0 0	0 0 0	0 0 0 0	0 0	
0 0 0 0	0 0 0 0	0 0 0	0 0 0 0	0 0	
0 0 0 0	0 0 0 0	0 0 0	0 0 0 0	0 0 ; lake position	arrosy losyar 2
0	0 0			; lake position	
0	0			; lake position	array, layer 5
0	0.10				nce array, layer 1
0 0	0.10 0.10				nce array, layer 2 nce array, layer 3
0	0.10				nce array, layer 4
0	0.10			; lakebed leaka	nce array, layer 5
0	0 0410	0 0	0 0		alescing lake systems
0.0000 -1	0.0412	0.0	0.0	; recharge,ET,runoff,w	ithdrawal rates,period 2 tions, stress period 2
0.0116	0.0103	0.0	0.0	; recharge,ET,runoff,w	
	.	•	-	,	, г этгэ,

Selected Pages from Printed Results for Test Simulation 1 - Drying-Rewetting Case

(Period 1, time step 30 - early in drying period, all lake cells still contain water)

7 ITERATIONS FOR TIME STEP 30 IN STRESS PERIOD 1

MAXIMUM HEAD CHANGE FOR EACH ITERATION:

HEAD CHANGE HEAD CHANGE HEAD CHANGE HEAD CHANGE LAYER, ROW, COL LAYER, ROW, CO

0 LAKE CELLS ARE DRY.

PERIOD 1 TIME STEP 30 TIME STEP LENGTH 2.8438E+01 PERIOD TIME 6.4965E+02 TOTAL SIMULATION TIME 6.4965E+02

HYDROLOGIC BUDGET SUMMARIES FOR SIMULATED LAKES

LAKE STAGE PRECIP EVAP RUNOFF

1 122.17 .00000 .73228E+07 .00000

 LAKE
 INFLOW
 OUTFLOW
 INFLOW
 OUTFLOW

 1
 .41411E+07
 .00000
 .00000
 .00000

WATER CONNECTED LAKE UPDATED TIME-STEP STAGE CHANGE
LAKE USE INFLUX VOLUME SURFACE AREA TIME STEP CUMULATIVE
1 .00000 .00000 .11730E+09 .62500E+07 -.50906 -17.831

1

HEAD IN LAYER 5 AT END OF TIME STEP 30 IN STRESS PERIOD 1

	1	2	3	4	5	6	7	8	9	10
1	160.0	158.9	157.3	155.8	154.2	152.7	151.5	150.8	150.0	149.2
2	160.0	154.3	150.6	148.3	146.5	144.8	143.6	142.8	142.0	141.2
3	160.0	152.3	146.9	144.1	142.0	140.2	138.9	138.1	137.3	136.5
4	160.0	151.7	145.7	142.5	140.2	138.2	136.8	135.9	135.1	134.4
5	160.0	151.5	145.3	141.9	139.2	136.4	134.5	133.4	132.6	132.0
6	160.0	151.4	145.1	141.4	138.0	133.8	130.4	129.1	128.4	128.1
7	160.0	151.4	145.0	141.2	137.2	131.3	123.2	122.9	122.9	122.9
8	160.0	151.4	145.0	141.1	136.8	130.5	122.9	122.7	122.7	122.7
9	160.0	151.4	145.0	141.1	136.7	130.3	122.9	122.7	122.7	122.7
10	160.0	151.4	145.0	141.1	136.8	130.5	122.9	122.7	122.7	122.7
11	160.0	151.4	145.0	141.2	137.2	131.3	123.2	122.9	122.9	122.9
12	160.0	151.4	145.1	141.4	138.0	133.8	130.4	129.1	128.4	128.1
13	160.0	151.5	145.3	141.9	139.2	136.4	134.5	133.4	132.6	132.0
14	160.0	151.7	145.7	142.5	140.2	138.2	136.8	135.9	135.1	134.4
15	160.0	152.3	146.9	144.1	142.0	140.2	138.9	138.1	137.3	136.5
16	160.0	154.3	150.6	148.3	146.5	144.8	143.6	142.8	142.0	141.2
17	160.0	158.9	157.3	155.8	154.2	152.7	151.5	150.8	150.0	149.2
1										

```
HEAD IN LAYER 5 AT END OF TIME STEP 30 IN STRESS PERIOD 1
  ______
        11
               12 13 14 15
                                             16
 1 148.5 147.3 145.8 144.2 142.7 141.1 140.0
   2 140.4 139.2 137.7 136.2 135.2 135.7 140.0
   3 135.7 134.6 133.1 131.8 131.4 133.5 140.0
   4 133.7 132.7 131.5 130.4 130.2 132.8 140.0
   5 \qquad 131.6 \quad 131.2 \quad 130.6 \quad 129.8 \quad 129.8 \quad 132.7 \quad 140.0

    6
    128.2
    129.1
    129.6
    129.5
    129.6
    132.6
    140.0

    7
    123.0
    127.2
    128.9
    129.3
    129.6
    132.6
    140.0

    8
    122.8
    126.7
    128.7
    129.2
    129.6
    132.6
    140.0

    9
    122.8
    126.5
    128.6
    129.2
    129.6
    132.6
    140.0

    10
    122.8
    126.7
    128.7
    129.2
    129.6
    132.6
    140.0

    11
    123.0
    127.2
    128.9
    129.3
    129.6
    132.6
    140.0

    12
    128.2
    129.1
    129.6
    129.5
    129.6
    132.6
    140.0

 10
 11
 12
     131.6 131.2 130.6 129.8 129.8 132.7 140.0
 13
     133.7 132.7 131.5 130.4 130.2 132.8 140.0
 14
 15 135.7 134.6 133.1 131.8 131.4 133.5 140.0
 16 140.4 139.2 137.7 136.2 135.2 135.7 140.0
 17 148.5 147.3 145.8 144.2 142.7 141.1 140.0
(Period 1, time step 70 - lake cells in layer 1 are dry)
   14 ITERATIONS FOR TIME STEP 70 IN STRESS PERIOD 1
MAXIMUM HEAD CHANGE FOR EACH ITERATION:
   HEAD CHANGE HEAD CHANGE HEAD CHANGE
                                                               HEAD CHANGE
 LAYER, ROW, COL LAYER, ROW, COL LAYER, ROW, COL LAYER, ROW, COL LAYER, ROW, COL
 -----
     -2.084 -.4908 -.3403 -.3947E-01
                                                                  -.8158E-01
 -2.084 -.4500 .5155 (3, 9, 9) (4, 9, 11) (2, 9, 7) (4, 8, 11) (2, 11, 11) -.2963E-01 -.1132E-01 .2173E-02 -.3151E-02 -.2217E-03
                                                                  -.2217E-03
   2, 8, 7) ( 4, 7, 7) ( 3, 12, 8) ( 2, 9, 7) ( 5, 6, 8)
                                   -.4937E-03 -.5458E-04
     -.1292E-02
                   -.2815E-03
  (2, 8, 7) (5, 7, 7) (2, 7, 7) (4, 9, 6)
     SECTIONS OF THE LAKE BOTTOM HAVE BECOME DRY. THE DRY SECTIONS
     LIE ABOVE THE FOLLOWING 16 AQUIFER CELLS (LAYER, ROW, COLUMN):
     (\ \ 2,\ \ 7,\ \ 7)\ \ (\ \ 2,\ \ 8,\ \ 7)\ \ (\ \ 2,\ \ 9,\ \ 7)\ \ (\ \ 2,\ 10,\ \ 7)\ \ (\ \ 2,\ 11,\ \ 7)
     ( 2, 7, 8) ( 2, 11, 8) ( 2, 7, 9) ( 2, 11, 9) ( 2, 7, 10)
     ( 2, 11, 10) ( 2, 7, 11) ( 2, 8, 11) ( 2, 9, 11) ( 2, 10, 11)
     ( 2, 11, 11) (
PERIOD 1 TIME STEP 70
                                     TIME STEP LENGTH 6.2792E+01
PERIOD TIME 2.4017E+03 TOTAL SIMULATION TIME 2.4017E+03
     HYDROLOGIC BUDGET SUMMARIES FOR SIMULATED LAKES
    _____
LAKE STAGE PRECIP
                              EVAP
                                          RUNOFF
  1 102.61 .00000
                          .58208E+07 .00000
GROUND WATER SURFACE WATER LAKE INFLOW OUTFLOW INFLOW OUTFLOW
           GROUND WATER
                                    SURFACE WATER
   1 .17359E+07 .00000
                             .00000
                                           .00000
```

WATER CONNECTED LAKE UPDATED TIME-STEP STAGE CHANGE
LAKE USE INFLUX VOLUME SURFACE AREA TIME STEP CUMULATIVE
1 .00000 .00000 .12613E+08 .22500E+07 -1.8155 -37.394

Documentation of a Computer Program to Simulate Lake-Aquifer Interaction Using the MODFLOW Ground-Water Flow Model and the MOC3D Solute-Transport Model

(3, 9, 9) (4, 9, 11) (2, 11, 7) (4, 10, 12) (2, 11, 7) -.9137E-02 -.1972E-02 .6732E-03 .3563E-03 .4822E-04 (2, 7, 7) (5, 7, 8) (3, 12, 9) (5, 12, 10) (2, 6, 7)

```
.....LAKE 1 HAS JUST GONE DRY.....
    SECTIONS OF THE LAKE BOTTOM HAVE BECOME DRY. THE DRY SECTIONS
   LIE ABOVE THE FOLLOWING 25 AOUIFER CELLS (LAYER, ROW, COLUMN):
    (2, 7, 7) (2, 8, 7) (2, 9, 7) (2, 10, 7) (2, 11, 7)
    (\ \ 2\ ,\ \ 7\ ,\ \ 8)\ \ (\ \ 3\ ,\ \ 8)\ \ (\ \ 3\ ,\ \ 9\ ,\ \ 8)\ \ (\ \ 3\ ,\ 10\ ,\ \ 8)\ \ (\ \ 2\ ,\ 11\ ,\ \ 8)
    (2, 7, 9) (3, 8, 9) (3, 9, 9) (3, 10, 9) (2, 11, 9)
    (2, 7, 10) (3, 8, 10) (3, 9, 10) (3, 10, 10) (2, 11, 10)
    (2, 7, 11) (2, 8, 11) (2, 9, 11) (2, 10, 11) (2, 11, 11)
PERIOD 1 TIME STEP 76 TIME STEP LENGTH 7.0714E+01
PERIOD TIME 2.8057E+03 TOTAL SIMULATION TIME 2.8057E+03
   HYDROLOGIC BUDGET SUMMARIES FOR SIMULATED LAKES
   ______
LAKE STAGE PRECIP EVAP RUNOFF
  1 96.44 .00000 .65552E+07 .00000
        GROUND WATER
                             SURFACE WATER
                         INFLOW OUTFLOW
LAKE INFLOW OUTFLOW
                                  .00000
  1 .50630E+07 .00000 .00000
      WATER CONNECTED LAKE UPDATED
                                       TIME-STEP
                                                       STAGE CHANGE
                             VOLUME SURFACE AREA TIME STEP CUMULATIVE
               INFLUX
LAKE
       USE
      (Period 1, time step 77 - lake remains dry, stage set at lake bottom altitude)
   14 ITERATIONS FOR TIME STEP 77 IN STRESS PERIOD 1
MAXIMUM HEAD CHANGE FOR EACH ITERATION:
   HEAD CHANGE HEAD CHANGE HEAD CHANGE HEAD CHANGE
 LAYER, ROW, COL LAYER, ROW, COL LAYER, ROW, COL LAYER, ROW, COL LAYER, ROW, COL
______
                           -.7784
                                        -.1022
   -3.311 -.6755
                                                    -.2501
 (3, 9, 9) (5, 8, 10) (3, 10, 9) (4, 8, 11) (3, 10, 10)
    -.3939E-01 -.1033E-01 .2828E-02 .3859E-02
                                                    .3465E-03
 (\phantom{1}3,\phantom{1}10,\phantom{1}10)\phantom{0}(\phantom{1}5,\phantom{1}9,\phantom{1}10)\phantom{0}(\phantom{1}2,\phantom{1}9,\phantom{1}6)\phantom{0}(\phantom{1}2,\phantom{1}8,\phantom{1}7)\phantom{0}(\phantom{1}4,\phantom{1}10,\phantom{1}6)
                .2560E-03 .2969E-03
    .1018E-02
                                        .3105E-04
 ( 2, 7, 7) ( 4, 7, 8) ( 2, 7, 7) ( 4, 6, 9)
.....LAKE 1 IS DRY.....
   SECTIONS OF THE LAKE BOTTOM HAVE BECOME DRY. THE DRY SECTIONS
   LIE ABOVE THE FOLLOWING 25 AQUIFER CELLS (LAYER, ROW, COLUMN):
    (2, 7, 7) (2, 8, 7) (2, 9, 7) (2, 10, 7) (2, 11, 7)
    (2, 7, 8) (3, 8, 8) (3, 9, 8) (3, 10, 8) (2, 11, 8)
    (2, 7, 9) (3, 8, 9) (3, 9, 9) (3, 10, 9) (2, 11, 9)
    ( 2, 7, 10) ( 3, 8, 10) ( 3, 9, 10) ( 3, 10, 10) ( 2, 11, 10)
    ( 2, 7, 11) ( 2, 8, 11) ( 2, 9, 11) ( 2, 10, 11) ( 2, 11, 11)
PERIOD 1 TIME STEP 77 TIME STEP LENGTH 7.2129E+01
                     TOTAL SIMULATION TIME 2.8779E+03
PERIOD TIME 2.8779E+03
   HYDROLOGIC BUDGET SUMMARIES FOR SIMULATED LAKES
   _____
LAKE STAGE PRECIP EVAP RUNOFF 1 96.44 .00000 .00000 .00000
```

GROUND WATER SURFACE WATER
LAKE INFLOW OUTFLOW INFLOW OUTFLOW

1 .00000 .00000 .00000 .00000

WATER CONNECTED LAKE UPDATED TIME-STEP STAGE CHANGE
LAKE USE INFLUX VOLUME SURFACE AREA TIME STEP CUMULATIVE
1 .00000 .00000 .00000 -.66309 -43.556

(Period 2, time step 2 - lake rewets from ground-water seepage)

18 ITERATIONS FOR TIME STEP 2 IN STRESS PERIOD 2

MAXIMUM HEAD CHANGE FOR EACH ITERATION:

HEAD CHANGE HEAD CHANGE HEAD CHANGE HEAD CHANGE LAYER, ROW, COL LAYER, ROW, CO

______ 2.194 2.143 4.150 .4381 (3, 10, 8) (3, 8, 10) (3, 9, 8) (4, 7, 11) (3, 10, 8) -.2272 -.2616E-01 .1076 -.7365E-02 -.7305 (3, 11, 9) (3, 10, 9) (4, 12, 9) (3, 9, 8) (4, 8, 11) -.4435E-01 -.7903E-02 -.1246E-01 -.5120E-03 -.3862E-02 (3, 10, 10) (5, 9, 10) (3, 10, 9) (5, 8, 11) (3, 10, 10) -.1883E-02 -.8944E-03 -.8789E-04 (3, 10, 9) (5, 9, 9) (5, 8, 10)

.....LAKE 1 IS DRY.....

AQUIFER HEAD UNDERNEATH BOTTOM OF LAKE IS HIGHER THAN LAKE BOTTOM ELEVATION

LAKE 1 HAS REWET. SET STAGE OF LAKE TO 103.77 FT

SECTIONS OF THE LAKE BOTTOM HAVE BECOME DRY. THE DRY SECTIONS LIE ABOVE THE FOLLOWING 16 AQUIFER CELLS (LAYER, ROW, COLUMN):

 (2, 7, 7)
 (2, 8, 7)
 (2, 9, 7)
 (2, 10, 7)
 (2, 11, 7)

 (2, 7, 8)
 (2, 11, 8)
 (2, 7, 9)
 (2, 11, 9)
 (2, 7, 10)

 (2, 11, 10)
 (2, 7, 11)
 (2, 8, 11)
 (2, 9, 11)
 (2, 10, 11)

 (2, 11, 11)
 (2, 11, 11)

PERIOD 2 TIME STEP 2 TIME STEP LENGTH 1.6334E+01 PERIOD TIME 3.2348E+01 TOTAL SIMULATION TIME 5.0324E+03

HYDROLOGIC BUDGET SUMMARIES FOR SIMULATED LAKES

LAKE STAGE PRECIP EVAP RUNOFF
1 103.77 .00000 .00000 .00000

GROUND WATER SURFACE WATER
LAKE INFLOW OUTFLOW INFLOW OUTFLOW
1 .00000 .00000 .00000

 WATER
 CONNECTED LAKE
 UPDATED
 TIME-STEP
 STAGE
 CHANGE

 LAKE
 USE
 INFLUX
 VOLUME
 SURFACE AREA
 TIME STEP
 CUMULATIVE

 1
 .00000
 .00000
 .15224E+08
 .22500E+07
 -.66309
 -43.556

(Period 2, time step 100 - lake stage has converged to equilibrium, all lake cells contain water)

2 ITERATIONS FOR TIME STEP 100 IN STRESS PERIOD 2

MAXIMUM HEAD CHANGE FOR EACH ITERATION:

HEAD CHANGE HEAD CHANGE HEAD CHANGE HEAD CHANGE LAYER, ROW, COL LAYER, ROW, COL LAYER, ROW, COL LAYER, ROW, COL LAYER, ROW, COL

-.1602E-03 .3897E-04 (2, 11, 7) (2, 11, 13)

0 LAKE CELLS ARE DRY.

PERIOD 2 TIME STEP 100 TIME STEP LENGTH 1.1374E+02 PERIOD TIME 5.0000E+03 TOTAL SIMULATION TIME 1.0000E+04

HYDROLOGIC BUDGET SUMMARIES FOR SIMULATED LAKES

PRECIP LAKE STAGE EVAP RUNOFF 1 148.29 .82461E+07 .73220E+07 .00000

GROUND WATER SURFACE WATER LAKE INFLOW OUTFLOW INFLOW OUTFLOW 1 .19187E+07 .28406E+07 .00000 .00000

TIME-STEP STAGE CHANGE WATER CONNECTED LAKE UPDATED LAKE USE INFLUX VOLUME SURFACE AREA TIME STEP CUMULATIVE .00000 .00000 .28054E+09 .62500E+07 -.15259E-03 8.2868 ______

HEAD	IN	LAYER	5	AΤ	END	OF	TIME	STEP100	IN	STRESS	PERIOD	2

	1	2	3	4	5	6	7	8	9	10
1	160.0	158.9	157.3	155.8	154.2	152.7	151.5	150.8	150.0	149.2
2	160.0	158.6	156.7	155.1	153.4	151.9	150.7	149.9	149.1	148.4
3	160.0	158.4	156.3	154.5	152.8	151.1	150.0	149.2	148.4	147.6
4	160.0	158.3	156.1	154.2	152.4	150.8	149.6	148.8	148.1	147.3
5	160.0	158.2	155.9	154.0	152.2	150.5	149.4	148.6	147.9	147.2
6	160.0	158.2	155.9	153.9	152.1	150.3	149.1	148.5	148.0	147.5
7	160.0	158.2	155.9	153.8	152.0	150.1	148.4	148.3	148.3	148.3
8	160.0	158.2	155.8	153.8	151.9	150.0	148.3	148.3	148.3	148.3
9	160.0	158.2	155.8	153.8	151.9	150.0	148.3	148.3	148.3	148.3
10	160.0	158.2	155.8	153.8	151.9	150.0	148.3	148.3	148.3	148.3
11	160.0	158.2	155.9	153.8	152.0	150.1	148.4	148.3	148.3	148.3
12	160.0	158.2	155.9	153.9	152.1	150.3	149.1	148.5	148.0	147.5
13	160.0	158.2	155.9	154.0	152.2	150.5	149.4	148.6	147.9	147.2
14	160.0	158.3	156.1	154.2	152.4	150.8	149.6	148.8	148.1	147.3
15	160.0	158.4	156.3	154.5	152.8	151.1	150.0	149.2	148.4	147.6
16	160.0	158.6	156.7	155.1	153.4	151.9	150.7	149.9	149.1	148.4
17	160.0	158.9	157.3	155.8	154.2	152.7	151.5	150.8	150.0	149.2
1										

______ 13 15 12 14 16 1 148.5 147.3 145.8 144.2 142.7 141.1 140.0 147.6 146.4 144.9 143.4 141.9 140.6 140.0 3 146.9 145.7 144.2 142.7 141.4 140.3 140.0 146.5 145.4 143.8 142.4 141.1 140.2 140.0 146.5 145.3 143.7 142.3 141.0 140.1 140.0 146.9 145.5 143.8 142.2 141.0 140.1 140.0 148.2 145.9 143.9 142.3 141.0 140.1 140.0 7 148.2 146.0 143.9 142.3 141.0 140.1 140.0 8 148.2 146.0 143.9 142.3 141.0 140.1 140.0 9 148.2 146.0 143.9 142.3 141.0 140.1 140.0 10 148.2 145.9 143.9 142.3 141.0 140.1 140.0 11 12 146.9 145.5 143.8 142.2 141.0 140.1 140.0 13 146.5 145.3 143.7 142.3 141.0 140.1 140.0 14 146.5 145.4 143.8 142.4 141.1 140.2 140.0 15 146.9 145.7 144.2 142.7 141.4 140.3 140.0 16 147.6 146.4 144.9 143.4 141.9 140.6 140.0 17 148.5 147.3 145.8 144.2 142.7 141.1 140.0 1 VOLUMETRIC BUDGET FOR ENTIRE MODEL AT END OF TIME STEP100 IN STRESS PERIOD 2 ______ CUMULATIVE VOLUMES L**3 RATES FOR THIS TIME STEP L**3/T ----------TN: IN: STORAGE = 336612000.0000 STORAGE = .1864 166881.0000 CONSTANT HEAD = ET = CONSTANT HEAD = 7795152000.0000 ET = .0000 .0000 ET = .0000 ET = .0000

RECHARGE = 8705571000.0000 RECHARGE = 1740000.0000

SPECIFIED FLOWS = .0000 SPECIFIED FLOWS = .00000

LAKE SEEPAGE = 82209530.0000 LAKE SEEPAGE = 24975.0200 TOTAL IN = 1931856.0000 TOTAL IN = 16919540000.0000 OUT: OUT: --------9490.9420 23 0000 STORAGE = CONSTANT HEAD = STORAGE = 442690000.0000 CONSTANT HEAD = 40544060.0000 ET = 15726370000.0000 ET = 1905483.0000 RECHARGE = RECHARGE = .0000 .0000 SPECIFIED FLOWS = SPECIFIED FLOWS = .0000 .0000 LAKE SEEPAGE = 709938900.0000 16869.5300 LAKE SEEPAGE = TOTAL OUT = 16919550000.0000 TOTAL OUT = 1931849.0000 IN - OUT = -2048.0000 IN - OUT = 7 0000 PERCENT DISCREPANCY = .00 PERCENT DISCREPANCY = .00 TIME SUMMARY AT END OF TIME STEP100 IN STRESS PERIOD 2 SECONDS MINUTES HOURS DAYS TIME STEP LENGTH 9.82708E+06 1.63785E+05 2729.7 113.74 STRESS PERIOD TIME 4.32002E+08 7.20003E+06 1.20001E+05 5000.0

TOTAL TIME 8.64004E+08 1.44001E+07 2.40001E+05 10000.

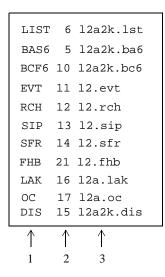
APPENDIX 3

INPUT DATA SETS AND PRINTED RESULTS FOR TEST SIMULATION 2

This simulation demonstrates the capability of MODFLOW with the Lake Package to portray convergence to an equilibrium state in a scenario that includes two lakes with inflowing and outflowing streams, one of which connects the two lakes. The simulation was performed with transient and steady-state calculations. The input items shown below are for the transient calculations. Because the revised Stream Package (SFR1) is only available for MODFLOW2000, the following input items are coded for MODFLOW2000. Conversion to the input items for steady-state calculations is as indicated for the input items in Appendix 1. Selected sections of output data are shown for both simulations.

Listing of Input Items for Test Simulation 2

The input item names and the unit numbers that they are associated with are identified in the namefile, the name of which is entered from the console at execution time. The following namefile data set was used for Test Simulation 2. The three entries on each line are an alpha character identification of the MODFLOW package, the logical unit number for the corresponding input item, and the input item name, and are separated by spaces.



- ← Designates main output file for MODFLOW
- ← Basic input data for MODFLOW
- ← Input for Block-Centered Flow Package
- ← Input for Evapotranspiration Package
- ← Input for Recharge Package
- ← Input parameters for strongly-implicit procedure
- ← Input data for Stream Package
- ← Input data for Flow and Head Boundary Package
- ← Input data for Lake Package
- Output control data specifications
- Input for Discretization Package
- 1 Ftype (that is, the type of file)
- 2 Unit number (arbitrarily selected)
- 3 File name (name chosen to reflect contents of file)

Listing of Input Data for Basic Package

Input for the MODFLOW2000 Basic Package (BAS6) follows the column headings below. The input consists of 149 records (lines). Input for the package is read from the FORTRAN unit number specified in the MAIN program.

Column Numbers

1 2 3 4 5 6 7 8
1234567890123456789012345678901234567890123456789012345678901234567890

	hows o													; begin	n BAS	S Input	
	ests i		acti	on o	f two	o la	kes	and	thre	e sti	ceam	S					; second comment line
	OPTION	NS													;	options line	
	ERNAL				2014		3	IBOU			1						
- 3		-1	-1	-1	-1	-1	-1	-1	-1	-1	-1	-1	-1	-1	-1	-1	
- 3		1	1	1	1	1	1	1	1	1	1	1	1	1	1	-1	
-:	1 1	1	1	1	1	1	1	1	1	1	1	1	1	1	1	-1	
- 3	1 1	1	1	1	1	1	1	1	1	1	1	1	1	1	1	-1	
- 3	1 1	1	1	1	1	1	1	1	1	1	1	1	1	1	1	-1	
- 3	1 1	1	1	1	1	1	1	1	1	1	1	1	1	1	1	-1	
- 3	1 1	1	1	1	1	0	0	0	0	0	1	1	1	1	1	-1	
-:	1 1	1	1	1	1	0	0	0	0	0	1	1	1	1	1	-1	
-:	1 1	1	1	1	1	0	0	0	0	0	1	1	1	1	1	-1	
-:	1 1	1	1	1	1	0	0	0	0	0	1	1	1	1	1	-1	
-:	1 1	1	1	1	1	0	0	0	0	0	1	1	1	1	1	-1	
-:	1 1	1	1	1	1	1	1	1	1	1	1	1	1	1	1	-1	
- 3	1 1	1	1	1	1	1	1	1	1	1	1	1	1	1	1	-1	
- 3	1 1	1	1	1	1	1	1	1	1	1	1	1	1	1	1	-1	
- 3	1 1	1	1	1	1	1	1	1	1	1	1	1	1	1	1	-1	
- 3	1 1	1	1	1	1	1	1	1	1	1	1	1	1	1	1	-1	
- 3	1 1	1	1	1	1	0	0	0	0	0	1	1	1	1	1	-1	
- 3	1 1	1	1	1	1	0	0	0	0	0	1	1	1	1	1	-1	
-:	1 1	1	1	1	1	0	0	0	0	0	1	1	1	1	1	-1	
-:	1 1	1	1	1	1	0	0	0	0	0	1	1	1	1	1	-1	
-:	1 1	1	1	1	1	0	0	0	0	0	1	1	1	1	1	-1	
-:	1 1	1	1	1	1	1	1	1	1	1	1	1	1	1	1	-1	
-:	1 1	1	1	1	1	1	1	1	1	1	1	1	1	1	1	-1	
- 3		1	1	1	1	1	1	1	1	1	1	1	1	1	1	-1	
-:	1 1	1	1	1	1	1	1	1	1	1	1	1	1	1	1	-1	
-:	1 1	1	1	1	1	1	1	1	1	1	1	1	1	1	1	-1	
-:	1 -1	-1	-1	-1	-1	-1	-1	-1	-1	-1	-1	-1	-1	-1	-1	-1	
INT	ERNAL				2014		3	IBOU		ayer	2						
- 3		-1	-1	-1	-1	-1	-1	-1	-1	-1	-1	-1	-1	-1	-1	-1	
- 3	1 1	1	1	1	1	1	1	1	1	1	1	1	1	1	1	-1	
- 3		1	1	1	1	1	1	1	1	1	1	1	1	1	1	-1	
- 3	1 1	1	1	1	1	1	1	1	1	1	1	1	1	1	1	-1	
- 3	1 1	1	1	1	1	1	1	1	1	1	1	1	1	1	1	-1	
- 3	1 1	1	1	1	1	1	1	1	1	1	1	1	1	1	1	-1	
-3		1	1	1	1	1	1	1	1	1	1	1	1	1	1	-1	
-:		1	1	1	1	1	0	0	0	1	1	1	1	1	1	-1	
-:		1	1	1	1	1	0	0	0	1	1	1	1	1	1	-1	
- 3		1	1	1	1	1	0	0	0	1	1	1	1	1	1	-1	
-		1	1	1	1	1	1	1	1	1	1	1	1	1	1	-1	
-		1	1	1	1	1	1	1	1	1	1	1	1	1	1	-1	
-:		1	1	1	1	1	1	1	1	1	1	1	1	1	1	-1	
-		1	1	1	1	1	1	1	1	1	1	1	1	1	1	-1	
-		1	1	1	1	1	1	1	1	1	1	1	1	1	1	-1	
- ;		1	1	1	1	1	1	1	1	1	1	1	1	1	1	-1	
-			1	1	1	1	1	1	1	1	1	1	1	1	1	-1	

-1	1	1	1	1	1	1	0	0	0	1	1	1	1	1	1	-1
-1	1	1	1	1	1	1	0	0	0	1	1	1	1	1	1	-1
-1	1	1	1	1	1	1	0	0	0	1	1	1	1	1	1	-1
-1	1	1	1	1	1	1	1	1	1	1	1	1	1	1	1	-1
-1	1	1	1	1	1	1	1	1	1	1	1	1	1	1	1	-1
-1	1	1	1	1	1	1	1	1	1	1	1	1	1	1	1	-1
-1	1	1	1	1	1	1	1	1	1	1	1	1	1	1	1	-1
-1	1	1	1	1	1	1	1	1	1	1	1	1	1	1	1	-1
-1																
-1	1	1	1	1	1	1	1	1	1	1	1	1	1	1	1	-1
-1	-1	-1	-1	-1	-1	-1	-1	-1	-1	-1	-1	-1	-1	-1	-1	-1
		-т	_ T									-т	_ T	_ T	_ T	-т
INTER	NAL			1 (2014))	3	IBOU	ND l	ayer	3					
-1	-1	-1	-1	-1	-1	-1	-1	-1	-1	-1	-1	-1	-1	-1	-1	-1
-1	1	1	1	1	1	1	1	1	1	1	1	1	1	1	1	-1
-1	1	1	1	1	1	1	1	1	1	1	1	1	1	1	1	-1
-1	1	1	1	1	1	1	1	1	1	1	1	1	1	1	1	-1
-1	1	1	1	1	1	1	1	1	1	1	1	1	1	1	1	-1
-1	1	1	1	1	1	1	1	1	1	1	1	1	1	1	1	-1
-1	1	1	1	1	1	1	1	1	1	1	1	1	1	1	1	-1
-1	1	1	1	1	1	1	1	1	1	1	1	1	1	1	1	-1
-1	1	1	1	1	1	1	1	1	1	1	1	1	1	1	1	-1
	1	-1														
-1	1	1	1	1	1	1	1	1	1	1	1	1	1	1	1	-1
-1	1	1	1	1	1	1	1	1	1	1	1	1	1	1	1	-1
-1	1	1	1	1	1	1	1	1	1	1	1	1	1	1	1	-1
-1	1	1	1	1	1	1	1	1	1	1	1	1	1	1	1	-1
-1	1	1	1	1	1	1	1	1	1	1	1	1	1	1	1	-1
-1	1	1	1	1	1	1	1	1	1	1	1	1	1	1	1	-1
-1	1	1	1	1	1	1	1	1	1	1	1	1	1	1	1	-1
-1	1	1	1	1	1	1	1	1	1	1	1	1	1	1	1	-1
-1	1	1	1	1	1	1	1	1	1	1	1	1	1	1	1	-1
-1	1	1	1	1	1	1	1	1	1	1	1	1	1	1	1	-1
-1	1	1	1	1	1	1	1	1	1	1	1	1	1	1	1	-1
-1	1	1	1	1	1	1	1	1	1	1	1	1	1	1	1	-1
-1	1	1	1	1	1	1	1	1	1	1	1	1	1	1	1	-1
-1	1	1	1	1	1	1	1	1	1	1	1	1	1	1	1	-1
-1	1	1	1	1	1	1	1	1	1	1	1	1	1	1	1	-1
-1	1	1	1	1	1	1	1	1	1	1	1	1	1	1	1	
-1				Τ.												-1
-1	1	1	1	1	1	1	1	1	1	1	1	1	1	1	1	-1
-1	-1	-1	-1	-1	-1	-1	-1	-1	-1	-1	-1	-1	-1	-1	-1	-1
		-т	_ T									_ T	_ T	_ T	- T	- T
INTER	NAL			1 (2014))	3	IBOU	ND 1	ayer	4					
-1	-1	-1	-1	-1	-1	-1	-1	-1	-1	-1	-1	-1	-1	-1	-1	-1
-1	1	1	1	1	1	1	1	1	1	1	1	1	1	1	1	-1
-1	1	1	1	1	1	1	1	1	1	1	1	1	1	1	1	-1
-1	1	1	1	1	1	1	1	1	1	1	1	1	1	1	1	-1
-1	1	1	1	1	1	1	1	1	1	1	1	1	1	1	1	-1
-1	1	1	1	1	1	1	1	1	1	1	1	1	1	1	1	-1
-1	1	1	1	1	1	1	1	1	1	1	1	1	1	1	1	-1
-1	1	1	1	1	1	1	1	1	1	1	1	1	1	1	1	-1
-1	1	1	1	1	1	1	1	1	1	1	1	1	1	1	1	-1
-1	1	1	1	1	1	1	1	1	1	1	1	1	1	1	1	-1
-1	1	1	1	1	1	1	1	1	1	1	1	1	1	1	1	-1
-1	1	1	1	1	1	1	1	1	1	1	1	1	1	1	1	-1
			1	1	1	1	1		1	1	1		1	1		
-1	1	1						1				1			1	-1
-1	1	1	1	1	1	1	1	1	1	1	1	1	1	1	1	-1
-1	1	1	1	1	1	1	1	1	1	1	1	1	1	1	1	-1
-1	1	1	1	1	1	1	1	1	1	1	1	1	1	1	1	-1
-1	1	1	1	1	1	1	1	1	1	1	1	1	1	1	1	-1
-1	1	1	1	1	1	1	1	1	1	1	1	1	1	1	1	-1
-1	1	1	1	1	1	1	1	1	1	1	1	1	1	1	1	-1
-1	1	1	1	1	1	1	1	1	1	1	1	1	1	1	1	-1
-1	1	1	1	1	1	1	1	1	1	1	1	1	1	1	1	-1

```
-1
      1
          1
                   1
                           1
                               1
                                   1
                                       1
                                           1
                                                   1
                                                       1
                                                               1
                                                                  -1
                                                                  -1
  -1
       1
          1
              1
                   1
                       1
                           1
                               1
                                   1
                                       1
                                           1
                                               1
                                                   1
                                                       1
                                                           1
                                                               1
  -1
       1
          1
              1
                   1
                       1
                           1
                               1
                                   1
                                       1
                                           1
                                               1
                                                   1
                                                       1
                                                           1
                                                               1
                                                                  -1
      1
              1
                   1
                           1
                               1
                                   1
                                       1
                                               1
                                                   1
                                                               1
  -1
          1
                       1
                                           1
                                                       1
                                                                  -1
  -1
      1
          1
              1
                   1
                       1
                           1
                               1
                                   1
                                       1
                                           1
                                               1
                                                   1
                                                       1
                                                           1
                                                               1
                                                                  -1
 -1
                      -1
                             -1
                                          -1
     -1
              -1
                          -1
                                 -1
                                      -1
                                              -1
                                                  -1
                                                      -1
                                                          -1
                                                                  -1
         -1
                 -1
                                                              -1
INTERNAL
                  1 (2014)
                              3
                                 IBOUND layer
                                                5
 -1
     -1
          -1
              -1
                 -1
                      -1
                          -1
                              -1
                                  -1
                                      -1
                                          -1
                                              -1
                                                  -1
                                                      -1
                                                          -1
                                                              -1
                                                                  -1
                           1
 -1
      1
          1
              1
                   1
                       1
                               1
                                   1
                                       1
                                           1
                                               1
                                                   1
                                                       1
                                                           1
                                                               1
                                                                  -1
 -1
              1
                       1
                           1
                                   1
                                       1
                                               1
                                                   1
                                                           1
                                                               1
                                                                  -1
      1
          1
                   1
                               1
                                           1
                                                       1
 -1
                                                                  -1
      1
          1
              1
                   1
                       1
                           1
                               1
                                   1
                                       1
                                           1
                                               1
                                                   1
                                                       1
                                                           1
                                                               1
                                                                  -1
 -1
      1
          1
              1
                   1
                       1
                           1
                               1
                                   1
                                       1
                                           1
                                               1
                                                   1
                                                       1
                                                           1
                                                               1
  -1
      1
          1
              1
                   1
                       1
                           1
                               1
                                   1
                                       1
                                           1
                                               1
                                                   1
                                                       1
                                                           1
                                                               1
                                                                  -1
              1
                   1
                          1
 -1
      1
          1
                       1
                               1
                                   1
                                       1
                                           1
                                               1
                                                   1
                                                       1
                                                           1
                                                               1
                                                                  -1
 -1
      1
          1
              1
                  1
                       1
                          1
                               1
                                   1
                                       1
                                           1
                                               1
                                                   1
                                                       1
                                                           1
                                                               1
                                                                  -1
                          1
                                       1
 -1
      1
              1
                  1
                              1
                                   1
                                               1
                                                   1
                                                           1
                                                               1 -1
          1
                      1
                                           1
                                                       1
                          1
 -1
      1
          1
              1
                  1
                      1
                              1
                                   1
                                      1
                                          1
                                               1
                                                   1
                                                       1
                                                           1
                                                               1 -1
 -1
      1
             1
                   1
                      1
                         1
                                   1
                                      1 1
                                                  1
                                                              1 -1
 -1
      1
          1
             1
                  1
                      1
                         1 1
                                   1
                                      1 1
                                               1
                                                  1
                                                           1
                                                              1 -1
 -1
      1
          1
              1
                  1
                      1
                         1
                              1
                                   1
                                      1
                                          1
                                               1
                                                  1 1
                                                           1
                                                              1 -1
 -1
      1
          1
              1
                  1
                      1
                          1
                              1
                                   1
                                       1
                                           1
                                               1
                                                   1
                                                       1
                                                           1
                                                               1 -1
  -1
      1
          1
              1
                   1
                       1
                          1
                               1
                                   1
                                       1
                                           1
                                               1
                                                   1
                                                       1
                                                           1
                                                               1
                                                                 -1
  -1
      1
          1
              1
                   1
                       1
                          1
                               1
                                   1
                                       1
                                           1
                                               1
                                                   1
                                                       1
                                                           1
                                                               1
                                                                  -1
  -1
      1
          1
              1
                   1
                       1
                          1
                               1
                                   1
                                       1
                                           1
                                               1
                                                   1
                                                       1
                                                           1
                                                               1
                                                                  -1
 -1
      1
          1
              1
                  1
                       1
                          1
                              1
                                   1
                                       1
                                           1
                                               1
                                                   1
                                                       1
                                                           1
                                                              1
                                                                  -1
 _1
      1
              1
                  1
                          1
                                   1
                                      1
                                                           1
          1
                       1
                              1
                                           1
                                               1
                                                   1
                                                       1
                                                              1 -1
 -1
      1
             1
                  1
                         1
                                   1
         1
                      1
                              1
                                      1
                                           1
                                               1
                                                  1
                                                       1
                                                           1
                                                              1 -1
 -1
      1
             1
                   1
                         1
                                                              1 -1
 -1 1
          1
              1
                   1
                      1
                         1
                              1
                                   1
                                       1
                                               1
                                                 1
                                                       1
                                                           1
                                                              1 -1
                                           1
 -1
      1
              1
                          1
                                                     1
                                                              1 -1
          1
                   1
                      1
                              1
                                   1
                                       1
                                           1
                                               1
                                                  1
                                                           1
                                                                 -1
 -1
              1
      1
          1
                   1
                          1
                                   1
                                       1
                                               1
                                                   1
                                                       1
                                                           1
                                                               1
                       1
                               1
                                           1
 -1
              1
                                   1
                                                                  -1
      1
          1
                   1
                       1
                          1
                               1
                                       1
                                           1
                                               1
                                                   1
                                                       1
                                                           1
                                                               1
 -1
      1
          1
              1
                   1
                       1
                           1
                               1
                                   1
                                       1
                                               1
                                                   1
                                                       1
                                                           1
                                                               1
                                                                  -1
         -1 -1
  -1
     -1
  -999.00 HNOFLO
CONSTANT 1.150000E+02 Initial Head layer
                                              1
CONSTANT
          1.150000E+02 Initial Head layer
          1.150000E+02 Initial Head layer
CONSTANT
          1.150000E+02 Initial Head layer
CONSTANT
CONSTANT 1.150000E+02 Initial Head layer
```

Listing of Input Data for Block-Centered Flow Package

Input for the MODFLOW2000 Block-Centered Flow Package (BCF6) follows the column headings below. The input consists of 161 records (lines). Input for the package is read from FORTRAN unit number 10, as specified in the namefile.

```
Column Numbers
           2
                              5
                                    6
0 0.00E+00
                  1 1.00E+00
                              1
                                    0 ;options
1 3 3 3 3
                                            ; LAYCON
CONSTANT
      1.000000E+00 TRPY
CONSTANT
      2.000000E-01
               SF1 layer
      3.000000E+01
               HY layer
CONSTANT
CONSTANT
```

```
INTERNAL -2.000000E-01 (20F4.0)
  0 WETDRY layer
CONSTANT
3.000000E-04 SF1 layer
  2
CONSTANT
3.000000E+01 HY layer
CONSTANT
2.000000E-01 SF2 layer
CONSTANT
  2
INTERNAL -2.000000E-01 (20F4.0)
  0 WETDRY layer
```

```
CONSTANT
 3.000000E-04 SF1 layer
   3
CONSTANT
 3.000000E+01 HY layer
CONSTANT
 3.000000E+00 VCONT layer
 2.000000E-01 SF2 layer
CONSTANT
   3
INTERNAL -2.000000E-01 (20F4.0)
   0 WETDRY layer
CONSTANT
 3.000000E-04 SF1 layer
CONSTANT
 3.000000E+01 HY layer
 CONSTANT
 2.000000E-01 SF2 layer
CONSTANT
INTERNAL -2.000000E-01 (20F4.0)
   0 WETDRY layer
```

```
3.000000E-04 SF1 layer
CONSTANT
 5
3.000000E+01 HY layer
CONSTANT
CONSTANT
2.000000E-01 SF2 layer
 5
INTERNAL -2.000000E-01 (20F4.0)
 0 WETDRY layer
```

Listing of Input Data for Discretization Package

Input for the MODFLOW2000 Discretization Package (DIS) follows the column headings below. The input consists of 16 records (lines). Input for the package is read from FORTRAN unit number 15, as specified in the namefile.

```
Column Numbers
         1
                   2
                             3
                                       4
                                                 5
                                                            6
12345678901234567890123456789012345678901234567890123456789012345678901234567890
    5
        27
                               NLAY, NROW, NCOL, NPER, ITMUNI, LENUNI
0 0 0 0 0
INTERNAL
           1.000000E+00 (10F8.0)
                                    0 DELR
 2.5E+02 1.0E+03 1.0E+03 1.0E+03 1.0E+03 1.0E+03 5.0E+02 5.0E+02 5.0E+02 5.0E+02
5.0E+02 1.0E+03 1.0E+03 1.0E+03 1.0E+03 1.0E+03 2.5E+02
INTERNAL
           1.000000E+00 (10F8.0)
                                    0 DELC
 2.5E+02 1.0E+03 1.0E+03 1.0E+03 1.0E+03 1.0E+03 5.0E+02 5.0E+02 5.0E+02 5.0E+02
5.0E+02 1.0E+03 1.0E+03 1.0E+03 1.0E+03 1.0E+03 5.0E+02 5.0E+02 5.0E+02 5.0E+02
5.0E+02 1.0E+03 1.0E+03 1.0E+03 1.0E+03 1.0E+03 2.5E+02
CONSTANT
           2.000000E+02 TOP of system
           1.070000E+02 Layer BOTM layer
CONSTANT
CONSTANT
           9.700000E+01 Layer BOTM layer
           8.700000E+01 Layer BOTM layer
                                            3
CONSTANT
CONSTANT
          7.700000E+01 Layer BOTM layer
                                            4
           6.700000E+01 Layer BOTM layer
CONSTANT
1.500E+03
                 200 1.005E+00 TR PERLEN, NSTP, TSMULT, Ss/tr
```

Listing of Input Data for Evapotranspiration Package

96

Input for the Evapotranspiration Package (EVT) follows the column headings below. The input consists of 32 records (lines). Input for the package is read from FORTRAN unit number 11, as specified in the namefile.

Column Numbers

```
3
                                                         6
                                                                             8
                                                                                                10
                                                                                                         11
1
                  0
                                                         ; EVT input - NEVTOP, IEVTCB
                  1
                                                         ; input options INSURF,INEVTR,INEXDP,INIEVT
        1
                                                         ; ET surface
       11
                1.0(19F6.1)
                                               8
 160.0 159.0 157.4 155.9 154.3 152.7 151.6 150.8 150.0 149.2 148.4 147.3 145.7 144.1 142.6 141.0 140.0
160.0 159.0 157.4 155.9 154.3 152.7 151.6 150.8 150.0 149.2 148.4 147.3 145.7 144.1 142.6 141.0 140.0
 160.0 159.0 157.4 155.9 154.3 152.7 151.6 150.8 150.0 149.2 148.4 147.3 145.7 144.1 142.6 141.0 140.0
160.0 159.0 157.4 155.9 154.3 152.7 151.6 150.8 150.0 149.2 148.4 147.3 145.7 144.1 142.6 141.0 140.0
160.0 159.0 157.4 155.9 154.3 152.7 151.6 150.8 150.0 149.2 148.4 147.3 145.7 144.1 142.6 141.0 140.0
160.0 159.0 157.4 155.9 154.3 152.7 151.6 150.8 150.0 149.2 148.4 147.3 145.7 144.1 142.6 141.0 140.0
160.0 159.0 157.4 155.9 154.3 152.7 105.0 105.0 105.0 105.0 105.0 147.3 145.7 144.1 142.6 141.0 140.0
160.0 159.0 157.4 155.9 154.3 152.7 105.0 95.0 95.0 95.0 105.0 147.3 145.7 144.1 142.6 141.0 140.0
160.0 159.0 157.4 155.9 154.3 152.7 105.0 95.0 95.0 95.0 105.0 147.3 145.7 144.1 142.6 141.0 140.0
 160.0 159.0 157.4 155.9 154.3 152.7 105.0 95.0 95.0 95.0 105.0 147.3 145.7 144.1 142.6 141.0 140.0
160.0 159.0 157.4 155.9 154.3 152.7 105.0 105.0 105.0 105.0 105.0 147.3 145.7 144.1 142.6 141.0 140.0
 160.0 159.0 157.4 155.9 154.3 152.7 151.6 150.8 150.0 149.2 148.4 147.3 145.7 144.1 142.6 141.0 140.0
160.0 159.0 157.4 155.9 154.3 152.7 151.6 150.8 150.0 149.2 148.4 147.3 145.7 144.1 142.6 141.0 140.0
160.0 159.0 157.4 155.9 154.3 152.7 151.6 150.8 150.0 149.2 148.4 147.3 145.7 144.1 142.6 141.0 140.0
 160.0 159.0 157.4 155.9 154.3 152.7 151.6 150.8 150.0 149.2 148.4 147.3 145.7 144.1 142.6 141.0 140.0
160.0 159.0 157.4 155.9 154.3 152.7 151.6 150.8 150.0 149.2 148.4 147.3 145.7 144.1 142.6 141.0 140.0
 160.0 159.0 157.4 155.9 154.3 152.7 105.0 105.0 105.0 105.0 105.0 147.3 145.7 144.1 142.6 141.0 140.0
160.0 159.0 157.4 155.9 154.3 152.7 105.0 95.0 95.0 95.0 105.0 147.3 145.7 144.1 142.6 141.0 140.0
160.0\ 159.0\ 157.4\ 155.9\ 154.3\ 152.7\ 105.0\ 95.0\ 85.0\ 95.0\ 105.0\ 147.3\ 145.7\ 144.1\ 142.6\ 141.0\ 140.0
160.0\ 159.0\ 157.4\ 155.9\ 154.3\ 152.7\ 105.0\ 95.0\ 95.0\ 95.0\ 105.0\ 147.3\ 145.7\ 144.1\ 142.6\ 141.0\ 140.0
160.0\ 159.0\ 157.4\ 155.9\ 154.3\ 152.7\ 105.0\ 105.0\ 105.0\ 105.0\ 105.0\ 147.3\ 145.7\ 144.1\ 142.6\ 141.0\ 140.0
```

```
160.0 159.0 157.4 155.9 154.3 152.7 151.6 150.8 150.0 149.2 148.4 147.3 145.7 144.1 142.6 141.0 140.0 160.0 159.0 157.4 155.9 154.3 152.7 151.6 150.8 150.0 149.2 148.4 147.3 145.7 144.1 142.6 141.0 140.0 160.0 159.0 157.4 155.9 154.3 152.7 151.6 150.8 150.0 149.2 148.4 147.3 145.7 144.1 142.6 141.0 140.0 160.0 159.0 157.4 155.9 154.3 152.7 151.6 150.8 150.0 149.2 148.4 147.3 145.7 144.1 142.6 141.0 140.0 160.0 159.0 157.4 155.9 154.3 152.7 151.6 150.8 150.0 149.2 148.4 147.3 145.7 144.1 142.6 141.0 140.0 160.0 159.0 157.4 155.9 154.3 152.7 151.6 150.8 150.0 149.2 148.4 147.3 145.7 144.1 142.6 141.0 140.0 160.0 159.0 157.4 155.9 154.3 152.7 151.6 150.8 150.0 149.2 148.4 147.3 145.7 144.1 142.6 141.0 140.0 160.0 159.0 157.4 155.9 154.3 152.7 151.6 150.8 150.0 149.2 148.4 147.3 145.7 144.1 142.6 141.0 140.0 160.0 159.0 157.4 155.9 154.3 152.7 151.6 150.8 150.0 149.2 148.4 147.3 145.7 144.1 142.6 141.0 140.0 160.0 159.0 157.4 155.9 154.3 152.7 151.6 150.8 150.0 149.2 148.4 147.3 145.7 144.1 142.6 141.0 140.0 160.0 159.0 157.4 155.9 154.3 152.7 151.6 150.8 150.0 149.2 148.4 147.3 145.7 144.1 142.6 141.0 140.0 160.0 159.0 157.4 155.9 154.3 152.7 151.6 150.8 150.0 149.2 148.4 147.3 145.7 144.1 142.6 141.0 140.0 160.0 159.0 157.4 155.9 154.3 152.7 151.6 150.8 150.0 149.2 148.4 147.3 145.7 144.1 142.6 141.0 140.0 160.0 159.0 159.0 159.0 159.0 159.0 159.0 159.0 159.0 159.0 159.0 159.0 159.0 159.0 159.0 159.0 159.0 159.0 159.0 159.0 159.0 159.0 159.0 159.0 159.0 159.0 159.0 159.0 159.0 159.0 159.0 159.0 159.0 159.0 159.0 159.0 159.0 159.0 159.0 159.0 159.0 159.0 159.0 159.0 159.0 159.0 159.0 159.0 159.0 159.0 159.0 159.0 159.0 159.0 159.0 159.0 159.0 159.0 159.0 159.0 159.0 159.0 159.0 159.0 159.0 159.0 159.0 159.0 159.0 159.0 159.0 159.0 159.0 159.0 159.0 159.0 159.0 159.0 159.0 159.0 159.0 159.0 159.0 159.0 159.0 159.0 159.0 159.0 159.0 159.0 159.0 159.0 159.0 159.0 159.0 159.0 159.0 159.0 159.0 159.0 159.0 159.0 159.0 159.0 159.0 159.0 159.0 159.0 159.0 159.0 159.0 159.0 159.0 159.0 159.0 159.0 159.0 159.0 159.0 159.0
```

Listing of Input Data for Recharge Package

Input for the Recharge Package (RCH) follows the column headings below. The input consists of 3 records (lines). Input for the package is read from FORTRAN unit number 12, as specified in the namefile.

			Colum	nn Numbers			
1	2	3	4	5	6	7	8
123456789012	345678901234	56789012345	5678901234	56789012345	678901234	5678901234	567890
3	0				; RCH	input - NRCH	OP,IRCHCB
1	0				; input	options INRE	CH,INIRCH
0	0.0116				; recha	rge rate	

Listing of Input Data for Strongly-Implicit Procedure Package

Input for the Strongly-Implicit Procedure Package (SIP) follows the column headings below. The input consists of 2 records (lines). Input for the package is read from FORTRAN unit number 13, as specified in the namefile

			Colum	n Numbers			
1	2	3	4	5	6	7	8
123456789012	345678901234	5678901234	5678901234	5678901234	5678901234	5678901234	567890
500	5				; SIP input	- MXITER,NI	PARM
0.0	0.0001	1	0.0	1	; SIP paran	neter specificat	ions
						•	

Listing of Input Data for the Flow and Head Boundary Package

Input for the Flow and Head Boundary Package (FHB) follows the column headings below. The input consists of 424 records (lines). Input for the package is read from FORTRAN unit number 21, as specified in the namefile. The fourth data column is not used by MODFLOW but may be used by MOC3D.

		Numbers	Column				
7 8	6	5	4		3	2	1
5678901234567890	789012345	7890123450	89012345	345678	456789012	4567890123	1567890123
0 ; FHB input	0	0	0		420	0	1
nulation times for input	; sim				1	1.0	21
							0.0
oundary head values	; bo				1	1.0	21
)	160.	64	1	1	1
)	160.	64	1	2	1
)	160.	64	1	3	1
)	160.	64	1	4	1

(262 records have been omitted assigning heads in all layers on the west and east boundaries to 160 and 140 feet, respectively.)

```
5
                               17
                                       64
                                              140.00
                    2.4
          5
                    25
                               17
                                       64
                                              140.00
                                              140.00
          5
                    26
                               17
                                       64
          5
                    27
                               17
                                       64
                                              140.00
                                 2
                                       64
                                              158.85
          1
                     1
                                 3
                                       64
                                              157.31
                     1
          1
                     1
                                 4
                                       64
                                              155.77
                                 5
          1
                     1
                                       64
                                              154.23
(142 records have been omitted assigning specified heads across the northern and southern
boundaries in all layers by linear interpolation between 160 and 140 feet.)
                    17
                               13
                                       64
                                              145.77
          5
                    17
                                       64
                                              144.23
                               14
          5
                               15
                                       64
                    17
                                              142.69
          5
                    17
                               16
                                       64
                                              141.15
```

Listing of Input Data for the Stream Package

98

Input for the Streamflow Routing Package (SFR) is entered in free format. There is no provision for input in fixed-field format. The input consists of 33 records (lines). Input for the package is read from FORTRAN unit number 14, as specified in the namefile.

```
; SFR options
22,3,0,0,128390.4,.0001,-1,0
                                          ; segment and reach identification and reach length
1,2,5,1,1,1000.
1,3,5,1,2,1000.
1,4,5,1,3,1000.
1,4,6,1,4,1000.
1,4,7,1,5,500.
1,4,8,1,6,750.
1,5,8,1,7,1000.
1,6,8,1,8,1000.
1,12,9,2,1,1000.
1,13,9,2,2,1000.
1,14,9,2,3,559.
1,14,10,2,4,559.
1,15,10,2,5,1000.
1,16,10,2,6,1000.
1,22,10,3,1,1000.
1,23,10,3,2,750.
1,23,11,3,3,500.
1,23,12,3,4,1000.
1,23,13,3,5,1000.
1,23,14,3,6,1000.
1,23,15,3,7,1000.
1,23,16,3,8,1000.
                                                          ; stream data read and print flags
3,0,0
  1 -1 0
                   691200. 0.
                                          0.
                                                 0.05
                                                          ; flow and environmental data for segment 1
                                                          ; upstream stream channel information for segment 1
0.50,0.5,124.5,5.
                                                         ; downstream stream channel information for segment 1
0.50,0.5,116.5,5.
                          0.0.
                                          0.
                                                 0.05
                                                          ;flow and environmental data for segment 2
2 \quad 1 \quad -2 \quad -1
                                   0.
0.50,0.5,114.85,5.
                                                           upstream stream channel information for segment 2
                                                         ; downstream stream channel information for segment 2
0.50,0.5,110.65,5.
  1
        0 - 2
                          0.0.
                                   0.
                                          0.
                                                 0.05
                                                          ;flow and environmental data for segment 3
0.50,0.5,109.4286,5.
                                                          ; upstream stream channel information for segment 3
                                                         ; downstream stream channel information for segment 3
0.50,0.5,102.5714,5.
```

Documentation of a Computer Program to Simulate Lake-Aquifer Interaction Using the MODFLOW Ground-Water Flow Model and the MOC3D Solute-Transport Model

Listing of Input Data for the Lake Package

Input for the Lake Package (LAK) follows the column headings below. The input consists of 72 records (lines). Input for the package is read from FORTRAN unit number 16, as specified in the namefile.

	Column Numbers											
1	2	3	4	5	6	7	8					
123456789012345	678901234	56789012345	6789012345	5678901234	56789012345	6789012345	67890					

	13	2 .00 0.0 0.0				0											; LAK input - NLAKES,ILKCF ; THETA ; initial stage, lake 1 ; initial stage, lake 2
		1				0			0								; input/output options
		16					413									3	; lake position array, layer 1
0	0	0	0	0	0	0	0	0	0	0	0	0	0	0	0	0	
0	0	0	0	0	0	0	0	0	0	0	0	0	0	0	0	0	
0	0	0	0	0	0	0	0	0	0	0	0	0	0	0	0	0	
0	0	0	0	0	0	0	0	0	0	0	0	0	0	0	0	0	
0	0	0	0	0	0	0	0	0	0	0	0	0	0	0	0	0	
0	0	0	0	0	0	0	0	0	0	0	0	0	0	0	0	0	
0	0	0	0	0	0	1 1	1 1	1 1	1 1	1	0	0	0	0	0	0	
0	0	0	0	0	0	1	1	1	1	1 1	0	0	0	0	0	0	
0	0	0	0	0	0	1	1	1	1	1	0	0	0	0	0	0	
0	0	0	0	0	0	1	1	1	1	1	0	0	0	0	0	0	
0	0	0	0	0	0	0	0	0	0	0	0	0	0	0	0	0	
0	0	0	0	0	0	0	0	0	0	0	0	0	0	0	0	0	
0	0	0	0	0	0	0	0	0	0	0	0	0	0	0	0	0	
0	0	0	0	0	0	0	0	0	0	0	0	0	0	0	0	0	
0	0	0	0	0	0	0	0	0	0	0	0	0	0	0	0	0	
C	0	0	0	0	0	2	2	2	2	2	0	0	0	0	0	0	
C	0	0	0	0	0	2	2	2	2	2	0	0	0	0	0	0	
)	0	0	0	0	0	2	2	2	2	2	0	0	0	0	0	0	
)	0	0	0	0	0	2	2	2	2	2	0	0	0	0	0	0	
0	0	0	0	0	0	2	2	2	2	2	0	0	0	0	0	0	
0	0	0	0	0	0	0	0	0	0	0	0	0	0	0	0	0	
0 0	0	0	0	0	0	0	0	0	0	0	0	0	0	0	0	0	
0	0	0	0	0	0	0	0	0	0	0	0	0	0	0	0	0	
0	0	0	0	0	0	0	0	0	0	0	0	0	0	0	0	0	
0	0	0	0	0	0	0	0	0	0	0	0	0	0	0	0	0	
•	ŭ	16	Ū	ŭ			413		ŭ		ŭ	ŭ	ŭ	Ū	ŭ	3	; lake position array, layer 2
)	0	0	0	0	0	0	0	0	0	0	0	0	0	0	0	0	
С	0	0	0	0	0	0	0	0	0	0	0	0	0	0	0	0	
0	0	0	0	0	0	0	0	0	0	0	0	0	0	0	0	0	
0	0	0	0	0	0	0	0	0	0	0	0	0	0	0	0	0	
)	0	0	0	0	0	0	0	0	0	0	0	0	0	0	0	0	
)	0	0	0	0	0	0	0	0	0	0	0	0	0	0	0	0	
)	0	0	0	0	0	0	0	0	0	0	0	0	0	0	0	0	
0	0	0	0	0	0	0	1	1	1	0	0	0	0	0	0	0	
0	0	0	0	0	0	0	1	1	1	0	0	0	0	0	0	0	
0	0	0	0	0	0	0	1 0	1 0	1 0	0	0	0	0	0	0	0	
0	0	0	0	0	0	0	0	0	0	0	0	0	0	0	0	0	
0	0	0	0	0	0	0	0	0	0	0	0	0	0	0	0	0	
0	0	0	0	0	0	0	0	0	0	0	0	0	0	0	0	0	
0	0	0	0	0	0	0	0	0	0	0	0	0	0	0	0	0	
0	0	0	0	0	0	0	0	0	0	0	0	0	0	0	0	0	
0	0	0	0	0	0	0	0	0	0	0	0	0	0	0	0	0	
0	0	0	0	0	0	0	2	2	2	0	0	0	0	0	0	0	
0	0	0	0	0	0	0	2	2	2	0	0	0	0	0	0	0	

0)	0	0	0	0	0	0	2	2	2	0	0	0	0	0	0	0	
0)	0	0	0	0	0	0	0	0	0	0	0	0	0	0	0	0	
0)	0	0	0	0	0	0	0	0	0	0	0	0	0	0	0	0	
0)	0	0	0	0	0	0	0	0	0	0	0	0	0	0	0	0	
0)	0	0	0	0	0	0	0	0	0	0	0	0	0	0	0	0	
0)	0	0	0	0	0	0	0	0	0	0	0	0	0	0	0	0	
0)	0	0	0	0	0	0	0	0	0	0	0	0	0	0	0	0	
0)	0	0	0	0	0	0	0	0	0	0	0	0	0	0	0	0	
			0				0											; lake position array, layer 3
			0				0											; lake position array, layer 4
			0				0											; lake position array, layer 5
			0			0.1	0											; lakebed leakance array, layer 1
			0			0.1	0											; lakebed leakance array, layer 2
			0			0.1	0											; lakebed leakance array, layer 3
			0			0.1	0											; lakebed leakance array, layer 4
			0			0.1	0											; lakebed leakance array, layer 5
	0																	; number of coalescing lake systems
	0	.0	116		0.	010	3		0	.0			0.0				; 1	recharge,ET,runoff,withdrawal rates, lake 1
	0	.0	116		0.	010	3		0	.0			0.0				; 1	recharge,ET,runoff,withdrawal rates, lake 2

Listing of Input Data for the Output-Control Package

Input for the Output-Control Package (OC) follows the column headings below. The input consists of 481 records (lines). Input for the package is read from FORTRAN unit number 17, as specified in the namefile.

1	2	3	4	Tullii i	Numbers 5	6	7	8
.2345678901234			_	224565			•	_
.2343076901234	100/090123	343076901234	30/0901.	234307	090123430	0/0901234	30/0901234	307090
-14	9	18	19		; formatti	ng and file un	it options	
0	0	0	1	1	; output o	ptions, time s	tep 1	
0	0	0	0				file options, tir	ne step
0	0	0	1	2	; time ste	p 2		
0	0	0	0					
0	0	0	1	3	; time ste	p 3		
0	0	0	0					
0	0	0	1	4	; time ste	p 4		
0	0	0	0					
0	0	0	1	5	; time ste	p 5		
0	0	0	0					
0	0	0	1	6	; time ste	р б		
0	0	0	0					
0	0	0	1	7	; time ste	p 7		
0	0	0	0					
0	0	0	1	8	; time ste	p 8		
0	0	0	0					
0	0	0	1	9	; time ste	p 9		
0	0	0	0					
1	1	1	1	10	; time ste	p 10		
0	0	0	0					
0	0	0	0					
0	0	0	0					
0	0	0	0					
1	0	0	0					
The previous	24 lines	are repeated	d 19 mo	re tim	nes.)			

100 Documentation of a Computer Program to Simulate Lake-Aquifer Interaction Using the MODFLOW Ground-Water Flow Model and the MOC3D Solute-Transport Model

Selected Pages from Printed Results for Test Simulation 2 - Transient Case

(Output for time step 200)

2 ITERATIONS FOR TIME STEP 200 IN STRESS PERIOD 1

MAXIMUM HEAD CHANGE FOR EACH ITERATION:

HEAD CHANGE HEAD CHANGE HEAD CHANGE HEAD CHANGE LAYER, ROW, COL LAYER, ROW, COL LAYER, ROW, COL LAYER, ROW, COL LAYER, ROW, COL

(Output for time step 200 - Water budget for stream reaches)

STREAM LEAKAGE PERIOD 1 STEP200

LAYER	ROW COLUMN	STREAM REAG	CH FLOW INTO FLOW INTO FLOW OUT OF	OVERLAND
DIRECT	STREAM	STREAM	STREAM STREAMBED	
		NUMBER NUMBE	R STREAM REACH AQUIFER STREAM REACH	RUNOFF
PRECIP	ET	HEAD	DEPTH WIDTH CONDUCTANCE	
1	2 5	1 1	6.9120E+05 -8.004E+04 7.7124E+05	0.000E+00
0.000E+00	0.000E+00	1.253E+02	1.382E+00 5.000E+00 5.000E+03	
1	3 5	1 2	7.7124E+05 -5.640E+04 8.2764E+05	0.000E+00
0.000E+00	0.000E+00	1.243E+02	1.458E+00 5.000E+00 5.000E+03	
1	4 5	1 3	8.2764E+05 -5.347E+04 8.8111E+05	0.000E+00
0.000E+00	0.000E+00	1.233E+02	1.517E+00 5.000E+00 5.000E+03	
1	4 6	1 4	8.8111E+05 -4.379E+04 9.2489E+05	0.000E+00
0.000E+00	0.000E+00	1.222E+02	1.568E+00 5.000E+00 5.000E+03	
1	4 7	1 5	9.2489E+05 -2.132E+04 9.4622E+05	0.000E+00
0.000E+00	0.000E+00	1.214E+02	1.602E+00 5.000E+00 2.500E+03	
1	4 8	1 6	9.4622E+05 -3.501E+04 9.8123E+05	0.000E+00
0.000E+00	0.000E+00	1.208E+02	1.631E+00 5.000E+00 3.750E+03	
1	5 8	1 7	9.8123E+05 -3.734E+04 1.0186E+06	0.000E+00
0.000E+00	0.000E+00	1.198E+02	1.667E+00 5.000E+00 5.000E+03	
1	6 8	1 8	1.0186E+06 -2.694E+04 1.0455E+06	0.000E+00
0.000E+00	0.000E+00	1.188E+02	1.699E+00 5.000E+00 5.000E+03	
1	12 9	2 1	1.3376E+06 -2.859E+04 1.3662E+06	0.000E+00
0.000E+00	0.000E+00	1.166E+02	2.184E+00 5.000E+00 5.000E+03	
1	13 9	2 2	1.3662E+06 -4.160E+04 1.4078E+06	0.000E+00
0.000E+00	0.000E+00	1.158E+02	2.218E+00 5.000E+00 5.000E+03	
1	14 9	2 3	1.4078E+06 -2.825E+04 1.4360E+06	0.000E+00
0.000E+00	0.000E+00	1.152E+02	2.251E+00 5.000E+00 2.795E+03	
1	14 10	2 4	1.4360E+06 -2.765E+04 1.4637E+06	0.000E+00
0.000E+00	0.000E+00	1.148E+02	2.277E+00 5.000E+00 2.795E+03	
1	15 10	2 5	1.4637E+06 -4.106E+04 1.5047E+06	0.000E+00
0.000E+00	0.000E+00	1.142E+02	2.310E+00 5.000E+00 5.000E+03	
1	16 10	2 6	1.5047E+06 -2.892E+04 1.5337E+06	0.000E+00
0.000E+00	0.000E+00	1.134E+02	2.342E+00 5.000E+00 5.000E+03	
1	22 10	3 1	1.8505E+06 -2.959E+04 1.8801E+06	0.000E+00
0.000E+00	0.000E+00	1.115E+02	2.539E+00 5.000E+00 5.000E+03	
1	23 10	3 2	1.8801E+06 -4.053E+04 1.9206E+06	0.000E+00
0.000E+00	0.000E+00	1.107E+02	2.567E+00 5.000E+00 3.750E+03	
1	23 11	3 3	1.9206E+06 -2.402E+04 1.9447E+06	0.000E+00
0.000E+00	0.000E+00	1.101E+02	2.593E+00 5.000E+00 2.500E+03	
1	23 12	3 4	1.9447E+06 -4.757E+04 1.9922E+06	0.000E+00
0.000E+00	0.000E+00	1.094E+02	2.622E+00 5.000E+00 5.000E+03	

1	23 13	3 5	1.9922E+06 -5.104E+04 2.0433E+06	0.000E+00
0.000E+00	0.000E+00	1.085E+02	2.661E+00 5.000E+00 5.000E+03	
1	23 14	3 6	2.0433E+06 -5.464E+04 2.0979E+06	0.000E+00
0.000E+00	0.000E+00	1.076E+02	2.703E+00 5.000E+00 5.000E+03	
1	23 15	3 7	2.0979E+06 -6.192E+04 2.1598E+06	0.000E+00
0.000E+00	0.000E+00	1.067E+02	2.748E+00 5.000E+00 5.000E+03	
1	23 16	3 8	2.1598E+06 -9.006E+04 2.2499E+06	0.000E+00
0.000E+00	0.000E+00	1.059E+02	2.807E+00 5.000E+00 5.000E+03	

(Output for time step 200 - Water budget for lake)

0 LAKE CELLS ARE DRY.

PERIOD 1 TIME STEP 200 TIME STEP LENGTH 1.1823E+01
PERIOD TIME 1.5000E+03 TOTAL SIMULATION TIME 1.5000E+03
HYDROLOGIC BUDGET SUMMARIES FOR SIMULATED LAKES

HIDROLOGIC BUDGEI SUMMARIES FOR SIMULATED LAKES

LAKE STAGE PRECIP EVAP RUNOFF

1 118.10 8.5716E+05 7.6110E+05 0.0000E+00

2 113.22 8.5716E+05 7.6110E+05 0.0000E+00

 GROUND WATER
 SURFACE WATER

 LAKE
 INFLOW
 OUTFLOW
 INFLOW
 OUTFLOW

 1
 3.3573E+06
 0.0000E+00
 1.2361E+07
 1.5814E+07

 2
 3.6500E+06
 0.0000E+00
 1.8132E+07
 2.1879E+07

WATER CONNECTED LAKE UPDATED TIME-STEP STAGE CHANGE

LAKE USE INFLUX VOLUME SURFACE AREA TIME STEP CUMULATIVE

1 0.0000E+00 0.0000E+00 9.1905E+07 6.2500E+06 0.0000E+00 -1.1895E+01

2 0.0000E+00 0.0000E+00 6.1364E+07 6.2500E+06 -4.5776E-05 -1.6782E+01

(Output for time step 200 - Table of aquifer heads in layer 5)

HEAD IN LAYER 5 AT END OF TIME STEP200 IN STRESS PERIOD 1 2 3 4 5 6 1 7 8 9 1 160.0 158.9 157.3 155.8 154.2 152.7 151.5 150.8 150.0 149.2 160.0 158.2 155.3 151.1 141.4 146.7 147.2 147.2 147.0 146.7 160.0 157.6 153.6 147.6 135.6 139.9 140.8 141.3 142.2 142.8 3 160.0 157.3 153.0 146.7 134.0 131.0 130.0 130.1 135.4 138.3 160.0 157.3 153.3 148.4 141.9 136.3 131.4 127.3 131.7 134.7 5 160.0 157.4 153.6 149.3 143.9 136.5 128.8 124.2 126.6 128.7 160.0 157.5 153.8 149.6 143.9 134.1 118.9 118.3 118.4 7 8 160.0 157.5 153.9 149.7 143.9 133.4 118.6 118.1 118.1 118.1 9 160.0 157.5 153.9 149.9 144.0 133.4 118.6 118.1 118.1 118.1 10 160.0 157.6 154.0 150.0 144.4 133.9 118.6 118.1 118.1 118.1 11 160.0 157.6 154.1 150.3 144.9 135.1 119.0 118.4 118.3 118.4 160.0 157.7 154.3 150.7 145.9 138.9 131.1 126.8 122.4 125.4 160.0 157.7 154.4 151.1 147.0 141.4 135.6 130.6 124.2 127.9 13 160.0 157.7 154.5 151.2 147.3 142.1 136.7 131.9 125.4 124.7 14 160.0 157.7 154.4 151.0 146.8 141.3 135.9 131.8 127.3 122.4 15 160.0 157.7 154.3 150.5 145.6 138.0 129.8 125.9 122.6 119.2 16
 160.0
 157.6
 154.2
 150.2
 144.4
 133.2
 114.3
 113.6
 113.5
 113.4

 160.0
 157.6
 154.1
 150.0
 143.9
 131.7
 113.8
 113.3
 113.2
 113.2
 17 18

```
19 160.0 157.6 154.1 150.0 143.8 131.4 113.8 113.2 113.2 113.2
     160.0 157.6 154.2 150.2 144.1 131.9 113.8 113.3 113.2 113.2
 20
 21
     160.0 157.7 154.3 150.4 144.8 133.7 114.4 113.7 113.5 113.4
 22 160.0 157.8 154.5 151.0 146.3 139.0 130.8 126.7 122.6 117.4
 23 160.0 157.9 155.0 152.0 148.4 143.7 139.0 135.3 130.0 121.5
 24 160.0 158.0 155.4 152.9 150.1 146.9 144.0 141.9 139.6 137.3
 160.0 158.5 156.6 154.8 153.0 151.2 149.8 148.9 147.9 147.0
 26
 27 160.0 158.9 157.3 155.8 154.2 152.7 151.5 150.8 150.0 149.2
           HEAD IN LAYER 5 AT END OF TIME STEP200 IN STRESS PERIOD 1
 ______
            12
       11
                  13 14 15 16
                                            17
 1 148.5 147.3 145.8 144.2 142.7 141.1 140.0
  2 146.3 145.6 144.4 143.1 141.8 140.5 140.0
  3 \qquad 143.2 \quad 143.3 \quad 142.8 \quad 141.9 \quad 141.0 \quad 140.2 \quad 140.0
  4 139.9 141.1 141.5 141.1 140.5 139.9 140.0
    136.7 138.8 140.1 140.3 140.1 139.8 140.0
  5
  6 \quad 130.9 \quad 135.5 \quad 138.6 \quad 139.6 \quad 139.7 \quad 139.7 \quad 140.0
  7
     118.9 131.8 137.4 139.1 139.5 139.6 140.0
  8 118.5 130.5 136.8 138.9 139.4 139.6 140.0
  9 118.5 130.1 136.6 138.8 139.4 139.6 140.0
 10 118.5 130.2 136.6 138.7 139.3 139.6 140.0
 11 118.8 131.0 136.8 138.8 139.3 139.6 140.0
 12 \quad 128.4 \quad 133.7 \quad 137.5 \quad 138.9 \quad 139.4 \quad 139.6 \quad 140.0
 13 131.3 135.3 138.0 139.1 139.4 139.6 140.0
 14 129.9 135.0 137.9 139.0 139.3 139.5 140.0
 15 \quad 127.9 \quad 133.7 \quad 137.3 \quad 138.7 \quad 139.2 \quad 139.5 \quad 140.0
 16 124.0 131.2 136.0 138.0 138.8 139.3 140.0
     114.0 127.7 134.8 137.3 138.3 139.1 140.0
 17
    113.6 126.3 134.0 136.7 137.9 138.9 140.0
 18
 19
    113.6 125.5 133.2 136.0 137.3 138.6 140.0
 20
    113.6 125.0 132.2 135.0 136.4 138.1 140.0
 21 \quad 113.8 \quad 124.6 \quad 131.0 \quad 133.5 \quad 135.0 \quad 137.2 \quad 140.0
 22 \quad 120.1 \quad 124.5 \quad 128.2 \quad 130.0 \quad 131.5 \quad 134.9 \quad 140.0
 23
    119.8 119.0 118.8 118.6 119.2 123.9 140.0
 24
    135.8 134.1 132.9 132.2 132.5 135.2 140.0
 25
     142.2 140.8 139.4 138.3 137.8 138.5 140.0
 26
     146.1 144.9 143.4 142.0 140.9 140.1 140.0
    148.5 147.3 145.8 144.2 142.7 141.1 140.0
(Output for time step 200 - Water budget for aquifer showing lake seepage and stream leakage)
```

VOLUMETRIC BUDGET FOR ENTIRE MODEL AT END OF TIME STEP200 IN STRESS PERIOD 1

CHMILATIVE VOLUMES 1.**3 RATES FOR THIS TIME STED

COMOLATIVE VOLUMES	ь пэ	KAIES FOR INIS IIME SI	. EP	ПЭ/Т
IN:		IN:		
STORAGE =	3372379.5000	STORAGE	=	0.0000
CONSTANT HEAD =	1305823230.0000	CONSTANT HEAD	=	538796.7500
ET =	0.0000	ET	=	0.0000
RECHARGE =	4132498430.0000	RECHARGE	=	2755000.0000
SPECIFIED FLOWS =	0.0000	SPECIFIED FLOWS	=	0.0000
STREAM LEAKAGE =	4195993.0000	STREAM LEAKAGE	=	0.0000
LAKE SEEPAGE =	3023173.7500	LAKE SEEPAGE	=	0.0000
TOTAL IN =	5448913410.0000	TOTAL IN	=	3293796.7500

T.**3/T

OIIT: OUT: STORAGE = 1276113790.0000 ANT HEAD = 2974152.5000 STORAGE = 253.9300 2790.2576 CONSTANT HEAD = CONSTANT HEAD = ET = 1748317.2500 ET = 2159329020.0000 RECHARGE = 0.0000 SPECIFIED FLOWS = STREAM LEAKAGE = 1270447360.0000 STREAM LEAKAGE = LAKE SEEPAGE - 1270447744.0000 LAKE SEEPAGE -RECHARGE = 0.0000 SPECIFIED FLOWS = 0.0000 STREAM LEAKAGE = 949726.9380 592688.8750 TOTAL OUT = 5448911870.0000 TOTAL OUT = 3293777.5000 IN - OUT = IN - OUT = 1536.0000 19.2500 PERCENT DISCREPANCY = PERCENT DISCREPANCY = 0.00 0.00

(Output for time step 200 - Time summary)

	TIME	SUMMA	ARY AT	END OF	TIME	STEP200	IN	STRESS	PERIOD	1	
			SECONI	DS .	MINUTE	ES :	HOUF	RS	DAYS		YEARS
TIME	STEP L	ENGTH	1.0215	50E+06	17025	5.	283.	.75	11.823		3.23695E-02
STRESS	PERIOD	TIME	1.2960	00E+08	2.1600	00E+06	3600	00.	1500.0		4.1068
	TOTAL	TIME	1.2960	00E+08	2.1600	00E+06	3600	00.	1500.0		4.1068

Selected Pages from Printed Results for Test Simulation 2 - Steady-State Case

(Output for single steady-state time step)

ALL LAKES CONVERGED TO STEADY-STATE AFTER 17 ITERATIONS

AVERAGE SEED = .00000109 MINIMUM SEED = .00000054

5 ITERATION PARAMETERS CALCULATED FROM AVERAGE SEED:

.000000E+00 .967686E+00 .998956E+00 .999966E+00 .999999E+00 ALL LAKES CONVERGED TO STEADY-STATE AFTER 16 ITERATIONS ALL LAKES CONVERGED TO STEADY-STATE AFTER 7 ITERATIONS ALL LAKES CONVERGED TO STEADY-STATE AFTER 7 ITERATIONS ALL LAKES CONVERGED TO STEADY-STATE AFTER 7 ITERATIONS ALL LAKES CONVERGED TO STEADY-STATE AFTER 9 ITERATIONS ALL LAKES CONVERGED TO STEADY-STATE AFTER 11 ITERATIONS ALL LAKES CONVERGED TO STEADY-STATE AFTER 10 ITERATIONS ALL LAKES CONVERGED TO STEADY-STATE AFTER 11 ITERATIONS ALL LAKES CONVERGED TO STEADY-STATE AFTER 10 ITERATIONS ALL LAKES CONVERGED TO STEADY-STATE AFTER 9 ITERATIONS ALL LAKES CONVERGED TO STEADY-STATE AFTER 9 ITERATIONS 9 ITERATIONS ALL LAKES CONVERGED TO STEADY-STATE AFTER 7 ITERATIONS ALL LAKES CONVERGED TO STEADY-STATE AFTER 6 ITERATIONS ALL LAKES CONVERGED TO STEADY-STATE AFTER 6 ITERATIONS ALL LAKES CONVERGED TO STEADY-STATE AFTER 5 ITERATIONS ALL LAKES CONVERGED TO STEADY-STATE AFTER 5 ITERATIONS ALL LAKES CONVERGED TO STEADY-STATE AFTER 5 ITERATIONS 3 ITERATIONS ALL LAKES CONVERGED TO STEADY-STATE AFTER ALL LAKES CONVERGED TO STEADY-STATE AFTER ALL LAKES CONVERGED TO STEADY-STATE AFTER 2 ITERATIONS ALL LAKES CONVERGED TO STEADY-STATE AFTER 1 ITERATIONS

```
ALL LAKES CONVERGED TO STEADY-STATE AFTER 1 ITERATIONS ALL LAKES CONVERGED TO STEADY-STATE AFTER 1 ITERATIONS
```

30 ITERATIONS FOR TIME STEP 1 IN STRESS PERIOD 1

MAXIMUM HEAD CHANGE FOR EACH ITERATION:

HEAD CHANGE HEAD CHANGE HEAD CHANGE LAYER,ROW,COL LAYER,RO

(Output for steady-state time step - Water budget for stream reaches)

STREAM LEAKAGE PERIOD 1 STEP 1

LAYER	ROW COLUMN	STREAM REACH	H FLOW INTO FLOW INTO FLOW OUT OF	OVERLAND
DIRECT	STREAM	STREAM S	STREAM STREAMBED	
		NUMBER NUMBER	STREAM REACH AQUIFER STREAM REACH	RUNOFF
PRECIP	ET	HEAD	DEPTH WIDTH CONDUCTANCE	
1	2 5	1 1	6.9120E+05 -8.004E+04 7.7124E+05	0.000E+00
0.000E+00	0.000E+00	1.253E+02 1	1.382E+00 5.000E+00 5.000E+03	
1	3 5	1 2	7.7124E+05 -5.640E+04 8.2764E+05	0.000E+00
0.000E+00	0.000E+00	1.243E+02	1.458E+00 5.000E+00 5.000E+03	
1	4 5	1 3	8.2764E+05 -5.347E+04 8.8111E+05	0.000E+00
0.000E+00	0.000E+00	1.233E+02	1.517E+00 5.000E+00 5.000E+03	
1	4 6	1 4	8.8111E+05 -4.379E+04 9.2490E+05	0.000E+00
0.000E+00	0.000E+00		1.568E+00 5.000E+00 5.000E+03	
1	4 7	1 5	9.2490E+05 -2.132E+04 9.4622E+05	0.000E+00
0.000E+00	0.000E+00		1.602E+00 5.000E+00 2.500E+03	
1	4 8	1 6	9.4622E+05 -3.501E+04 9.8123E+05	0.000E+00
0.000E+00	0.000E+00	1.208E+02	1.631E+00 5.000E+00 3.750E+03	
1	5 8	1 7	9.8123E+05 -3.734E+04 1.0186E+06	0.000E+00
0.000E+00	0.000E+00	1.198E+02 1	1.667E+00 5.000E+00 5.000E+03	
1	6 8	1 8	1.0186E+06 -2.694E+04 1.0455E+06	0.000E+00
0.000E+00	0.000E+00	1.188E+02	1.699E+00 5.000E+00 5.000E+03	
1	12 9	2 1	1.3376E+06 -2.859E+04 1.3662E+06	0.000E+00
0.000E+00	0.000E+00		2.184E+00 5.000E+00 5.000E+03	
1	13 9	2 2	1.3662E+06 -4.160E+04 1.4078E+06	0.000E+00
0.000E+00	0.000E+00		2.218E+00 5.000E+00 5.000E+03	
1	14 9	2 3	1.4078E+06 -2.825E+04 1.4361E+06	0.000E+00
0.000E+00	0.000E+00		2.251E+00 5.000E+00 2.795E+03	
1	14 10	2 4		0.000E+00
0.000E+00	0.000E+00		2.277E+00 5.000E+00 2.795E+03	
1	15 10	2 5	1.4637E+06 -4.106E+04 1.5048E+06	0.000E+00
0.000E+00	0.000E+00		2.310E+00 5.000E+00 5.000E+03	
1	16 10	2 6	1.5048E+06 -2.893E+04 1.5337E+06	0.000E+00
0.000E+00	0.000E+00		2.342E+00 5.000E+00 5.000E+03	
1	22 10	3 1	1.8506E+06 -2.959E+04 1.8802E+06	0.000E+00
0.000E+00	0.000E+00		2.539E+00 5.000E+00 5.000E+03	
1	23 10	3 2		0.000E+00
0.000E+00	0.000E+00	1.107E+02 2	2.567E+00 5.000E+00 3.750E+03	

1	23 11	3 1.9207E+06 -2.402E+04 1.9447E+06	0.000E+00
0.000E+00	0.000E+00	1.101E+02 2.593E+00 5.000E+00 2.500E+03	
1	23 12	3 4 1.9447E+06 -4.757E+04 1.9923E+06	0.000E+00
0.000E+00	0.000E+00	1.094E+02 2.622E+00 5.000E+00 5.000E+03	
1	23 13	3 5 1.9923E+06 -5.104E+04 2.0434E+06	0.000E+00
0.000E+00	0.000E+00	1.085E+02 2.661E+00 5.000E+00 5.000E+03	
1	23 14	3 6 2.0434E+06 -5.464E+04 2.0980E+06	0.000E+00
0.000E+00	0.000E+00	1.076E+02 2.703E+00 5.000E+00 5.000E+03	
1	23 15	3 7 2.0980E+06 -6.192E+04 2.1599E+06	0.000E+00
0.000E+00	0.000E+00	1.067E+02 2.748E+00 5.000E+00 5.000E+03	
1	23 16	3 8 2.1599E+06 -9.006E+04 2.2500E+06	0.000E+00
0.000E+00	0.000E+00	1.059E+02 2.807E+00 5.000E+00 5.000E+03	

(Output for steady-state time step - Water budget for lake)

0 LAKE CELLS ARE DRY.

PERIOD 1 TIME STEP 1 TIME STEP LENGTH 1.0000E+00
PERIOD TIME 1.0000E+00 TOTAL SIMULATION TIME 1.0000E+00

HYDROLOGIC BUDGET SUMMARIES FOR SIMULATED LAKES

LAKE STAGE PRECIP EVAP RUNOFF

1 118.10 7.2500E+04 6.4375E+04 0.0000E+00
2 113.22 7.2500E+04 6.4375E+04 0.0000E+00

GROUND WATER SURFACE WATER

LAKE INFLOW OUTFLOW INFLOW OUTFLOW

1 2.8399E+05 0.0000E+00 1.0455E+06 1.3376E+06
2 3.0876E+05 0.0000E+00 1.5337E+06 1.8506E+06

 WATER
 CONNECTED LAKE
 UPDATED
 TIME-STEP
 STAGE CHANGE

 LAKE
 USE
 INFLUX
 VOLUME
 SURFACE AREA
 TIME STEP
 CUMULATIVE

 1
 0.0000E+00
 0.0000E+00
 9.1905E+07
 6.2500E+06
 0.0000E+00
 -1.8952E+00

 2
 0.0000E+00
 0.0000E+00
 6.1365E+07
 6.2500E+06
 0.0000E+00
 -1.7816E+00

(Output for steady-state time step - Table of aquifer heads in layer 5)

HEAD IN LAYER 5 AT END OF TIME STEP 1 IN STRESS PERIOD 1 2 3 4 5 6 7 8 9 1 1 160.0 158.9 157.3 155.8 154.2 152.7 151.5 150.8 150.0 149.2 160.0 158.2 155.3 151.1 141.4 146.7 147.2 147.2 147.0 146.7 160.0 157.6 153.6 147.6 135.6 139.9 140.8 141.3 142.2 142.8 3 160.0 157.3 153.0 146.7 134.0 131.0 130.0 130.1 135.4 138.3 160.0 157.3 153.3 148.4 141.9 136.3 131.4 127.3 131.7 134.7 5 160.0 157.4 153.6 149.3 143.9 136.5 128.8 124.2 126.6 128.7 6 7 160.0 157.5 153.8 149.6 143.9 134.1 118.9 118.3 118.4 118.5 160.0 157.5 153.9 149.7 143.9 133.4 118.6 118.1 118.1 118.1 8 160.0 157.5 153.9 149.9 144.0 133.4 118.6 118.1 118.1 118.1 9 10 160.0 157.6 154.0 150.0 144.4 133.9 118.6 118.1 118.1 118.1 160.0 157.6 154.1 150.3 144.9 135.1 119.0 118.4 118.3 118.4 11 160.0 157.7 154.3 150.7 145.9 138.9 131.1 126.8 122.4 125.4 12 160.0 157.7 154.4 151.1 147.0 141.4 135.6 130.6 124.2 127.9 13 160.0 157.7 154.5 151.2 147.3 142.1 136.7 131.9 125.4 124.7 14

```
15 160.0 157.7 154.4 151.0 146.9 141.3 135.9 131.8 127.3 122.4
16 160.0 157.7 154.3 150.5 145.6 138.0 129.8 125.9 122.6 119.2

    160.0
    157.6
    154.2
    150.2
    144.4
    133.2
    114.3
    113.6
    113.5
    113.4

    160.0
    157.6
    154.1
    150.1
    143.9
    131.7
    113.8
    113.3
    113.2
    113.2

    160.0
    157.6
    154.1
    150.0
    143.8
    131.4
    113.8
    113.2
    113.2
    113.2

    160.0
    157.6
    154.1
    150.0
    143.8
    131.4
    113.8
    113.2
    113.2
    113.2

17
18
19
20 \quad 160.0 \quad 157.6 \quad 154.2 \quad 150.2 \quad 144.1 \quad 131.9 \quad 113.8 \quad 113.3 \quad 113.2 \quad 113.2
21 160.0 157.7 154.3 150.4 144.8 133.7 114.4 113.7 113.5 113.4
22 160.0 157.8 154.5 151.0 146.3 139.0 130.8 126.7 122.6 117.4
23 160.0 157.9 155.0 152.0 148.4 143.7 139.1 135.3 130.0 121.5
24 160.0 158.0 155.4 152.9 150.1 146.9 144.0 141.9 139.6 137.3
25 160.0 158.2 155.9 153.7 151.5 149.2 147.3 145.9 144.6 143.3
26 160.0 158.5 156.6 154.8 153.0 151.2 149.8 148.9 147.9 147.0
27 160.0 158.9 157.3 155.8 154.2 152.7 151.5 150.8 150.0 149.2
```

HEAD IN LAYER 5 AT END OF TIME STEP 1 IN STRESS PERIOD 1

	11	12	13	14	15	16	17
1	148.5	147.3	145.8	144.2	142.7	141.1	140.0
2	146.3	145.6	144.4	143.1	141.8	140.5	140.0
3	143.2	143.3	142.8			140.2	140.0
4	139.9	141.2	141.5	141.1	140.5	139.9	140.0
5	136.7	138.8	140.1	140.3	140.1	139.8	140.0
6	130.9	135.5	138.6	139.6	139.7	139.7	140.0
7	118.9	131.8	137.4	139.1	139.5	139.6	140.0
8	118.5	130.5	136.8	138.9	139.4	139.6	140.0
9	118.5	130.1	136.6	138.8	139.4	139.6	140.0
10	118.5	130.2	136.6	138.7	139.3	139.6	140.0
11	118.8	131.0	136.8	138.8	139.3	139.6	140.0
12	128.4	133.7	137.5	138.9	139.4	139.6	140.0
13	131.3	135.3	138.0	139.1	139.4	139.6	140.0
14	129.9	135.0	137.9	139.0	139.3	139.5	140.0
15	127.9	133.7	137.3	138.7	139.2	139.5	140.0
16	124.0	131.2	136.0	138.0	138.8	139.3	140.0
17	114.0	127.7	134.8	137.3	138.3	139.1	140.0
18	113.6	126.3	134.0	136.7	137.9	138.9	140.0
19	113.6	125.5	133.2	136.0	137.3	138.6	140.0
20	113.6	125.0	132.2	135.0	136.4	138.1	140.0
21	113.8	124.6	131.0	133.5	135.0	137.2	140.0
22	120.1	124.5	128.2	130.0	131.5	134.9	140.0
23	119.8	119.0	118.8	118.6	119.2	123.9	140.0
24	135.8	134.1	132.9	132.2	132.5	135.2	140.0
25	142.2	140.8	139.4	138.3	137.8	138.5	140.0
26	146.1	144.9	143.4	142.0	140.9	140.1	140.0
27	148.5	147.3	145.8	144.2	142.7	141.1	140.0

1

(Output for steady-state time step - Water budget for aquifer showing lake seepage and stream leakage)

VOLUMETRIC BUDGET FOR ENTIRE MODEL AT END OF TIME STEP 1 IN STRESS PERIOD 1

CUMULATIVE VOLUMES	L**3	RATES FOR THIS TIME STEP	L**3/T
STORAGE =	0.0000	STORAGE =	0.0000
CONSTANT HEAD =	538745.1250	CONSTANT HEAD =	538745.1250
ET =	0.0000	ET =	0.0000
RECHARGE =	2755000.0000	RECHARGE =	2755000.0000
SPECIFIED FLOWS =	0.0000	SPECIFIED FLOWS =	0.0000
STREAM LEAKAGE =	0.0000	STREAM LEAKAGE =	0.0000
LAKE SEEPAGE =	0.0000	LAKE SEEPAGE =	0.0000
TOTAL IN =	3293745.0000	TOTAL IN =	3293745.0000
OUT:		OUT:	
STORAGE =	0.0000	STORAGE =	0.0000
CONSTANT HEAD =	2790.8638	CONSTANT HEAD =	2790.8638
ET =	1748452.5000	ET =	1748452.5000
RECHARGE =	0.0000	RECHARGE =	0.0000
SPECIFIED FLOWS =	0.0000	SPECIFIED FLOWS =	0.0000
STREAM LEAKAGE =	949765.5000	STREAM LEAKAGE =	949765.5000
LAKE SEEPAGE =	592749.3130	LAKE SEEPAGE =	592749.3130
TOTAL OUT =	3293758.2500	TOTAL OUT =	3293758.2500

(Output for time step 200 - Time summary)

TIME	SUMMARY A	AT END OF	rime step 1	IN STRESS F	ERIOD 1	
	SEC	ONDS M	INUTES	HOURS	DAYS	YEARS
TIME STEP L	ENGTH 86	100.	1440.0	24.000	1.0000	2.73785E-03
STRESS PERIOD	TIME 86	100.	1440.0	24.000	1.0000	2.73785E-03
TOTAL	TIME 86	100.	1440.0	24.000	1.0000	2.73785E-03

PERCENT DISCREPANCY = 0.00 PERCENT DISCREPANCY = 0.00

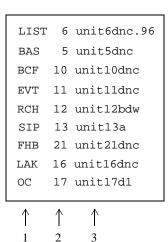
APPENDIX 4

INPUT DATA SETS AND PRINTED RESULTS FOR TEST SIMULATION 3

This simulation demonstrates the capability of MODFLOW with the Lake Package to portray the division of a lake with shallow areas into separate pools (sublakes) during a period of drying and the subsequent coalescence of the pools into one lake during a period of normal rainfall. The simulation of this scenario with the Lake Package requires that the pools be treated formally as separate lakes in the input data sets. Also, the separation/coalescence process can only be simulated with transient calculations.

Listing of Input Data Sets for Test Simulation 3

The input data set names and the unit numbers that they are associated with are identified in the namefile, the name of which is entered from the console at execution time. The following namefile data set was used for Test Simulation 3. The three entries on each line are an alpha character identification of the MODFLOW package, the logical unit number for the corresponding input data set, and the input data set name, and are separated by spaces.



- ← Designates main output file for MODFLOW
- ← Basic input data for MODFLOW
- ← Input for Block-Centered Flow Package
- ← Input for Evapotranspiration Package
- ← Input for Recharge Package
- ← Input parameters for strongly-implicit procedure
- ← Input data for Flow and Head Boundary Package
- ← Input data for Lake Package
- Output control data specifications
- 1 Ftype (that is, the type of file)
- 2 Unit number (arbitrarily selected)
- 3 File name (name chosen to reflect contents of file)

Listing of Input Data for Basic Package

Input for the Basic Package (BAS) follows the column headings below. The input consists of 103 records (lines). Input for the package is read from the FORTRAN unit number specified in the MAIN program.

Column Numbers

1 2 3 4 5 6 7 8
1234567890123456789012345678901234567890123456789012345678901234567890

epa		ion ILAY		nd o	oa. NR(cenc		in a	a mi		iple NPER			sys CMUN		n.				in BAS Input ond comment line
	-	5				17			22		-		2			4			,	, 500	ond comment mix
		0			-	0			22			2	4			1					ions line (blank) PART, ISTRT
		5				1(2	24I3	3)								3			;	IBC	OUND, 1st layer
-1	-1	-1	-1	-1	-1	-1	-1	-1	-1	-1	-1	-1	-1	-1	-1	-1	-1	-1	-1	-1	-1
-1	1	1	1	1	1	1	1	1	1	1	1	1	1	1	1	1	1	1	1		-1
-1	1	1	1	1	1	1	1	1	1	1	1	1	1	1	1	1	1	1	1		-1
1	1	1	1	1	1	1	1	1	1	1	1	1	1	1	1	1	1	1	1		-1
1	1	1	1	1	1	1	1	1	1	1	1	1	1	1	1	1	1	1	1		-1
1	1	1	1	1	1	1	1	1	1	1	1	1	1	1	1	1	1	1	1	1	-1
1	1	1	1	0	0	0	1	0	0	0	0	0	1	1	1	1	1	1	1	1	-1
1	1	1	1	0	0	0	1	0	0	0	0	0	1	0	0	1	0	0	1	1	-1
1	1	1	1	0	0	0	0	0	0	0	0	0	0	0	0	0	0	0	1	1	-1
1	1	1	1	0	0	0	1	0	0	0	0	0	1	0	0	1	0	0	1	1	-1
1	1	1	1	0	0	0	1	0	0	0	0	0	1	1	1	1	1	1	1		-1
1	1	1	1	1	1	1	1	1	1	1	1	1	1	1	1	1	1	1	1		-1
1	1	1	1	1	1	1	1	1	1	1	1	1	1	1	1	1	1	1	1		-1
1	1	1	1	1	1	1	1	1	1	1	1	1	1	1	1	1	1	1	1		-1
1	1	1	1	1	1	1	1	1	1	1	1	1	1	1	1	1	1	1	1	1	-1
1	1	1	1	1	1	1	1	1	1	1	1	1	1	1	1	1	1	1	1	1	-1
1	-1	-1	-1	-1	-1	-1	-1	-1	-1	-1	-1	-1	-1	-1	-1	-1	-1	-1	-1	-1	-1
		5				1(2	24I3	3)								3			:	IBC	OUND, 2nd layer
1	-1	-1	-1	-1	-1		-1		-1	-1	-1	-1	-1	-1	-1	-1	-1	-1			
1	1	1	1	1	1	1	1	1	1	1	1	1	1	1	1	1	1	1	1		-1
1	1	1	1	1	1	1	1	1	1	1	1	1	1	1	1	1	1	1	1		-1
1	1	1	1	1	1	1	1	1	1	1	1	1	1	1	1	1	1	1	1		-1
1	1	1	1	1	1	1	1	1	1	1	1	1	1	1	1	1	1	1	1		-1
1	1	1	1	1	1	1	1	1	1	1	1	1	1	1	1	1	1	1	1	1	-1
1	1	1	1	1	1	1	1	1	1	1	1	1	1	1	1	1	1	1	1	1	-1
1	1	1	1	1	0	1	1	1	0	0	0	1	1	0	0	1	0	0	1	1	-1
1	1	1	1	1	0	0	1	0	0	0	0	0	1	0	0	1	0	0	1	1	-1
1	1	1	1	1	0	1	1	1	0	0	0	1	1	1	1	1	1	1	1		-1
1	1	1	1	1	1	1	1	1	1	1	1	1	1	1	1	1	1	1	1		-1
1	1		1		1	1	1	1	1	1		1	1	1	1	1	1	1	1		
		1		1							1										-1
1	1	1	1	1	1	1	1	1	1	1	1	1	1	1	1	1	1	1	1		-1
1	1	1	1	1	1	1	1	1	1	1	1	1	1	1	1	1	1	1	1		-1
1	1	1	1	1	1	1	1	1	1	1	1	1	1	1	1	1	1	1	1	1	-1
1	1	1	1	1	1	1	1	1	1	1	1	1	1	1	1	1	1	1	1	1	-1
1	-1	-1	-1	-1	-1	-1	-1	-1	-1	-1	-1	-1	-1	-1	-1	-1	-1	-1	-1	-1	-1
		5				1(2	24I3	3)								3			:	IBC	OUND, 3rd layer
1	-1			-1	-1		-1		-1	-1	-1	-1	-1	-1	-1		-1	-1			
1	1	1	1	1	1	1		1			1	1	1	1	1	1	1	1	1		-1
1	1	1	1	1	1	1	1	1	1	1	1	1	1	1	1	1	1	1	1		-1
1	1	1	1	1	1	1	1	1	1	1	1	1	1	1	1	1	1	1	1		-1
1	1	1	1	1	1	1	1	1	1	1	1	1	1	1	1	1	1	1	1	1	-1
-	1	1	1	1	1	1	1	1	1	1	1	1	1	1	1	1	1	1	1	1	-1
-1																					

```
-1
                                              1
                                                  1
                                                  1
_1
                          1
                                                                                   1 -1
-1
     1
         1
             1
                 1
                      1
                          1
                              1
                                  1
                                      1
                                          1
                                              1
                                                  1
                                                      1
                                                           1
                                                               1
                                                                   1
                                                                       1
                                                                           1
                                                                               1
                                                                                    1 -1
                                  1
                                      1
                                          1
                                              1
                                                  1
                                                      1
                                                           1
                                                               1
                                                                   1
                                                                       1
                                                                           1
                                                                               1
                                                                                    1
-1
     1
         1
             1
                 1
                      1
                          1
                              1
                                                                                      -1
-1
     1
         1
             1
                 1
                     1
                          1
                              1
                                  1
                                      1
                                          1
                                              1
                                                  1
                                                      1
                                                          1
                                                               1
                                                                   1
                                                                       1
                                                                           1
                                                                               1
                                                                                    1
                                                                                      -1
-1
                                      1
                                          1
                                              1
                                                  1
                                                      1
                                                           1
                                                  1
                                                      1
                                                                                      -1
-1
     1
         1
             1
                 1
                      1
                          1
                              1
                                  1
                                      1
                                          1
                                              1
                                                          1
                                                               1
                                                                   1
                                                                       1
                                                                               1
         1
                     1
                          1
                              1
                                  1
                                      1
                                          1
                                              1
                                                  1
                                                      1
                                                          1
                                                               1
-1
     1
             1
                 1
                                                              -1
-1
   -1
        -1
                    -1
                        -1
                            -1
                                -1
                                                 -1
                                                     -1
                                                         -1
                                                                                  -1
           5
                        1(24I3)
                                                                  3
                                                                                    ; IBOUND, 4th layer
-1
   -1 -1 -1
                -1
                    -1
                        -1
                            -1
                                -1
                                     -1
                                         -1
                                             -1
                                                 -1
                                                     -1
                                                         -1 -1
                                                                 -1
                                                                     -1
                                                                         -1 -1 -1 -1
-1
         1
                 1
                      1
                          1
                              1
                                  1
                                      1
                                          1
                                              1
                                                  1
                                                      1
                                                           1
                                                               1
                                                                   1
                                      1
                                          1
                                              1
                                                  1
                                                      1
-1
     1
         1
             1
                 1
                      1
                          1
                              1
                                  1
                                      1
                                          1
                                              1
                                                  1
                                                      1
                                                           1
                                                               1
                                                                   1
                                                                       1
                                                                           1
                                                                               1
                                                                                    1
                                                                                      -1
     1
         1
             1
                 1
                      1
                          1
                              1
                                  1
                                      1
                                          1
                                              1
                                                  1
                                                      1
                                                           1
                                                               1
-1
                                      1
                                          1
                                              1
                                                  1
-1
     1
         1
             1
                 1
                      1
                          1
                              1
                                  1
                                                      1
                                                           1
                                                                                      -1
-1
     1
         1
             1
                 1
                      1
                          1
                              1
                                  1
                                      1
                                          1
                                              1
                                                  1
                                                      1
                                                           1
                                                               1
                                                                   1
                                                                       1
                                                                           1
                                                                               1
                                                                                    1 -1
                                              1
                                                  1
                                                      1
                                                           1
                                                               1
                                                                   1
                                                                       1
                                                                           1
                                                                               1
-1
     1
         1
             1
                 1
                      1
                          1
                              1
                                  1
                                      1
                                          1
                                                                                    1
-1
     1
         1
             1
                 1
                     1
                          1
                              1
                                  1
                                      1
                                          1
                                              1
                                                  1
                                                      1
                                                          1
                                                               1
                                                                   1
                                                                       1
                                                                           1
                                                                               1
                                                                                   1
-1
                                      1
                                              1
                                                  1
                                                      1
                                      1
                                          1
                                              1
                                                  1
                                                      1
                                                           1
                                                               1
                                                                   1
                                                                       1
-1
     1
         1
                 1
                      1
                          1
                              1
                                  1
                                                  1
-1
     1
         1
             1
                 1
                      1
                          1
                              1
                                  1
                                      1
                                          1
                                              1
                                                      1
                                                           1
                                                               1
                                                                       1
-1
     1
         1
             1
                 1
                      1
                          1
                              1
                                  1
                                      1
                                          1
                                              1
                                                  1
                                                      1
                                                           1
                                                               1
                                                                       1
-1
     1
         1
                 1
                     1
                          1
                              1
                                  1
                                      1
                                          1
                                              1
                                                  1
                                                      1
                                                           1
                                                               1
                                                                   1
                                                                       1
                                                                           1
                                                                               1
                                                                                    1 -1
             1
                                  1
                                      1
                                          1
                                              1
                                                  1
                                                      1
                                                           1
                                                               1
                                                                   1
                                                                       1
                                                                           1
                                                                               1
-1
     1
         1
             1
                 1
                      1
                          1
                              1
                                                                                    1
-1
     1
         1
             1
                 1
                     1
                         1
                              1
                                  1
                                      1
                                          1
                                              1
                                                  1
                                                      1
                                                          1
                                                               1
                                                                   1
                                                                       1
                                                                           1
                                                                               1
                                                                                   1 -1
                        -1
                            -1
                                -1
           5
                        1(24I3)
                                                                                    ; IBOUND, 5th layer
    -1
        -1
                                                 -1
                                                          -1
                                                              -1
                                                                  -1
                                                                              -1
                                                                                  -1
                                                                                      -1
                                     -1
                                         -1
                                             -1
                                          1
                                                               1
-1
     1
                                          1
                                              1
                                                  1
                                                      1
                                                           1
                                                               1
-1
     1
         1
             1
                 1
                      1
                          1
                              1
                                  1
                                      1
                                                                   1
                                                                               1
-1
     1
         1
             1
                 1
                      1
                          1
                              1
                                  1
                                      1
                                          1
                                              1
                                                  1
                                                      1
                                                           1
                                                               1
                                                                   1
                                                                       1
                                                                           1
                                                                               1
                                                                                   1
-1
     1
         1
             1
                 1
                      1
                          1
                              1
                                  1
                                      1
                                          1
                                              1
                                                  1
                                                      1
                                                           1
                                                               1
                                                                   1
                                                                       1
                                                                           1
                                                                               1
                                                                                   1
                                                                                      -1
                          1
                              1
                                  1
                                      1
                                          1
                                              1
                                                  1
                                      1
                                          1
                                              1
                                                  1
                                                      1
                                                               1
                                                                   1
                                                                       1
-1
     1
         1
             1
                 1
                      1
                          1
                              1
                                  1
                                                           1
                                                                           1
                                                                               1
                                                                                    1
                                                                                      -1
     1
                      1
                          1
                              1
                                  1
                                      1
                                          1
                                              1
                                                  1
                                                      1
                                                           1
                                                               1
                                                                       1
-1
         1
             1
                 1
-1
     1
         1
             1
                 1
                      1
                          1
                              1
                                  1
                                      1
                                          1
                                              1
                                                  1
                                                      1
                                                           1
                                                               1
                                                                   1
                                                                       1
                                                                                    1 -1
-1
     1
         1
             1
                 1
                      1
                          1
                              1
                                  1
                                      1
                                          1
                                              1
                                                  1
                                                      1
                                                           1
                                                               1
                                                                   1
                                                                       1
                                                                           1
                                                                               1
                                                                                    1 -1
                                                               1
                                                                   1
                                                                       1
                                                                           1
                                                                               1
-1
     1
         1
             1
                 1
                      1
                          1
                              1
                                  1
                                      1
                                          1
                                              1
                                                  1
                                                      1
                                                           1
                                                                                    1
                                  1
                                      1
                                          1
                                              1
                                                  1
                                                      1
                                                          1
                                                               1
                                                                   1
                                                                       1
                                                                           1
                                                                               1
-1
     1
         1
             1
                 1
                     1
                          1
                              1
                                                                                   1
                                                  1
                                      1
                                          1
                                              1
                                                  1
                                                      1
                                                           1
                                                               1
                                                                   1
                                                                       1
                                                                               1
                                                                                   1 -1
-1
     1
         1
             1
                 1
                      1
                          1
                              1
                                  1
-1
     1
         1
             1
                 1
                     1
                          1
                              1
                                  1
                                      1
                                          1
                                              1
                                                  1
                                                      1
                                                          1
                                                               1
                                                                   1
                                                                       1
                                                                           1
                                                                               1
                                                                                   1
                                      1
                                                  1
                                                                   1
                                                                                   1 -1
     1
         1
             1
                 1
                     1
                          1
                              1
                                  1
                                          1
                                              1
                                                      1
                                                          1
                                                               1
                                                                       1
-1
-1 -1 -1
            ; HNOFLO
     -999.
           0
                    115.
                                                                                  ; Initial head, layer 1
           0
                    115.
                                                                                  ; Initial head, layer 2
           0
                    115.
                                                                                  ; Initial head, layer 3
           0
                    115.
                                                                                  ; Initial head, layer 4
           0
                    115.
                                                                                  ; Initial head, layer 5
                      50
                                                                   ; PERLEN, NSTP, TSMULT, stress period 1
      400.
                                1.03
      400.
                      50
                                 1.03
                                                                   ; PERLEN, NSTP, TSMULT, stress period 2
```

Listing of Input Data for Block-Centered Flow Package

Input for the Block-Centered Flow Package (BCF) follows the column headings below. The input consists of 129 records (lines). Input for the package is read from FORTRAN unit number 10, as specified in the namefile.

			Col	umn Numbers		
1 123456789012	2 34567890123	3 4567890123	4 34567890123	5 345678901234	6 7 45678901234567890	8 1234567890
0 1 3 3 3 3	0	0.0	1	1.0	1 0	; BCF input ; LAYCON
0	1.0					; TRPY
10	1.0(7F	10.0)		0		; DELR
250.	1000.	1000.	1000.	500.	500. 500.	
500.	500.	500.	500.	500.	500. 500.	
500.	500.	500.	500.	500.	1000. 1000.	
250.						
10	1.0(7F	10.0)		0		; DELC
250.	1000.	1000.	1000.	1000.	1000. 500.	, 2220
500.	500.	500.	500.	1000.	1000. 1000.	
1000.	1000.	250.	300.	1000.	1000.	
0	0.20	250.			; storage coefficien	nt laver 1
0	30.				; hydraulic conduc	
0	107.				; bottom elevation	
	3.				; vertical leakance	•
0 10		E2 0)		7	; wet-dry, layer 1	, layers I and 2
	-0.2(24		1 1 1		• • • • • • • • • • • • • • • • • • • •	
-1 -1 -1 -1					1 -1 -1 -1 -1	
-1 1 1 1		1 1 1 1		1 1 1 1		
-1 1 1 1		1 1 1 1		1 1 1 1		
-1 1 1 1		1 1 1 1			1 1 1 1 -1	
-1 1 1 1		1 1 1 1			1 1 1 1 -1	
-1 1 1 1		1 1 1 1		1 1 1 1		
-1 1 1 1		1 0 0 0		1 1 1 1		
-1 1 1 1		1 0 0 0		0 0 1 0		
-1 1 1 1	0 0 0	0 0 0 0		0 0 0 0		
-1 1 1 1		1 0 0 0		0 0 1 0		
-1 1 1 1	0 0 0	1 0 0 0	0 0 1		1 1 1 1 -1	
-1 1 1 1	1 1 1	1 1 1 1			1 1 1 1 -1	
-1 1 1 1	1 1 1	1 1 1 1		1 1 1 1	1 1 1 1 -1	
-1 1 1 1		1 1 1 1			1 1 1 1 -1	
-1 1 1 1	1 1 1	1 1 1 1	1 1 1	1 1 1 1	1 1 1 1 -1	
-1 1 1 1	1 1 1	1 1 1 1	. 1 1 1	1 1 1 1	1 1 1 1 -1	
-1 -1 -1 -1	-1 -1 -1 -	1 -1 -1 -1	-1 -1 -1	-1 -1 -1 -1	1 -1 -1 -1 -1	
0	0.0003				; primary storage coeff	icient, layer 2
0	30.				; hydraulic conductivit	y, layer 2
0	97.				; bottom elevation, lay	er 2
0	3.				; vertical leakance, lay	ers 2 and 3
0	0.2				; secondary storage co	efficient, layer 2
0	107.				; top elevation, layer 2	
10	-0.2(24	F3.0)		7	; wet-dry, layer 2	
-1 -1 -1 -1	-1 -1 -1 -	1 -1 -1 -1	-1 -1 -1	-1 -1 -1 -1	1 -1 -1 -1 -1	
-1 1 1 1	1 1 1	1 1 1 1	. 1 1 1	1 1 1 1	1 1 1 1 -1	
-1 1 1 1	1 1 1	1 1 1 1	1 1 1	1 1 1 1	1 1 1 1 -1	
-1 1 1 1	1 1 1	1 1 1 1	1 1 1	1 1 1 1	1 1 1 1 -1	
-1 1 1 1	1 1 1	1 1 1 1	. 1 1 1	1 1 1 1	1 1 1 1 -1	
-1 1 1 1	1 1 1	1 1 1 1	1 1 1	1 1 1 1	1 1 1 1 -1	
-1 1 1 1		1 1 1 1			1 1 1 1 -1	
-1 1 1 1		1 1 0 0			0 0 1 1 -1	
-1 1 1 1		1 0 0 0		0 0 1 0	0 0 1 1 -1	

```
-1
     1
                    0
                                   0
                                       0
                                           0
                                               1
-1
    1
                1
                    1
                        1
                            1
                                1
                                   1
                                       1
                                           1
                                               1
                                                   1
                                                       1
                                                          1
                                                              1
                                                                  1
                                                                      1
                                                                          1
                                                                              1
-1
        1
                1
                    1
                        1
                            1
                                1
                                   1
                                       1
                                           1
                                               1
                                                   1
                                                       1
                                                           1
                                                              1
                                                                  1
                                                                      1
                                                                          1
                                                                              1
-1
                    1
                        1
                            1
                                1
                                   1
                                       1
                                           1
                                               1
                                                   1
                                                       1
                                                           1
                                                              1
-1
        1
            1
                1
                    1
                        1
                            1
                                1
                                   1
                                       1
                                           1
                                               1
                                                   1
                                                       1
                                                          1
                                                                              1
-1
                        1
                            1
                               1
                                   1
                                       1
                                           1
                                               1
                                                  1
                                                      1
                                                          1
                                                              1
                                                                  1
                                                                      1
                                                                          1
    1
        1
            1
                1
                    1
                                                                              1
                                                                                -1
                                   1
                                       1
                                           1
                                               1
                                                  1
                                                      1
                                                          1
                                                              1
                                                                 1
                                                                      1
                                                                          1
-1
    1
        1
            1
                1
                    1
                       1
                           1
                               1
                                                                             1 -1
  -1 -1
                          -1
          -1 -1 -1
                      -1
          0
                0.0003
                                                                     ; primary storage coefficient, layer 3
                                                                     ; hydraulic conductivity, layer 3
          0
                    30.
          0
                    87.
                                                                     ; bottom elevation, layer 3
          0
                     3.
                                                                     ; vertical leakance, layers 3 and 4
          0
                    0.2
                                                                     ; secondary storage coefficient, layer 3
          0
                    97.
                                                                     ; top elevation, layer 3
        10
                   -0.2(24F3.0)
                                                             7
                                                                     ; wet-dry, layer 3
   -1 -1 -1
              -1 -1
                      -1
                          -1 -1 -1 -1 -1 -1 -1 -1 -1 -1
                                                                     -1 -1 -1
-1
    1
        1
            1
                1
                    1
                       1
                           1
                               1
                                   1
                                       1
                                           1
                                               1
                                                  1
                                                      1
                                                          1
                                                              1
                                                                  1
                                                                      1
                                                                          1
                                                                              1 -1
                                   1
                                       1
                                           1
                                               1
                                                  1
                                                          1
                                                                  1
                                                                      1
                                                                          1
-1
    1
        1
            1
                1
                    1
                       1
                            1
                               1
                                                      1
                                                              1
                                                                              1
                                                                                -1
-1
    1
        1
            1
                1
                    1
                        1
                            1
                               1
                                   1
                                       1
                                           1
                                               1
                                                  1
                                                      1
                                                          1
                                                              1
                                                                  1
                                                                      1
                                                                          1
                                                                              1 -1
-1
    1
        1
                1
                    1
                        1
                            1
                               1
                                   1
                                       1
                                           1
                                               1
                                                  1
                                                      1
                                                          1
                                                              1
                                                                  1
                                                                              1 -1
-1
                1
                    1
                        1
                            1
                               1
                                   1
                                       1
                                           1
                                               1
                                                   1
                                                       1
                                                          1
                                                              1
                                                                  1
-1
                            1
                               1
                                   1
                                       1
                                           1
                                               1
                                                   1
                                                       1
                                                          1
                                                              1
                                                                  1
                1
                    1
                        1
-1
                                   1
                                       1
                                           1
                                               1
                                                       1
                                                          1
                                                              1
                                                                  1
                                                                      1
                                                                                -1
    1
        1
            1
                1
                    1
                        1
                            1
                               1
                                                   1
                                                                          1
                                                                              1
                                1
                                   1
                                       1
                                           1
                                               1
                                                       1
                                                           1
                                                              1
                                                                  1
-1
    1
        1
            1
                1
                    1
                        1
                            1
                                                   1
                                                                      1
                                                                          1
                                                                              1
-1
    1
        1
            1
                1
                    1
                        1
                            1
                               1
                                   1
                                       1
                                           1
                                               1
                                                   1
                                                       1
                                                          1
                                                              1
                                                                  1
                                                                      1
                                                                          1
                                                                              1
                                                                                -1
-1
        1
                1
                    1
                        1
                            1
                                1
                                   1
                                       1
                                           1
                                               1
                                                   1
                                                       1
                                                           1
                                                              1
                                                                  1
                                                                      1
                                                                          1
                                   1
                                       1
-1
    1
        1
            1
                1
                    1
                        1
                            1
                               1
                                           1
                                               1
                                                   1
                                                       1
                                                          1
                                                              1
                                                                              1
-1
                                   1
                                       1
                                           1
                                               1
                                                  1
                                                          1
                                                              1
                                                                  1
                                                                          1
    1
        1
            1
                1
                    1
                        1
                            1
                               1
                                                      1
                                                                      1
                                                                              1
                                                                                -1
-1
    1
                1
                    1
                       1
                            1
                               1
                                   1
                                       1
                                           1
                                               1
                                                  1
                                                      1
                                                          1
                                                              1
                                                                  1
                                                                      1
                                                                          1
                                                                              1 -1
        1
            1
                                                                             1 -1
                    1
                       1
                           1
                               1
                                   1
                                       1
                                           1
                                               1
                                                  1
                                                      1
                                                          1
                                                              1
                                                                  1
                                                                      1
                                                                         1
-1
    1
        1
            1
                1
-1
    1
        1
            1
                1
                    1
                        1
                           1
                               1
                                   1
                                       1
                                           1
                                               1
                                                  1
                                                      1
                                                          1
                                                              1
                                                                 1
                                                                     1
                                                                         1
                                                                             1 -1
       -1
           -1 -1 -1
                      -1
                          0
                0.0003
                                                                     ; primary storage coefficient, layer 4
          0
                    30.
                                                                     ; hydraulic conductivity, layer 4
                    77.
          0
                                                                     ; bottom elevation, layer 4
          0
                     3.
                                                                     ; vertical leakance, layers 4 and 5
          0
                    0.2
                                                                     ; secondary storage coefficient, layer 4
          0
                    87.
                                                                     ; top elevation, layer 4
                                                             7
        10
                   -0.2(24F3.0)
                                                                     ; wet-dry, layer 4
                                                                    -1 -1 -1 -1
-1 -1 -1 -1
                  -1 -1
                          -1 -1 -1 -1 -1 -1 -1 -1 -1
              - 1
                                                                - 1
-1
    1
        1
            1
                1
                    1
                       1
                           1
                               1
                                   1
                                       1
                                           1
                                               1
                                                  1
                                                      1
                                                          1
                                                              1
                                                                  1
                                                                      1
                                                                          1
                                                                              1 -1
-1
                1
                    1
                        1
                            1
                               1
                                   1
                                       1
                                           1
                                               1
                                                  1
                                                      1
                                                          1
                                                              1
                                                                  1
                                                                          1
                                                                              1 -1
                                   1
                                           1
                                               1
-1
    1
        1
                1
                    1
                        1
                            1
                               1
                                   1
                                       1
                                           1
                                               1
                                                   1
                                                       1
                                                          1
                                                              1
                                                                  1
                                                                      1
                                                                          1
_1
    1
        1
            1
                1
                    1
                        1
                            1
                                1
                                   1
                                       1
                                           1
                                               1
                                                   1
                                                       1
                                                           1
                                                              1
                                                                  1
                                                                      1
                                                                          1
                                                                              1
                                                                                -1
                                                                                -1
                                           1
                                               1
-1
    1
        1
            1
                1
                    1
                        1
                            1
                                1
                                   1
                                       1
                                                   1
                                                       1
                                                           1
                                                              1
                                                                  1
                                                                      1
                                                                          1
                                                                              1
-1
    1
        1
            1
                1
                    1
                        1
                            1
                                1
                                   1
                                       1
                                           1
                                               1
                                                   1
                                                       1
                                                           1
                                                              1
                                                                  1
                                                                      1
                                                                          1
                                                                              1
-1
    1
        1
            1
                1
                    1
                        1
                            1
                                1
                                   1
                                       1
                                           1
                                               1
                                                   1
                                                       1
                                                           1
                                                              1
                                                                  1
                                                                      1
                                                                          1
                                                                              1
                                   1
                                       1
                                               1
-1
    1
        1
            1
                1
                    1
                        1
                            1
                                1
                                           1
                                                   1
                                                       1
                                                          1
                                                              1
                                                                  1
                                                                          1
                                                                              1
                                                                                _1
-1
    1
        1
            1
                1
                    1
                        1
                            1
                               1
                                   1
                                       1
                                           1
                                               1
                                                  1
                                                      1
                                                          1
                                                              1
                                                                  1
                                                                          1
                                                                              1
                                                                                -1
_1
    1
        1
            1
                1
                    1
                        1
                            1
                               1
                                   1
                                       1
                                           1
                                               1
                                                  1
                                                      1
                                                          1
                                                              1
                                                                  1
                                                                      1
                                                                          1
                                                                              1
                                                                                -1
_1
    1
        1
            1
                1
                    1
                        1
                            1
                               1
                                   1
                                       1
                                           1
                                               1
                                                  1
                                                      1
                                                          1
                                                              1
                                                                  1
                                                                      1
                                                                          1
                                                                              1 -1
-1
    1
        1
            1
                1
                    1
                        1
                            1
                               1
                                   1
                                       1
                                           1
                                               1
                                                  1
                                                      1
                                                          1
                                                              1
                                                                  1
                                                                      1
                                                                          1
                                                                              1 -1
-1
    1
        1
            1
                1
                    1
                       1
                            1
                               1
                                   1
                                       1
                                           1
                                               1
                                                  1
                                                      1
                                                          1
                                                              1
                                                                  1
                                                                      1
                                                                          1
                                                                              1 -1
-1
    1
        1
            1
                1
                    1
                       1
                           1
                               1
                                   1
                                       1
                                           1
                                               1
                                                  1
                                                      1
                                                          1
                                                              1
                                                                  1
                                                                      1
                                                                          1
                                                                             1 -1
   -1
       -1
           0.0003
          0
                                                                     ; primary storage coefficient, layer 5
                    30.
          0
                                                                     ; hydraulic conductivity, layer 5
          0
                    67.
                                                                     ; bottom elevation, layer 5
          0
                    0.2
                                                                     ; secondary storage coefficient, layer 5
```

```
0
                  77.
                                                               ; top elevation, layer 5
        10
                 -0.2(24F3.0)
                                                               ; wet-dry, layer 5
   -1
       -1
                 -1 -1 -1 -1
                               -1
                                   -1 -1 -1
                                                -1
                                                    -1
                                                        -1 -1
                                                               -1 -1 -1 -1
                      1
                         1
                             1
                                1
                                    1
                                       1
                                           1
                                              1
                                                  1
                                                      1
                                                         1
-1
        1
                  1
-1
        1
           1
               1
                  1
                      1
                         1
                             1
                                1
                                           1
                                1
                                    1
                                       1
                                           1
                                              1
                                                  1
                                                      1
-1
    1
        1
           1
               1
                  1
                      1
                         1
                             1
                                                         1
    1
               1
                  1
                      1
                         1
                             1
                                1
                                    1
                                       1
                                           1
                                              1
                                                  1
                                                      1
-1
        1
           1
                      1
                         1
                             1
                                1
                                    1
                                       1
                                           1
                                              1
                                                  1
                                                      1
                                                         1
                                                             1
_1
    1
        1
           1
               1
                  1
-1
    1
                      1
                         1
                             1
                                1
                                    1
                                       1
                                           1
                                              1
                                                  1
                                                      1
                                                         1
                                                             1
-1
                      1
                         1
                             1
                                1
                                    1
                                       1
                                           1
                                              1
                                                  1
                                                      1
                                                         1
-1
    1
                             1
                                1
                                    1
                                       1
                                           1
                                                  1
                                                      1
                                                         1
                                                             1
                                                                1
                                                                    1
        1
           1
               1
                  1
                      1
                         1
                                              1
-1
        1
               1
                             1
                                1
                                    1
                                       1
                                           1
                                              1
                                                  1
                                                      1
                                                         1
                                                             1
                                                                1
                  1
                      1
                         1
-1
    1
        1
           1
               1
                  1
                      1
                         1
                             1
                                1
                                    1
                                       1
                                           1
                                              1
                                                  1
                                                      1
                                                         1
                                                             1
                                                                1
                                                                    1
                                                                       1 -1
-1
    1
        1
           1
               1
                  1
                      1
                         1
                             1
                                1
                                    1
                                       1
                                           1
                                              1
                                                  1
                                                      1
                                                         1
                                                             1
                                                                1
                                                                    1
                                                                       1 -1
        1
               1
                  1
                      1
                         1
                             1
                                1
                                    1
                                       1
                                           1
                                              1
                                                  1
                                                      1
                                                         1
                                                             1
                                                                1
                                                                    1
-1
        1
           1
              1
                  1
                      1
                         1
                             1
                                1
                                    1
                                       1
                                           1
                                              1
                                                  1
                                                      1
                                                         1
                                1
-1
   1
       1
           1
              1
                  1
                     1
                         1
                            1
                                   1
                                       1
                                           1
                                              1
                                                  1
                                                     1
                                                         1
                                                             1
                                                                1
                                                                    1
                                                                       1 -1
```

Listing of Input Data for Evapotranspiration Package

Input for the Evapotranspiration Package (EVT) follows the column headings below. The input consists of 24 records (lines). Input for the package is read from FORTRAN unit number 11, as specified in the namefile.

```
Column Numbers
; EVT input - NEVTOP, IEVTCB
; input options INSURF,INEVTR,INEXDP,INIEVT, stress period 1
                   3
                                        Ω
                                                                                   0
                                    1.0(24F6.1)
                                                                                                                             ; ET surface
 160.0 159.0 157.4 155.9 154.7 153.9 153.1 152.3 151.6 150.8 150.0 149.2 148.4 147.7 146.9 146.1 145.3 144.5 143.8 142.6 141.0 140.0 160.0 159.0 157.4 155.9 154.7 153.9 153.1 152.3 151.6 150.8 150.0 149.2 148.4 147.7 146.9 146.1 145.3 144.5 143.8 142.6 141.0 140.0
  160.0 159.0 157.4 155.9 154.7 153.9 153.1 152.3 151.6 150.8 150.0 149.2 148.4 147.7 146.9 146.1 145.3 144.5 143.8 142.6 141.0 140.0
 160.0\ 159.0\ 157.4\ 155.9\ 154.7\ 153.9\ 153.1\ 152.3\ 151.6\ 150.8\ 150.0\ 149.2\ 148.4\ 147.7\ 146.9\ 146.1\ 145.3\ 144.5\ 143.8\ 142.6\ 141.0\ 140.0\ 160.0\ 159.0\ 157.4\ 155.9\ 154.7\ 153.9\ 153.1\ 152.3\ 151.6\ 150.8\ 150.0\ 149.2\ 148.4\ 147.7\ 146.9\ 146.1\ 145.3\ 144.5\ 143.8\ 142.6\ 141.0\ 140.0
  160.0 159.0 157.4 155.9 154.7 153.9 153.1 152.3 151.6 150.8 150.0 149.2 148.4 147.7 146.9 146.1 145.3 144.5 143.8 142.6 141.0 140.0
  160.0 159.0 157.4 155.9 105.0 105.0 105.0 125.0 105.0 105.0 105.0 105.0 105.0 105.0 147.7 146.9 146.1 145.3 144.5 143.8 142.6 141.0 140.0
  160.0 159.0 157.4 155.9 105.0 95.0 105.0 120.0 105.0 95.0 95.0 95.0 105.0 120.0 95.0 95.0 105.0 120.0 142.6 141.0 140.0
  160.0 159.0 157.4 155.9 105.0 95.0
                                                                               95.0 105.0 95.0
                                                                                                                       95.0 95.0
                                                                                                                                                95.0 95.0 105.0
                                                                                                                                                                                       95.0 95.0 105.0 95.0
 160.0\ 159.0\ 157.4\ 155.9\ 105.0\ 95.0\ 105.0\ 120.0\ 105.0\ 95.0\ 95.0\ 95.0\ 105.0\ 120.0\ 105.0\ 120.0\ 105.0\ 105.0\ 105.0\ 105.0\ 105.0\ 105.0\ 105.0\ 105.0\ 105.0\ 105.0\ 105.0\ 105.0\ 105.0\ 105.0\ 105.0\ 105.0\ 105.0\ 105.0\ 105.0\ 105.0\ 105.0\ 105.0\ 105.0\ 105.0\ 105.0\ 105.0\ 105.0\ 105.0\ 105.0\ 105.0\ 105.0\ 105.0\ 105.0\ 105.0\ 105.0\ 105.0\ 105.0\ 105.0\ 105.0\ 105.0\ 105.0\ 105.0\ 105.0\ 105.0\ 105.0\ 105.0\ 105.0\ 105.0\ 105.0\ 105.0\ 105.0\ 105.0\ 105.0\ 105.0\ 105.0\ 105.0\ 105.0\ 105.0\ 105.0\ 105.0\ 105.0\ 105.0\ 105.0\ 105.0\ 105.0\ 105.0\ 105.0\ 105.0\ 105.0\ 105.0\ 105.0\ 105.0\ 105.0\ 105.0\ 105.0\ 105.0\ 105.0\ 105.0\ 105.0\ 105.0\ 105.0\ 105.0\ 105.0\ 105.0\ 105.0\ 105.0\ 105.0\ 105.0\ 105.0\ 105.0\ 105.0\ 105.0\ 105.0\ 105.0\ 105.0\ 105.0\ 105.0\ 105.0\ 105.0\ 105.0\ 105.0\ 105.0\ 105.0\ 105.0\ 105.0\ 105.0\ 105.0\ 105.0\ 105.0\ 105.0\ 105.0\ 105.0\ 105.0\ 105.0\ 105.0\ 105.0\ 105.0\ 105.0\ 105.0\ 105.0\ 105.0\ 105.0\ 105.0\ 105.0\ 105.0\ 105.0\ 105.0\ 105.0\ 105.0\ 105.0\ 105.0\ 105.0\ 105.0\ 105.0\ 105.0\ 105.0\ 105.0\ 105.0\ 105.0\ 105.0\ 105.0\ 105.0\ 105.0\ 105.0\ 105.0\ 105.0\ 105.0\ 105.0\ 105.0\ 105.0\ 105.0\ 105.0\ 105.0\ 105.0\ 105.0\ 105.0\ 105.0\ 105.0\ 105.0\ 105.0\ 105.0\ 105.0\ 105.0\ 105.0\ 105.0\ 105.0\ 105.0\ 105.0\ 105.0\ 105.0\ 105.0\ 105.0\ 105.0\ 105.0\ 105.0\ 105.0\ 105.0\ 105.0\ 105.0\ 105.0\ 105.0\ 105.0\ 105.0\ 105.0\ 105.0\ 105.0\ 105.0\ 105.0\ 105.0\ 105.0\ 105.0\ 105.0\ 105.0\ 105.0\ 105.0\ 105.0\ 105.0\ 105.0\ 105.0\ 105.0\ 105.0\ 105.0\ 105.0\ 105.0\ 105.0\ 105.0\ 105.0\ 105.0\ 105.0\ 105.0\ 105.0\ 105.0\ 105.0\ 105.0\ 105.0\ 105.0\ 105.0\ 105.0\ 105.0\ 105.0\ 105.0\ 105.0\ 105.0\ 105.0\ 105.0\ 105.0\ 105.0\ 105.0\ 105.0\ 105.0\ 105.0\ 105.0\ 105.0\ 105.0\ 105.0\ 105.0\ 105.0\ 105.0\ 105.0\ 105.0\ 105.0\ 105.0\ 105.0\ 105.0\ 105.0\ 105.0\ 105.0\ 105.0\ 105.0\ 105.0\ 105.0\ 105.0\ 105.0\ 105.0\ 105.0\ 105.0\ 105.0\ 105.0\ 105.0\ 105.0\ 105.0\ 105.0\ 105.0\ 105.0\ 105.0\ 105.0\ 105.0\ 105.0\ 105.0\ 105.0\ 105.0\ 105.0\ 105.0\ 105.0\ 105.0\ 105.0\ 105.
  160.0 159.0 157.4 155.9 154.7 153.9 153.1 152.3 151.6 150.8 150.0 149.2 148.4 147.7 146.9 146.1 145.3 144.5 143.8 142.6 141.0 140.0
 160.0\ 159.0\ 157.4\ 155.9\ 154.7\ 153.9\ 153.1\ 152.3\ 151.6\ 150.8\ 150.0\ 149.2\ 148.4\ 147.7\ 146.9\ 146.1\ 145.3\ 144.5\ 143.8\ 142.6\ 141.0\ 140.0\ 160.0\ 159.0\ 157.4\ 155.9\ 154.7\ 153.9\ 153.1\ 152.3\ 151.6\ 150.8\ 150.0\ 149.2\ 148.4\ 147.7\ 146.9\ 146.1\ 145.3\ 144.5\ 143.8\ 142.6\ 141.0\ 140.0
  160.0 159.0 157.4 155.9 154.7 153.9 153.1 152.3 151.6 150.8 150.0 149.2 148.4 147.7 146.9 146.1 145.3 144.5 143.8 142.6 141.0 140.0
  160.0 159.0 157.4 155.9 154.7 153.9 153.1 152.3 151.6 150.8 150.0 149.2 148.4 147.7 146.9 146.1 145.3 144.5 143.8 142.6 141.0 140.0
  160.0 159.0 157.4 155.9 154.7 153.9 153.1 152.3 151.6 150.8 150.0 149.2 148.4 147.7 146.9 146.1 145.3 144.5 143.8 142.6 141.0 140.0
                  Ω
                             0.0412
                                                                                                                               ; maximum ET rate, stress period 1
                  0
                                    15.
                                                                                                                                extinction depth
                                                                                    0 ; input options INSURF,INEVTR,INEXDP,INIEVT, stress period 2
                  Ω
                             0.0141
                                                                                                                              ; maximum ET rate, stress period 2
```

Listing of Input Data for Recharge Package

Input for the Recharge Package (RCH) follows the column headings below. The input consists of 5 records (lines). Input for the package is read from FORTRAN unit number 12, as specified in the namefile.

			Colu	mn Numbers			
1	2	3	4	5	6	7	8
3456789012	345678901234	5678901234	5678901234	456789012345	678901234	5678901234	567890
3	0			; RCH input	t - NRCHOP,I	RCHCB	
1	0			; input optio	ns INRECH,I	NIRCH, stress	period 1
0	0.0000			; recharge ra	ate, stress peri	od 1	
1	0			; input optio	ons INRECH,I	NIRCH, stress	period 2
0	0.0116			. raaharaa ra	ate, stress peri	nd 2	-

Listing of Input Data for Strongly-Implicit Procedure Package

Input for the Strongly-Implicit Procedure Package (SIP) follows the column headings below. The input consists of 2 records (lines). Input for the package is read from FORTRAN unit number 13, as specified in the namefile.

			Colum	n Numbers			
1	2	3	4	5	6	7	8
23456789012	345678901234	5678901234	5678901234	5678901234	156789012345	6789012345	567890
500	5				; SIP input	- MXITER,NP	ARM

Listing of Input Data for the Flow and Head Boundary Package

Input for the Flow and Head Boundary Package (FHB) follows the column headings below. The input consists of 374 records (lines). Input for the package is read from FORTRAN unit number 21, as specified in the namefile. The fourth column in the list of boundary head values is not used by MODFLOW but may be used by MOC3D.

			Со	lumn Numbers	;		
1	2	3	4	5	6	7	8
123456789012	34567890123	345678901234	15678901	234567890123	45678901234	1567890123	4567890
1	0	370	0	0	0	0 ; Fl	HB input
21	1.0	1			; sii	nulation times	for input
0.0							
21	1.0	1				; boundary he	ad values
1	1	1	64	160.00			
1	2	1	64	160.00			
1	3	1	64	160.00			
1	4	1	64	160.00			
(162 records	have been	omitted ass	igning h	neads in all	layers on	the west a	and east boundaries
to 160 and 1	.40 feet, re	espectively.)				
5	14	22	64	140.00			
5	15	22	64	140.00			
5	16	22	64	140.00			
5	17	22	64	140.00			
1	1	2	64	158.85			
1	1	3	64	157.31			

1	1	4	64	155.77	
1	1	5	64	154.62	
(192 records have	been omit	ted assi	gning	specified heads	across the northern and southern
boundaries in all	layers by	linear	interp	oolation between	160 and 140 feet.)
5	17	18	64	144.62	
5	17	19	64	143.85	
5	17	20	64	142.69	
5	17	21	64	141.15	

Listing of Input Data for the Lake Package

Input for the Lake Package (LAK) follows the column headings below. The input consists of 65 records (lines). Input for the package is read from FORTRAN unit number 16, as specified in the namefile.

Column Numbers

		1				2			3			4		211111	Ivui	5	LB		6		7
234	567		123	456	789		345	678		.234	567			456	789		345	678		234	56789012345678
		4				0														t - N	LAKES,ILKCB
	0	.00															-	HET			
		5.0																			blake 1
		5.0																			blake 2
		5.0																			blake 3
	11	5.0																			blake 4
		1				0			0												otions for stress period
		16					213									3					rray, layer 1
0	0	0	0	0	0	0	0	0	0	0	0	0	0	0	0	0	0	0	0	0	0
0	0	0	0	0	0	0	0	0	0	0	0	0	0	0	0	0	0	0	0	0	0
0	0	0	0	0	0	0	0	0	0	0	0	0	0	0	0	0	0	0	0	0	0
0	0	0	0	0	0	0	0	0	0	0	0	0	0	0	0	0	0	0	0	0	0
0	0	0	0	0	0	0	0	0	0	0	0	0	0	0	0	0	0	0	0	0	0
0	0	0	0	0	0	0	0	0	0	0	0	0	0	0	0	0	0	0	0	0	0
0	0	0	0	2	2	2	0	1	1	1	1	1	0	0	0	0	0	0	0	0	0
0	0	0	0	2	2	2	0	1	1	1	1	1	0	3	3	0	4	4	0	0	0
0	0	0	0	2	2	2	1	1	1	1	1	1	1	3	3	3	4	4	0	0	0
0	0	0	0	2	2	2	0	1	1	1	1	1	0	3	3	0	4	4	0	0	0
0	0	0	0	2	2	2	0	1	1	1	1	1	0	0	0	0	0	0	0	0	0
0	0	0	0	-	0		-	-	0	0	0	-	0	0	-	-	0	0	-	-	0
0	0	0	0	0	0	0	0	0	0	0	0	0	0	0	0	0	0	0	0	0	0
0	0	0	0	0	0	0	0	0	0	0	0	0	0	0	0	0	0	0	0	0	0
0	0	0	0	0	0	0	0	0	0	0	0	0	0	0	0	0	0	0	0	0	0
0	0	0	0	0	0	0	0	0	0	0	0	0	0	0	0	0	0	0	0	0	0
U	U	16	U	U	U	-	413		U	U	U	U	U	U	U	3	-	-	-	-	array, layer 2
0	0	0	0	0	0	0	0	0	0	0	0	0	0	0	0	0	0	0	0	0	0
0	0	0	0	0	0	0	0	0	0	0	0	0	0	0	0	0	0	0	0	0	0
0	0	0	0	0	0	0	0	0	0	0	0	0	0	0	0	0	0	0	0	0	0
0	0	0	0	0	0	0	0	0	0	0	0	0	0	0	0	0	0	0	0	0	0
0	0	0	0	0	0	0	0	0	0	0	0	0	0	0	0	0	0	0	0	0	0
0	0	0	0	0	0	0	0	0	0	0	0	0	0	0	0	0	0	0	0	0	0
0	0	0	0	0	0	0	0	0	0	0	0	0	0	0	0	0	0	0	0	0	0
0	0	0	0	0	2	0	0	0	1	1	1	0	0	3	3	0	4	4	0	0	0
0	0	0	0	0	2	2	0	1	1	1	1	1	0	3	3	0	4	4	0	0	0
0	0	0	0	0	2	0	0	0	1	1	1	0	0	0	0	0	0	0	0	0	0
0	0	0	0	0	0	0	0	0	0	0	0	0	0	0	0	0	0	0	0	0	0
0	0	0	0	0	0	0	0	0	0	0	0	0	0	0	0	0	0	0	0	0	0
٥	0	٥	0	0	0	٥	٥	٥	0	٥	0	0	0	0	٥	٥	0	٥	٥	0	0

0	0	0	0	0	0	0	0	0	0	0	0	0	0	0	0	0	0	0	0	0	0				
0	0	0	0	0	0	0	0	0	0	0	0	0	0	0	0	0	0	0	0	0	0				
0	0	0	0	0	0	0	0	0	0	0	0	0	0	0	0	0	0	0	0	0	0				
0	0	0	0	0	0	0	0	0	0	0	0	0	0	0	0	0	0	0	0	0	0				
		0				0												; lak	e po	sitioı	n arra	y, lay	er 3		
		0				0															n arra				
		0				0															n arra				
		0			0.1	.0												; lak	ebed	lleak	ance	array	y, laye	er 1	
		0			0.1	. 0												; lak	ebed	leak	cance	array	, laye	er 2	
		0			0.1	. 0															cance	•	•		
		0			0.1	. 0															cance	•	•		
		0			0.1	. 0															cance	•	•		
		2																			oales	_		-	
3		1		2		3															2 and			-	
		2.			110	١.												,			ns for				. 3
2		3		4																	4 in la			ı 2	
		8.																			n for s				
	.00				041				.0			0.0					_				ithdra				
	.00				041				.0			0.0									ithdra				
	.00				041				.0			0.0					_				ithdra				
0	.00			0.	041			0	.0			0.0					_				ithdra				
		-1				0			0								_		_	_	ons f		_		
	.01				010				.0			0.0									ithdra				
	.01				010				.0			0.0					_				ithdra				
	.01				010				.0			0.0					_				ithdra				
0	.01	.16		0.	010	13		0	.0			0.0				; rec	harg	e,ET	runo,	off,w	ithdra	awal	rates,	, subl	ake 4

Listing of Input Data for the Output-Control Package

Input for the Output-Control Package (OC) follows the column headings below. The input consists of 241 records (lines). Input for the package is read from FORTRAN unit number 17, as specified in the namefile.

			Co	lumn 1	Numbers			
1	2	3	4		5	6	7	
123456789012	345678901234	5678901234	56789012	234567	7890123456	78901234	56789012345	6789
-14	9	18	19		; formattin	g and file un	nit options	
0	0	0	1	1	; output op	tions, time s	step 1	
0	0	0	0		; head-drav	wdown print	file options, tin	ne step
0	0	0	1	2	; time step	2		
0	0	0	0					
0	0	0	1	3	; time step	3		
0	0	0	0					
0	0	0	1	4	; time step	4		
0	0	0	0		_			
0	0	0	1	5	; time step	5		
0	0	0	0		_			
0	0	0	1	6	; time step	6		
0	0	0	0		_			
0	0	0	1	7	; time step	7		
0	0	0	0		_			
0	0	0	1	8	; time step	8		
0	0	0	0		_			
0	0	0	1	9	; time step	9		
0	0	0	0					
1	1	1	1	10	; time step	10		
0	0	0	0					
0	0	0	0					

```
0
       0
             0
          0
       0
                               0
       1
                      0
(The previous 24 lines are repeated 9 more times.)
```

Selected Pages from Printed Results for Test Simulation 3

```
(Sublake definition output from LAK3RP)
```

NUMBER OF CONNECTED LAKE SYSTEMS IN SIMULATION IS 2

SYSTEM 1

NUMBER OF LAKES IN SYSTEM 3 CENTER LAKE NUMBER 1

SUBLAKE NUMBER SILL ELEVATION

112.00 110.00

SYSTEM 2

NUMBER OF LAKES IN SYSTEM 2 CENTER LAKE NUMBER 3

SUBLAKE NUMBER SILL ELEVATION

108.00

READ DATA FOR 2 LAKE SYSTEMS

LAKE	PRECIP	EVAP	RUNOFF	WITHDRAW	BOTTOM	AREA	
1	.0000	.0412	.00	.00	97.00	6750000.	
2	.0000	.0412	.00	.00	97.00	3750000.	
3	.0000	.0412	.00	.00	97.00	1750000.	
4	.0000	.0412	.00	.00	97.00	1500000.	

(Output for time step 15, stress period 1 - all 4 sublakes are connected)

6 ITERATIONS FOR TIME STEP 15 IN STRESS PERIOD 1

MAXIMUM HEAD CHANGE FOR EACH ITERATION:

HEAD CHANGE HEAD CHANGE HEAD CHANGE HEAD CHANGE LAYER, ROW, COL ______ .2868 .3765E-01 1.155 .1988E-02 (1, 3, 2) (5, 10, 2) (5, 9, 2) (4, 11, 2) (4, 11, 3) -.2413E-04 (1, 10, 8)

TIME STEP 15 NUMBER OF CONNECTED LAKES IS 4 TOTAL AREA = .137500000D+08

	SURFACE	SILL	WATER BUDG	ET STAGE	CORRECTED	LAKE VOLUME
LAKE	AREA	ELEVATION	STAGE	CORRECTION	STAGE	CORRECTION
1	.67500E+07	-99999.00	112.39	.01	112.40	86448.
2	.37500E+07	112.00	112.41	01	112.40	-27962.
3	.17500E+07	110.00	112.39	.01	112.40	21318.
4	.15000E+07	108.00	112.46	05	112.40	-79804.

0 LAKE CELLS ARE DRY.

PERIOD 1 TIME STEP 15 TIME STEP LENGTH 5.3639E+00 PERIOD TIME 6.5955E+01 TOTAL SIMULATION TIME 6.5955E+01

(Output for time step 15, stress period 1 - Water budget for lakes)

HYDROLOGIC BUDGET SUMMARIES FOR SIMULATED LAKES

LAKE STAGE PRECIP EVAP RUNOFF

1 112.40 .00000 .14917E+07 .00000 2 112.40 .00000 .82873E+06 .00000 3 112.40 .00000 .38674E+06 .00000 4 112.40 .00000 .33149E+06 .00000

	GROUN	D WATER	SURFACE WATER					
LAKE	INFLOW	OUTFLOW	INFLOW	OUTFLOW				
1	.10318E+06	23630.	.00000	.00000				
2	.12709E+06	7073.2	.00000	.00000				
3	27798.	6138.4	.00000	.00000				
4	.11765E+06	1017.5	.00000	.00000				

	WATER	CONNECTED LAKE	UPDATED	TIME-STEP	STAGE	CHANGE
LAKE	USE	INFLUX	VOLUME	SURFACE AREA	TIME STEP	CUMULATIVE
1	.00000	86448.	.63963E+08	.67500E+07	19643	-2.5980
2	.00000	-27962.	.30257E+08	.37500E+07	19643	-2.5980
3	.00000	21318.	.19453E+08	.17500E+07	19643	-2.5980
4	.00000	-79804.	.18103E+08	.15000E+07	19643	-2.5980

1 CONNECTED LAKE SETS

4 LAKES: 1 2 3 4

(Output for time step 20, stress period 1 - sublakes 1, 3, and 4 are connected)

6 ITERATIONS FOR TIME STEP 20 IN STRESS PERIOD 1

MAXIMUM HEAD CHANGE FOR EACH ITERATION:

HEAD CHANGE HEAD CHANGE HEAD CHANGE HEAD CHANGE HEAD CHANGE LAYER, ROW, COL LA

.2314E-04 (1, 10, 14)

TIME STEP 20 NUMBER OF CONNECTED LAKES IS 3 TOTAL AREA = .100000000D+08

1			ELEVATION	STAGE	CORRECTION		E CO	AKE VOLUME ORRECTION
	.675		-99999.00					
3	.175	00E+07	110.00	111.35	.01	111.3	6 23	3564.
4			108.00					
ERIOD ERIOD	TIME	TIME 9.5288E+	E DRY. E STEP 20 +01 TOTA 20, stress	AL SIMULAT	CION TIME	9.5288E	+01)
HY	DROLOGI		Γ SUMMARIES	FOR SIMUI	LATED LAKES			
AKE	STAGE			AP F	RUNOFF			
1 1	11.36	.00000	17293E 17293E 196072E	2+07 .000	000			
	.11.41			:+06 .000 :+06 .000				
	.11.36							
			.3042)E TER					
AKE			TER JTFLOW					
			5100					
			2.1 .00					
			2.0 .00					
4 .	20490E+	06 348.	.49 .00	0000	.00000			
								STAGE CHANGE
AKE								STEP CUMULATIV -3.6401
	.00000							-3.6401 -3.5882
								-3.6401
4								-3.6401
3 LA utput		1 3 4	1	_	_		and 4 a	are connected)
			FOR EACH ITE					
LAYER	R, ROW, CO	L LAYER,	O CHANGE H	ER,ROW,CO	OL LAYER, ROV	W,COL L	AYER, ROV	W,COL
(1, 	6385	.1) (5, 4	L952 15, 5) (.4259E-0	.1994	4E-02	.2830	0E-03

	SURFACE	SILL V	WATER BUDG	ET STAGE	CORRECTED	LAKE VOLUME
LAKE	AREA	ELEVATION	STAGE	CORRECTION	STAGE	CORRECTION
3	.17500E+07	-99999.00	109.23	.11	109.34	.19335E+06
4	.15000E+07	108.00	109.47	13	109.34	19335E+06

0 LAKE CELLS ARE DRY.

PERIOD 1 TIME STEP 30 TIME STEP LENGTH 8.3568E+00 PERIOD TIME 1.6871E+02 TOTAL SIMULATION TIME 1.6871E+02

(Output for time step 30, stress period 1 - Water budget for lakes)

HYDROLOGIC BUDGET SUMMARIES FOR SIMULATED LAKES

LAKE	STAGE	PRECIP	EVAP	RUNOFF	
1	108.83	.00000	.23240E+07	.00000	
2	109.44	.00000	.12911E+07	.00000	
3	109.34	.00000	.60253E+06	.00000	
4	109.34	.00000	.51645E+06	.00000	

	GROUN	D WATER	SURF.	SURFACE WATER		
LAKE	INFLOW	OUTFLOW	INFLOW	OUTFLOW		
1	.37453E+06	.00000	.00000	.00000		
2	.58648E+06	8988.2	.00000	.00000		
3	.10058E+06	2634.7	.00000	.00000		
4	.44297E+06	.00000	.00000	.00000		

	WATER	CONNECTED LAKE	UPDATED	TIME-STEP	STAGE	CHANGE
LAKE	USE	INFLUX	VOLUME	SURFACE AREA	TIME STEP	CUMULATIVE
1	.00000	.00000	.39855E+08	.67500E+07	28882	-6.1697
2	.00000	.00000	.19165E+08	.37500E+07	19028	-5.5560
3	.00000	.19335E+06	.14102E+08	.17500E+07	17788	-5.6560
4	.00000	19335E+06	.13516E+08	.15000E+07	17788	-5.6560

¹ CONNECTED LAKE SETS

(Output for time step 40, stress period 1 - sublakes 3 and 4 are partly connected, lake 4 stage has to be readjusted to the sill elevation between lakes 3 and 4.)

7 ITERATIONS FOR TIME STEP 40 IN STRESS PERIOD 1

MAXIMUM HEAD CHANGE FOR EACH ITERATION:

```
HEAD CHANGE HEAD CHANGE HEAD CHANGE HEAD CHANGE LAYER, ROW, COL LAYER, ROW, CO
```

TIME STEP 40 NUMBER OF CONNECTED LAKES IS 2 TOTAL AREA = .325000000D+07

READJUST STAGE OF LAKE 4 TO LAKE 4 SILL ELEVATION BY -.02 TO 108.00

² LAKES: 3 4

```
SURFACE SILL WATER BUDGET STAGE CORRECTED LAKE VOLUME
                 ELEVATION STAGE CORRECTION STAGE
         AREA
 LAKE
                                                      CORRECTION
       .17500E+07 -99999.00
                            107.07
                                   .02 107.08
       .15000E+07 108.00 108.02
                                     -.02 108.00 -32684.
______
    SECTIONS OF THE LAKE BOTTOM HAVE BECOME DRY. THE DRY SECTIONS
   LIE ABOVE THE FOLLOWING 16 AQUIFER CELLS (LAYER, ROW, COLUMN):
    (2, 9, 8) (2, 7, 9) (2, 8, 9) (2, 10, 9) (2, 11, 9)
    ( 2, 7, 10) ( 2, 11, 10) ( 2, 7, 11) ( 2, 11, 11) ( 2, 7, 12)
      2, 11, 12) ( 2, 7, 13) ( 2, 8, 13) ( 2, 10, 13) ( 2, 11, 13)
    ( 2, 9, 14) (
PERIOD 1 TIME STEP 40
                              TIME STEP LENGTH 1.1231E+01
PERIOD TIME 2.6739E+02 TOTAL SIMULATION TIME 2.6739E+02
(Output for time step 40, stress period 1 - Water budget for lakes)
    HYDROLOGIC BUDGET SUMMARIES FOR SIMULATED LAKES
                      EVAP
LAKE STAGE PRECIP
                                RUNOFF
  1 104.90 .00000 .12725E+07 .00000
  2 107.73 .00000
                    .17352E+07 .00000
  3 107.08 .00000
                    .80975E+06 .00000
  4 108.00 .00000
                    .69407E+06 .00000
         GROUND WATER
                            SURFACE WATER
     GROUND WATER SURFACE WATER

INFLOW OUTFLOW INFLOW OUTFLOW
LAKE
  1 .00000
              .25022E+06 .00000 .00000
  2 .12194E+07 72561. .00000
                                  .00000
  3 .18414E+06 33960.
                        .00000
                                  .00000
  4 .72816E+06 1395.0
                        .00000
                                  .00000
      WATER CONNECTED LAKE UPDATED
                                      TIME-STEP
                                                      STAGE CHANGE
      USE INFLUX VOLUME SURFACE AREA TIME STEP CUMULAT.
.00000 .00000 .21715E+08 .27500E+07 -.55373 -10.103
.00000 .00000 .12737E+08 .37500E+07 -.15687 -7.2700
       USE
                            VOLUME SURFACE AREA TIME STEP CUMULATIVE
LAKE
  1
  2
     .00000
                           .10148E+08 .17500E+07 -.35822
  3
                32684.
                                                            -7.9153
                           .11500E+08 .15000E+07 .00000
               -32684.
  1 CONNECTED LAKE SETS
  2 LAKES: 3 4
(Output for time step 50, stress period 1 - no sublakes are connected )
   10 ITERATIONS FOR TIME STEP 50 IN STRESS PERIOD 1
MAXIMUM HEAD CHANGE FOR EACH ITERATION:
   HEAD CHANGE HEAD CHANGE HEAD CHANGE HEAD CHANGE
 LAYER, ROW, COL LAYER, ROW, COL LAYER, ROW, COL LAYER, ROW, COL LAYER, ROW, COL
______
    -.5516 .1684 .8048E-01
                                       .6869E-02 .2036E-01
 (3, 9, 6) (5, 10, 4) (2, 11, 5) (4, 5, 8) (2, 7, 5)
    .5936E-02 -.1302E-02 -.1050E-03 -.2227E-03 .8573E-05
 (2, 11, 5) (4, 7, 5) (4, 12, 7) (2, 8, 5) (5, 8, 7)
```

SECTIONS OF THE LAKE BOTTOM HAVE BECOME DRY. THE DRY SECTIONS LIE ABOVE THE FOLLOWING 30 AQUIFER CELLS (LAYER, ROW, COLUMN): (2, 7, 5) (2, 8, 5) (2, 9, 5) (2, 10, 5) (2, 11, 5) (2, 7, 6) (2, 11, 6) (2, 7, 7) (2, 8, 7) (2, 10, 7) (2, 11, 7) (2, 9, 8) (2, 7, 9) (2, 8, 9) (2, 10, 9) (2, 11, 9) (2, 7, 10) (2, 11, 10) (2, 7, 11) (2, 11, 11) (2, 7, 12) (2, 11, 12) (2, 7, 13) (2, 8, 13) (2, 10, 13)

(2, 11, 13) (2, 9, 14) (2, 10, 15) (2, 10, 16) (2, 9, 17)

PERIOD 1 TIME STEP 50 TIME STEP LENGTH 1.5093E+01 PERIOD TIME 4.0000E+02 TOTAL SIMULATION TIME 4.0000E+02

(Output for time step 50, stress period 1 - Water budget for lakes)

HYDROLOGIC BUDGET SUMMARIES FOR SIMULATED LAKES

KE CAVCE DEEGID EAND BINUER

LAKE	STAGE	PRECIP	EVAP	RUNOFI
1	99.17	.00000	.17101E+07	.00000
2	104.46	.00000	.62185E+06	.00000
3	102.61	.00000	.62185E+06	.00000
4	107.88	.00000	.93277E+06	.00000

	GROUN	SURFA	ACE WATER	
LAKE	INFLOW	OUTFLOW	INFLOW	OUTFLOW
1	.12830E+06	385.60	.00000	.00000
2	.17282E+06	.13012E+06	.00000	.00000
3	.23574E+06	43814.	.00000	.00000
4	.95637E+06	57487.	.00000	.00000

	WATER	CONNECTED LAKE	UPDATED	TIME-STEP	STAGE	CHANGE
LAKE	USE	INFLUX	VOLUME	SURFACE AREA	TIME STEP	CUMULATIVE
1	.00000	.00000	.59777E+07	.27500E+07	57531	-15.826
2	.00000	.00000	.74552E+07	.10000E+07	57912	-10.545
3	.00000	.00000	.56118E+07	.10000E+07	42994	-12.388
4	.00000	.00000	.11317E+08	.15000E+07	22591E-01	-7.1223

(Output for time step 50, stress period 1 - Table of aquifer heads in layer 5)

		HEAD I	N LAYER	5 AT	END OF	TIME S	TEP 50	IN STRESS	PERIO	D 1
	1	2	3	4	5	6	7	8	9	10
1	160.0	158.9	157.3	155.8	154.6	153.9	153.1	152.3	151.5	150.8
2	160.0	154.2	150.3	147.7	146.2	145.2	144.2	143.4	142.5	141.7
3	160.0	151.9	145.9	142.0	139.7	138.2	136.9	135.7	134.8	133.9
4	160.0	151.0	143.5	137.3	133.6	131.4	129.6	128.2	127.1	126.3
5	160.0	150.4	141.5	132.9	127.7	124.8	122.6	121.0	119.8	119.0
6	160.0	149.9	139.5	128.5	121.2	117.3	114.7	113.1	111.6	110.8
7	160.0	149.7	138.4	125.6	111.5	106.7	104.6	105.3	102.0	101.0
8	160.0	149.6	138.0	124.3	108.9	105.1	102.7	102.6	99.7	99.8
9	160.0	149.6	137.8	123.8	108.2	105.1	104.8	101.0	99.8	99.8
10	160.0	149.6	138.0	124.3	108.9	105.1	102.7	102.6	99.7	99.8
11	160.0	149.7	138.4	125.6	111.5	106.7	104.6	105.3	102.0	101.0
12	160.0	149.9	139.5	128.5	121.2	117.3	114.7	113.1	111.6	110.8
13	160.0	150.4	141.5	132.9	127.7	124.8	122.6	121.0	119.8	119.0
14	160.0	151.0	143.5	137.3	133.6	131.4	129.6	128.2	127.1	126.3
15	160.0	151.9	145.9	142.0	139.7	138.2	136.9	135.7	134.8	133.9
16	160.0	154.2	150.3	147.7	146.2	145.2	144.2	143.4	142.5	141.7
17	160.0	158.9	157.3	155.8	154.6	153.9	153.1	152.3	151.5	150.8

```
HEAD IN LAYER 5 AT END OF TIME STEP 50 IN STRESS PERIOD 1
 ______
                 13
                            15
                                       17
           12
                      14
                                  16
                                             18
1 150.0 149.2 148.5 147.7 146.9 146.1 145.4 144.6 143.9 142.7
    140.9 140.2 139.4 138.7 138.1 137.4 136.7 136.1 135.6 135.0
    133.2 132.6 132.1 131.7 131.4 131.1 130.8 130.6 130.5 130.7
    125.6 125.2 125.0 124.9 125.0 125.2 125.7 126.3 127.1 128.7
    118.5 118.3 118.4 118.7 119.2 119.9 120.9 122.2 123.9 126.9
    110.4 110.5 111.1 112.2 113.3 114.4 115.9 117.7 120.0 124.5
    100.8 101.0 102.1 105.9 107.6 108.8 110.7 112.5 114.9 122.1
  7
          99.8 99.7 102.7 103.2 103.3 106.4 108.0 108.4 120.4
  8
     99.8
          99.8 99.8 100.5 102.9 103.1 103.9 107.8 108.2 119.9
  9
     99.8
          99.8 99.6 102.3 102.2 103.3 106.4 108.1 108.6 120.4
 10
     99.8
     100.8 101.0 102.0 105.6 107.2 108.6 110.6 112.5 114.9 122.1
 11
 12
    110.4 110.5 111.0 112.1 113.2 114.3 115.8 117.7 120.0 124.5
 13 118.5 118.3 118.3 118.7 119.2 119.9 120.9 122.2 123.9 126.9
 14 125.6 125.2 125.0 124.9 125.0 125.2 125.7 126.3 127.1 128.7
 15 133.2 132.6 132.1 131.7 131.4 131.1 130.8 130.6 130.5 130.7
 16 140.9 140.2 139.4 138.7 138.1 137.4 136.7 136.1 135.6 135.0
 17 150.0 149.2 148.5 147.7 146.9 146.1 145.4 144.6 143.9 142.7
          HEAD IN LAYER 5 AT END OF TIME STEP 50 IN STRESS PERIOD 1
 ______
      21
           22
. . . . . . . . . . . . . . . . .
 1 141.1 140.0
  2 135.7 140.0
    133.2 140.0
  3
  4 132.4 140.0
  5
    131.9 140.0
    131.3 140.0
  6
    130.9 140.0
  7
    130.6 140.0
  8
  9
    130.6 140.0
 10
    130.6 140.0
    130.9 140.0
 11
 12 131.3 140.0
 13 131.9 140.0
 14 132.4 140.0
 15 133.2 140.0
 16 135.7 140.0
    141.1 140.0
 17
(Output for time step 50, stress period 1 - Water budget for aquifer showing lake seepage)
 VOLUMETRIC BUDGET FOR ENTIRE MODEL AT END OF TIME STEP 50 IN STRESS PERIOD 1
   CUMULATIVE VOLUMES L**3
                              RATES FOR THIS TIME STEP
                                                      L**3/T
   _____
                               ______
        IN:
                                        IN:
                                         STORAGE =
         STORAGE = 19953360.0000
                                                      43148.3100
     CONSTANT HEAD = 785145400.0000
                                     CONSTANT HEAD = 1477687.0000
                         .0000
                                       ET =
                                                           .0000
          ET =
         RECHARGE =
                          .0000
                                        RECHARGE =
                                                           .0000
```

SPECIFIED FLOWS LAKE SEEPAGE		.0000 5259858.0000	SPECIFIED FLOWS LAKE SEEPAGE		.0000 15358.1200
TOTAL IN	=	810358600.0000	TOTAL IN	=	1536193.0000
OUT:			OUT:		
STORAGE	=	478363700.0000	STORAGE	=	272927.2000
CONSTANT HEAD	=	.0000	CONSTANT HEAD	=	.0000
ET	=	276949500.0000	ET	=	1164335.0000
RECHARGE	=	.0000	RECHARGE	=	.0000
SPECIFIED FLOWS	=	.0000	SPECIFIED FLOWS	=	.0000
LAKE SEEPAGE	=	55048350.0000	LAKE SEEPAGE	=	98932.7300
TOTAL OUT	=	810361600.0000	TOTAL OUT	=	1536195.0000
IN - OUT	=	-3008.0000	IN - OUT	=	-2.1250
PERCENT DISCREPANCY	=	.00	PERCENT DISCREPANCY	=	.00

(Output for time step 50, stress period 1 - Time summary)

TIME SUMMARY AT END OF TIME STEP 50 IN STRESS PERIOD 1

		SECONDS	MINUTES	HOURS	DAYS	YEARS
TIME	STEP LENGTH	1.30407E+06	21734.	362.24	15.093	4.13234E-02
STRESS	PERIOD TIME	3.45599E+07	5.75999E+05	9600.0	400.00	1.0951
	TOTAL TIME	3.45599E+07	5.75999E+05	9600.0	400.00	1.0951

(Output for time step 25, stress period 2 - sublakes 1, 3, and 4 are partly connected, stages of sublakes 3 and 4 have to be readjusted to the sill elevation between center lake 1 and sublake 3)

10 ITERATIONS FOR TIME STEP 25 IN STRESS PERIOD 2

MAXIMUM HEAD CHANGE FOR EACH ITERATION:

```
HEAD CHANGE HEAD CHANGE HEAD CHANGE HEAD CHANGE LAYER,ROW,COL LAYER,ROW,
```

HEAD/DRAWDOWN PRINTOUT FLAG = 0 TOTAL BUDGET PRINTOUT FLAG = 0 CELL-BY-CELL FLOW TERM FLAG = 1

OUTPUT FLAGS FOR ALL LAYERS ARE THE SAME:

HEAD DRAWDOWN HEAD DRAWDOWN
PRINTOUT PRINTOUT SAVE SAVE

0 0 0 0

TIME STEP 25 NUMBER OF CONNECTED LAKES IS 3 TOTAL AREA = .600000000D+07

READJUST STAGE OF LAKE 3 TO LAKE 3 SILL ELEVATION BY -.15 TO 110.00 READJUST STAGE OF LAKE 4 TO LAKE 3 SILL ELEVATION BY -.53 TO 110.00

	SURFACE	SILL	WATER BUDGI	ET STAGE	CORRECTED	LAKE VOLUME	
LAKE	AREA	ELEVATION	STAGE	CORRECTION	STAGE	CORRECTION	
1	.27500E+07	-99999.00	102.96	.39	103.35	.10618E+07	
3	.17500E+07	110.00	110.15	15	110.00	26405E+06	
4	.15000E+07	108.00	110.53	53	110.00	79770E+06	
							-

SECTIONS OF THE LAKE BOTTOM HAVE BECOME DRY. THE DRY SECTIONS

LIE ABOVE THE FOLLOWING 16 AQUIFER CELLS (LAYER, ROW, COLUMN):

```
    ( 2, 9, 8)
    ( 2, 7, 9)
    ( 2, 8, 9)
    ( 2, 10, 9)
    ( 2, 11, 9)

    ( 2, 7, 10)
    ( 2, 11, 10)
    ( 2, 7, 11)
    ( 2, 11, 11)
    ( 2, 7, 12)

    ( 2, 11, 12)
    ( 2, 7, 13)
    ( 2, 8, 13)
    ( 2, 10, 13)
    ( 2, 11, 13)
```

(2, 9, 14) (

PERIOD 2 TIME STEP 25 TIME STEP LENGTH 7.2087E+00 PERIOD TIME 1.2929E+02 TOTAL SIMULATION TIME 5.2929E+02

(Output for time step 25, stress period 2 - Water budget for lakes)

HYDROLOGIC BUDGET SUMMARIES FOR SIMULATED LAKES

LAKE	STAGE	PRECIP	EVAP	RUNOFF	
1	103.35	.22996E+06	.20419E+06	.00000	
2	111.57	.31358E+06	.27844E+06	.00000	
3	110.00	.14634E+06	.12994E+06	.00000	
4	110.00	.12543E+06	.11137E+06	.00000	

	GROUN	D WATER	SURF	SURFACE WATER		
LAKE	INFLOW	OUTFLOW	INFLOW	OUTFLOW		
1	.63164E+06	.00000	.00000	.00000		
2	.15617E+07	45042.	.00000	.00000		
3	.26358E+06	15925.	.00000	.00000		
4	.78366E+06	.00000	.00000	.00000		

	WATER	CONNECTED LAKE	UPDATED	TIME-STEP	STAGE	CHANGE
LAKE	USE	INFLUX	VOLUME	SURFACE AREA	TIME STEP	CUMULATIVE
1	.00000	.10618E+07	.17451E+08	.27500E+07	.62516	-11.654
2	.00000	.00000	.27151E+08	.37500E+07	.41383	-3.4264
3	.00000	26405E+06	.15250E+08	.17500E+07	.00000	-5.0000
4	.00000	79770E+06	.14500E+08	.15000E+07	.00000	-5.0000

1 CONNECTED LAKE SETS

3 LAKES: 1 3 4

(Output for time step 30, stress period 2 - sublakes 1, 2, 3, and 4 are partly connected, stages of sublakes 3 and 4 have to be readjusted to the sill elevation between center lake 1 and sublake 3, and the stage of sublake 2 has to be readjusted to the sill elevation between center lake 1 and sublake 2)

6 ITERATIONS FOR TIME STEP 30 IN STRESS PERIOD 2

126 Documentation of a Computer Program to Simulate Lake-Aquifer Interaction Using the MODFLOW Ground-Water Flow Model and the MOC3D Solute-Transport Model

MAXIMUM HEAD CHANGE FOR EACH ITERATION:

| HEAD CHANGE |
|-----------------|-----------------|-----------------|-----------------|-----------------|
| LAYER, ROW, COL |
| | | | | |
| -5.184 | 3926 | 7625E-01 | .3845E-02 | .7010E-03 |

(2, 7, 9) (5, 11, 8) (5, 11, 9) (4, 6, 8) (3, 7, 9) -.6898E-04

(3, 7, 16)

TOTAL AREA = .137500000D+08 TIME STEP 30 NUMBER OF CONNECTED LAKES IS 4

READJUST STAGE OF LAKE 2 TO LAKE 2 SILL ELEVATION BY -.52 TO 112.00 READJUST STAGE OF LAKE 3 TO LAKE 3 SILL ELEVATION BY -.24 TO 110.00 READJUST STAGE OF LAKE 4 TO LAKE 3 SILL ELEVATION BY -.68 TO 110.00

	SURFACE	SILL	WATER BUDG	ET STAGE	CORRECTED	LAKE VOLUME
LAKE	AREA	ELEVATION	STAGE	CORRECTION	STAGE	CORRECTION
1	.67500E+07	-99999.00	108.33	.50	108.83	.33819E+07
2	.37500E+07	112.00	112.52	52	112.00	19323E+07
3	.17500E+07	110.00	110.24	24	110.00	42673E+06
4	.15000E+07	108.00	110.68	68	110.00	10228E+07

0 LAKE CELLS ARE DRY.

PERIOD 2 TIME STEP 30 TIME STEP LENGTH 8.3568E+00 PERIOD TIME 1.6871E+02 TOTAL SIMULATION TIME 5.6871E+02

(Output for time step 30, stress period 2 - Water budget for lakes)

HYDROLOGIC BUDGET SUMMARIES FOR SIMULATED LAKES

PRECIP EVAP LAKE STAGE 1 108.83 .65434E+06 .58101E+06 .00000

2 112.00 .36352E+06 .32278E+06 .00000 3 110.00 .16964E+06 .15063E+06 .00000

4 110.00 .14541E+06 .12911E+06 .00000

SURFACE WATER GROUND WATER LAKE INFLOW OUTFLOW INFLOW OUTFLOW 1 .17654E+07 88.820 .00000 .00000 2 .19307E+07 39088. .00000 .00000

 3
 .41820E+06
 10482.
 .00000
 .00000

 4
 .10065E+07
 .00000
 .00000
 .00000

	WATER	CONNECTED LAKE	UPDATED	TIME-STEP	STAGE	CHANGE
LAKE	USE	INFLUX	VOLUME	SURFACE AREA	TIME STEP	CUMULATIVE
1	.00000	.33819E+07	.39856E+08	.67500E+07	.77341	-6.1695
2	.00000	19323E+07	.28750E+08	.37500E+07	.00000	-3.0000
3	.00000	42673E+06	.15250E+08	.17500E+07	.00000	-5.0000
4	.00000	10228E+07	.14500E+08	.15000E+07	.00000	-5.0000

1 CONNECTED LAKE SETS

4 LAKES: 1 2 3 4

(Output for time step 40, stress period 2 - all sublakes are connected once again)

6 ITERATIONS FOR TIME STEP 40 IN STRESS PERIOD 2

MAXIMUM HEAD CHANGE FOR EACH ITERATION:

HEAD CHANGE HEAD CHANGE HEAD CHANGE HEAD CHANGE HEAD CHANGE LAYER, ROW, COL LA

TIME STEP 40 NUMBER OF CONNECTED LAKES IS 4 TOTAL AREA = .137500000D+08

	SURFACE	\mathtt{SILL}	WATER BUDG	ET STAGE	CORRECTED	LAKE VOLUME	
LAKE	AREA	ELEVATION	I STAGE	CORRECTION	STAGE	CORRECTION	
1	.67500E+07	-99999.00	114.03	.21	114.24	.14093E+07	
2	.37500E+07	112.00	114.54	29	114.24	11010E+07	
3	.17500E+07	110.00	114.10	.15	114.24	.25621E+06	
4	.15000E+07	108.00	114.62	38	114.24	56449E+06	

0 LAKE CELLS ARE DRY.

PERIOD 2 TIME STEP 40 TIME STEP LENGTH 1.1231E+01 PERIOD TIME 2.6739E+02 TOTAL SIMULATION TIME 6.6739E+02

(Output for time step 40, stress period 2 - Water budget for lakes)

HYDROLOGIC BUDGET SUMMARIES FOR SIMULATED LAKES

LAKE	STAGE	PRECIP	EVAP	RUNOF
1	114.24	.87938E+06	.78083E+06	.00000
2	114.24	.48854E+06	.43379E+06	.00000
3	114.24	.22799E+06	.20244E+06	.00000
4	114.24	.19542E+06	.17352E+06	.00000

	GROUN	D WATER	SURF	ACE WATER
LAKE	INFLOW	OUTFLOW	INFLOW	OUTFLOW
1	.17149E+07	.00000	.00000	.00000
2	.28363E+07	.00000	.00000	.00000
3	.55373E+06	.00000	.00000	.00000
4	.12587E+07	.00000	.00000	.00000

	WATER	CONNECTED LAKE	UPDATED	TIME-STEP	STAGE	CHANGE
LAKE	USE	INFLUX	VOLUME	SURFACE AREA	TIME STEP	CUMULATIVE
1	.00000	.14093E+07	.76384E+08	.67500E+07	.47741	75799
2	.00000	11010E+07	.37158E+08	.37500E+07	.47741	75799
3	.00000	.25621E+06	.22674E+08	.17500E+07	.47741	75799
4	.00000	56449E+06	.20863E+08	.15000E+07	.47741	75799

4 LAKES: 1 2 3 4

¹ CONNECTED LAKE SETS

		HEAD I	N LAYER	5 AT	END OF	TIME S	TEP 40 I	N STRES	S PERIC	D 2
			3							
1			157.3							
2	160.0	158.3	156.1	154.1	152.7	151.7	150.8	150.0	149.1	148.3
3	160.0	157.7	154.6	151.8	149.9	148.7	147.6	146.6	145.7	144.8
4	160.0	157.2	153.2	149.4	146.9	145.3	143.9	142.7	141.7	140.8
5	160.0	156.6	151.5	146.2	142.3	140.2	138.5	137.1	135.9	135.1
6	160.0	156.0	149.4	140.9	132.8	129.6	127.8	126.9	125.7	125.0
7	160.0		147.8		115.0		114.3	116.7		114.1
8	160.0		147.2		114.4		113.8		113.8	113.8
9	160.0		146.9		114.4		113.8	113.8		113.8
10	160.0	155.4		133.0				114.3		113.8
11	160.0	155.6		134.9		114.3		116.7		114.1
12	160.0		149.4	140.9				126.9	125.7	125.0
13	160.0		151.5		142.3	140.2			135.9	135.1
14	160.0		153.2 154.6		146.9		143.9		141.7	140.8
15 16	160.0 160.0		154.6		149.9 152.7		147.6 150.8	146.6	145.7 149.1	144.8 148.3
17	160.0		157.3		154.6		153.1		151.5	150.8
Ι,	100.0	130.9	137.3	133.0	134.0	133.7	133.1	132.3	131.3	130.0
		HEAD I	N LAYER	5 AT	END OF	TIME S'	TEP 40 I	N STRES	S PERIC	D 2
			13							
			148.5							
2	147.6	146.8	146.1	145.4	144.7	144.0	143.3	142.7	142.1	141.3
3	144.0	143.3	142.7	142.1	141.5	141.1	140.6		140.0	139.7
4	140.1	139.4	138.9	138.6	138.3	138.0	137.9	137.9	137.9	138.2
5	134.4	134.0	133.9	133.9		134.2		134.8	135.4	136.5
6	124.7	124.6	125.0	126.1	127.0	127.9		129.8	131.1	133.9
7	114.1	114.1	114.3	118.3	119.6	120.4		122.0	123.8	130.8
8	113.8	113.8	113.8	114.8	114.0	114.1		114.1	114.4	128.5
9	113.8		113.8		113.8		113.9	113.8		127.9
10	113.8		113.8		114.1		115.7		114.7 123.8	128.5
11 12	114.1 124.7		114.3 125.0		119.6 127.0		121.5 128.8	122.0 129.8		
13	134.4	134.0	133.9	133.9		134.2		134.8		136.5
14	140.1		138.9		138.3					138.2
15	144.0		142.7		141.5		140.6		140.0	139.7
16			146.1							141.3
17			148.5		146.9		145.4			
		неар т	IN LAYER	5 AT	END OF	TIME S	TEP 40 1	N STRES	S PERTO	2 תו
	21	22								
1	141.1	140.0								
2	140.3									
3	139.6									
4	139.0									
5	138.4									
6	137.6									
7	136.8	140.0								

```
8 136.4 140.0

9 136.2 140.0

10 136.4 140.0

11 136.8 140.0

12 137.6 140.0

13 138.4 140.0

14 139.0 140.0

15 139.6 140.0

16 140.3 140.0

17 141.1 140.0
```

(Output for time step 40, stress period 2 - Water budget for aquifer showing lake seepage)

VOLUMETRIC BUDGET FOR ENTIRE MODEL AT END OF TIME STEP 40 IN STRESS PERIOD 2

CUMULATIVE VOLUMES	L**3	RATES FOR THIS TIME STEE	L**3/T
			-
IN:		IN:	
STORAGE =	20724880.0000	STORAGE =	.0000
CONSTANT HEAD =	962339900.0000	CONSTANT HEAD =	410543.6000
ET =	.0000	ET =	.0000
RECHARGE =	451636400.0000	RECHARGE =	1653000.0000
SPECIFIED FLOWS =	.0000	SPECIFIED FLOWS =	.0000
LAKE SEEPAGE =	6545937.0000	LAKE SEEPAGE =	.0000
TOTAL IN =	1441247000.0000	TOTAL IN =	2063544.0000
OUT:		OUT:	
STORAGE =	773427300.0000	STORAGE =	462025.8000
CONSTANT HEAD =	202126.3000	CONSTANT HEAD =	2385.7580
ET =	493016800.0000	ET =	1032517.0000
RECHARGE =	.0000	RECHARGE =	.0000
SPECIFIED FLOWS =	.0000	SPECIFIED FLOWS =	.0000
LAKE SEEPAGE =	174604600.0000	LAKE SEEPAGE =	566621.4000
TOTAL OUT =	1441251000.0000	TOTAL OUT =	2063550.0000
IN - OUT =	-3840.0000	IN - OUT =	-6.5000
RCENT DISCREPANCY =	.00	PERCENT DISCREPANCY =	.00

(Output for time step 40, stress period 2 - Time summary)

TIME SUMMARY AT END OF TIME STEP 40 IN STRESS PERIOD 2

		SECONDS	MINUTES	HOURS	DAYS	YEARS
TIME	STEP LENGTH	9.70348E+05	16172.	269.54	11.231	3.07485E-02
STRESS	PERIOD TIME	2.31023E+07	3.85038E+05	6417.3	267.39	.73207
	TOTAL TIME	5.76622E+07	9.61037E+05	16017.	667.39	1.8272

APPENDIX 5

INPUT DATA SETS AND PRINTED RESULTS FOR TEST SIMULATION 4

This simulation demonstrates the capability of MODFLOW/MOC3D with the Lake Package to simulate solute transport into and out of a lake, as well as to calculate changes in the solute concentration in the lake over time. The simulation was performed for steady-state flow and transient transport calculations. Selected sections of several key input and output data files are shown below; gaps in the listings are indicated by an ellipsis. A complete set of these files will be made available for distribution over the internet. Contents of some files are enclosed in a border and explanations are noted outside of the border; for other files, explanations are included as comments following a semi-colon on the line being explained. Font sizes in the following listings are sometimes reduced so that lines will fit within page margins.

Listing of Input Data Sets for Test Simulation 4

```
LIST 10 testcase.lst
                                 Designates main output file for MODFLOW
      11 testcase.bas
                                 ← Basic input data for MODFLOW
BAS
                                 Output control data specifications
       12 testcase.oc
OC
       13 testcase.bcf
                                 ← Input for Block-Centered Flow Package
BCF
       14 testcase.rch
RCH
                                 ← Input for Recharge Package
LAK
       19 testcase.lak
                                ← Input data for Lake Package
GAGE
       22 testcase.gge
                                 ← Input data for Gage Package
SIP
       34 testcase.sip
                                 ← Input parameters for strongly-implicit procedure
                                 ← Solute-transport name file
CONC
       70 testcase.mcn
DATA 23 testcase.fhd
                                 Output file for calculated heads
DATA
       26 testcase.gs1
                                 ← Output file for gaging station 1 records
DATA
       27 testcase.gs2
                                 ← Output file for gaging station 2 records
  1
        \uparrow
               \uparrow
  1
        2
               3
```

- 1 Ftype (that is, the type of file)
- 2 Unit number (arbitrarily selected)
- 3 File name (name chosen to reflect contents of file)

Following is a listing of input data for the basic package (file name: testcase.bas).

Several arrays are read using standard MODFLOW array reading utilities, which open and close separate files for the particular array, as indicated. A representative example follows immediately after the listing for the basic package.

```
Column Numbers
                                                     5
                                                                6
Simplified model of Cape Cod sewage plume--lake package test case; begin BAS Input
                                                    ; second comment line
        36
              23
                                                    ; NLAY NROW NCOL NPER ITMUNI
FREE, CHTOCH
                                                    ; options line
    0
         1
                                                    ; IAPART, ISTRT
OPEN/CLOSE testcase.i2 1 (FREE)
                                      5
                                                    ; IBOUND, 1st layer
                                                    ; IBOUND, 2nd layer
                                      5
OPEN/CLOSE testcase.i0 1 (FREE)
                                                    ; IBOUND, 3rd layer
OPEN/CLOSE testcase.il 1 (FREE)
OPEN/CLOSE testcase.il 1 (FREE)
                                      5
                                                    ; IBOUND, 4th layer
OPEN/CLOSE testcase.il 1 (FREE)
                                      5
                                                    ; IBOUND, 5th layer
                                      5
                                                    ; IBOUND, 6th layer
OPEN/CLOSE testcase.il 1 (FREE)
                                                    ; IBOUND, 7th layer
                                      5
OPEN/CLOSE testcase.il 1 (FREE)
                                                    ; IBOUND, 8th layer
OPEN/CLOSE testcase.il 1 (FREE)
999999
                                                    ; HNOFLO
                                                    ; Initial head, layer 1
OPEN/CLOSE testcase.h0 1.0 (FREE)
                                        2
OPEN/CLOSE testcase.h0 1.0 (FREE)
                                        2
                                                    ; Initial head, layer 2
                                                    ; Initial head, layer 3
OPEN/CLOSE testcase.hl 1.0 (FREE)
                                        2
OPEN/CLOSE testcase.hl 1.0 (FREE)
                                        2
                                                    ; Initial head, layer 4
OPEN/CLOSE testcase.hl 1.0 (FREE)
                                        2
                                                    ; Initial head, layer 5
OPEN/CLOSE testcase.hl 1.0 (FREE)
                                        2
                                                    ; Initial head, layer 6
                                                    ; Initial head, layer 7
OPEN/CLOSE testcase.hl 1.0 (FREE)
                                        2
                                                    ; Initial head, layer 8
OPEN/CLOSE testcase.hl 1.0 (FREE)
                                        2
                                                    ; PERLEN, NSTP, TSMULT
9131.
          1 1.
```

Following is a listing of input data for the IBOUND array for Layer 1 (file name: testcase.i2).

	Column Numbers																					
	1		2	3		4		5	6		7		8	9		0		1	2		3	
1234567	890123	456789	012345	678901	234567	890123	456789	012345	678901	234567	890123	456789	012345	678901	234567	890123	456789	012345	678901	234567	890	
		0	1	1	1	1	1	-		-			0		1	1	1	1	1			1
0	0	0 1	-1 1	-2 1	-2 1	-2 1	-2 1	-1 1	-1 1	-1 1	-1 1	-1 1	-1 1	1 1	1							
0			1	1	_	1	1				1	1	1			1	1	1				
0	0	1			1			1	1	1				1	1		1		1	1	1	1
0	0	1	1	1	1	1	1	1	1	1	1	1	1	1	1	1	_	1	1	1	1	1
0	0	1	1	1	1	1	1	1	1	1	1	1	1	1	1	1	1	1	1	1	1	1
0	0	1	1	1	1	1	1	1	1	1	1	1	1	1	1	1	1	0.0	00	1	1	1
0	0	1	1	1	1	1	1	1	1	1	1	1	1	1	1	1	00	0.0	00	1	1	1
0	0	1	1	1	1	1	1	1	1	1	1	1	1	1	0.0	00	00	0.0	00	1	1	1
0	0	1	1	1	1	1	1	1	1	1	1	1	1	1	0.0	00	00	0.0	00	0.0	1	1
0	0	1	1	1	1	1	1	1	1	1	1	1	1	1	00	00	00	00	00	00	1	1
0	0	1	1	1	1	1	1	1	1	1	1	1	1	1	1	0.0	00	0.0	00	0.0	1	1
0	1	1	1	1	1	1	1	1	1	1	1	1	1	1	1	00	00	0.0	00	0.0	1	1
0	1	1	1	1	1	1	1	1	1	1	1	1	1	1	1	00	00	00	00	1	1	1
0	1	1	1	1	1	1	1	1	1	1	1	1	1	1	1	00	00	00	00	1	1	1
0	1	1	1	1	1	1	1	1	1	1	1	1	1	1	1	00	00	00	1	1	1	1
0	1	1	1	1	1	1	1	1	1	1	1	1	1	1	1	1	00	1	1	1	1	1
0	1	1	1	1	1	1	1	1	1	1	1	1	1	1	1	1	1	1	1	1	1	1
0	1	1	1	1	1	1	1	1	1	1	1	1	1	1	1	1	1	1	1	1	1	1
0	00	1	1	1	1	1	1	1	1	1	1	1	1	1	1	1	1	1	1	1	1	1
0	00	1	1	1	1	1	1	1	1	1	1	1	1	1	1	1	1	1	1	1	1	1
0	00	1	1	1	1	1	1	1	1	1	1	1	1	1	1	1	1	1	1	1	1	1
0	00	00	1	1	1	1	1	1	1	1	1	1	1	1	1	1	1	1	1	1	1	1
0.0	00	00	00	1	1	1	1	1	1	1	1	1	1	1	1	1	1	1	1	1	1	1
0.0	00	00	00	1	1	1	1	1	1	1	1	1	1	1	1	1	1	1	1	1	1	1
0.0	00	1	1	1	1	1	1	1	1	1	1	1	1	1	1	1	1	1	1	1	1	1
0.0	00	1	1	1	1	1	1	1	1	1	1	1	1	1	1	1	1	1	1	1	1	1
1	1	1	1	1	1	1	1	1	1	1	1	1	1	1	1	1	1	1	1	1	1	1
1	1	1	1	1	1	1	1	1	1	1	1	1	1	1	1	1	1	1	1	1	1	1
1	1	1	1	1	1	1	1	1	1	1	1	1	1	1	1	1	1	1	1	1	1	1
1	1	1	1	1	1	1	1	1	1	1	1	1	1	1	1	1	1	1	1	1	1	1
1	1	1	1	1	1	1	1	1	1	1	1	1	1	1	1	1	1	1	1	1	1	1
1	1	1	1	1	1	1	1	1	1	1	1	1	1	1	1	1	1	1	1	1	1	1
-1	-1	-1	-1	-1	-1	-1	-1	1	1	1	1	1	1	1	1	1	1	1	1	1	1	1
0	0	0	0	0	0	0	-1	-1	-1	-1	-1	-1	-1	1	1	1	1	1	1	1	1	1
0	0	0	0	0	0	0	0	0	0	0	0	0	-1	-1	-1	-1	-1	-1	-1	-1	1	1
0	0	0	0	0	0	0	0	0	0	0	0	0	0	0	0	0	0	0	0	-1	-1	-1

Listing of Input Data for Block-Centered Flow Package (file name: testcase.bcf)

		Colu	mn Numbers		
1 2	3	4	5	6 7 8	
12345678901234567890123	3456789012345	67890123	<u>456789012345</u>	6789012345678901234567890	
1 33 -9.99999e+05 01 03 00	5 0 5.000	000e-01	1 1	; BCF input ; LAYCON	
00 00 00 00 00 INTERNAL 1.0 (FREE) 1.00000e+00 1.00000e+00 1.00000e+00 1.00000e+00	1			; TRPY	
1.00000e+00 1.00000e+00 1.00000e+00 INTERNAL 1.0 (FREE) 4.05665e+02 4.05665e+02	1			; DELR	
4.05665e+02 4.05665e+02 INTERNAL 1.0 (FREE) 4.03717e+02 4.03717e+02	1			; DELC	
, ,	1.0 (FREE) 12	12		; hydraulic conductivity, layer 1 ; bottom elevation, layer 1	
OPEN/CLOSE testcase.z0 OPEN/CLOSE testcase.k0 INTERNAL 1.0 (FREE) 1		12 12		; vertical leakance, layers 1 and 2 ; hydraulic conductivity, layer 2 ; bottom elevation, layer 2	
,	12			; vertical leakance, layers 2 and 3	
INTERNAL 1.0 (FREE) 1	12			; top elevation, layer 2	
OPEN/CLOSE testcase.kl OPEN/CLOSE testcase.zl OPEN/CLOSE testcase.kl OPEN/CLOSE testcase.zl OPEN/CLOSE testcase.kl OPEN/CLOSE testcase.zl OPEN/CLOSE testcase.kl OPEN/CLOSE testcase.zl OPEN/CLOSE testcase.xl OPEN/CLOSE testcase.kl OPEN/CLOSE testcase.kl	1.0 (FREE)	12 12 12 12 12 12 12 12 12 12 12		; transmissivity, layer 3 ; vertical leakance, layers 3 and 4 ; transmissivity, layer 4 ; vertical leakance, layers 4 and 5 ; transmissivity, layer 5 ; vertical leakance, layers 5 and 6 ; transmissivity, layer 6 ; vertical leakance, layers 6 and 7 ; transmissivity, layer 7 ; vertical leakance, layers 7 and 8 ; transmissivity, layer 8	

Listing of Input Data for Recharge Package (file name: testcase.rch)

```
Column Numbers
                       3
                                        5
               2
                               4
                                                        7
                                                                8
       1
                                                6
1
      33
                                         ; RCH input - NRCHOP, IRCHCB
                                         ; input options INRECH, INIRCH
   1
      -1
                   2
                                         ; recharge rate (cell by cell array follows)
INTERNAL 1.0
          (FREE)
0.00479 ...
0.00479
```

Listing of Input Data for Strongly-Implicit Procedure Package (file name: testcase.sip)

```
Column Numbers
                     2
                                 3
                                                                                7
                                                                                           8
          1
                                             4
                                                        5
                                                                    6
12345678901234567890123456789012345678901234567890123456789012345678901234567890
                                                                  ; SIP input - MXITER,NPARM
       1000
       1.05
                                                       10
                                                                  ; SIP parameter specifications
                 0.001
```

Listing of Input Data for the Lake Package (file name: testcase.lak)

```
Column Numbers
                     2
                                 3
                                             4
                                                        5
                                                                                7
                                                                                           8
          1
                                                                    6
2
                                                 ; LAK input - NLAKES, ILKCB
  0.0
         200
                0.00001
                                                 ; THETA, NSSITR, SSCNCR
   44.0
           40.0
                   48.0
                                                 ; LAKE 1: STAGES, SSMN, SSMX, CLAKE
                           0.0
   35.2
           31.2
                   39.2
                           0.0
                                                 ; LAKE 2: STAGES, SSMN, SSMX, CLAKE
  1 1 0
                                                 ; ITMP, ITMP1, LWRT
OPEN/CLOSE testcase.lk1 1 (FREE)
                                         5
                                                 ; lake position array, layer 1
OPEN/CLOSE testcase.lk0 1 (FREE)
                                         5
                                                 ; lake position array, layer 2
OPEN/CLOSE testcase.lk0 1 (FREE)
                                                 ; lake position array, layer 3
OPEN/CLOSE testcase.lk0 1 (FREE)
                                         5
                                                 ; lake position array, layer 4
                                         5
                                                 ; lake position array, layer 5
OPEN/CLOSE testcase.lk0 1 (FREE)
OPEN/CLOSE testcase.lk0 1 (FREE)
                                         5
                                                 ; lake position array, layer 6
                                         5
                                                 ; lake position array, layer 7
OPEN/CLOSE testcase.lk0 1 (FREE)
OPEN/CLOSE testcase.lk0 1 (FREE)
                                                 ; lake position array, layer 8
CONSTANT 10.0
                                                 ; lakebed leakance array, layer 1
CONSTANT 10.0
                                                  ; lakebed leakance array, layer 2
CONSTANT 10.0
                                                 ; lakebed leakance array, layer 3
CONSTANT 10.0
                                                 ; lakebed leakance array, layer 4
CONSTANT
           10.0
                                                  ; lakebed leakance array, layer 5
CONSTANT
           10.0
                                                  ; lakebed leakance array, layer 6
CONSTANT 10.0
                                                  ; lakebed leakance array, layer 7
CONSTANT 10.0
                                                  ; lakebed leakance array, layer 8
                                                 ; NSLMS
                                                 ; Lake 1: PRCPLK, EVAPLK, RNF, WTHDRW
  0.0
       0.0
             0.0
                   0.0
                                                 ; Lake 1: CPPT, CRNF, CAUG
  0.0
       0.0
             0.0
       0.0
             0.0
                                                 ; Lake 2: PRCPLK, EVAPLK, RNF, WTHDRW
  0.0
                   0.0
  0.0
       0.0 0.0
                                                 ; Lake 2: CPPT, CRNF, CAUG
```

Listing of Input Data for the Output-Control Package (file name: testcase.oc)

Input for the Output-Control Package was constructed in the optional style using words.

Column Numbers HEAD PRINT FORMAT DRAWDOWN PRINT FORMAT -12HEAD SAVE FORMAT (8E13.5) LABEL HEAD SAVE UNIT 23 STEP PERIOD PRINT HEAD PRINT BUDGET SAVE HEAD SAVE BUDGET

Following are the contents of the MOC3D solute-transport name file (file name: testcase.nam):

CLST 71 testcase.out ← Designates main output file for MOC3D

MOCIMP 72 testcase.moc ← Basic input data for MOC3D

CRCH 73 testcase.crc ← Input for Recharge Concentration Package

CNCA 74 testcase.cna ← Output file for calculated concentrations

VELA 76 testcase.vla ← Output file for calculated velocities

Listing of Input Data for the MOC3D (Implicit) Package (file name: testcase.moc)

Column Numbers Otis sewage plume--lake package ; 1st comment line ; 2nd comment line ; Transport subgrid descriptors 0.00000e+00 0.00000e+00 ; NODISP, DECAY, DIFFUS ; NPMAX, NPTPND 0.75000e-00 5.00000e-02 ; CELDIS, FZERO, INTRPL 1 1.00000e-05 ; FDTMTH, NCXIT, IDIREC, EPSSLV, MAXIT 1.00000e+00 ; Flags for output control O -1 -9.99900e+02 ; CNOFLO ; Initial concentration in layer 1; this block is repeated for other 7 layers INTERNAL 1 (FREE) 0.00000e+00 ... 0.00000e+00 ; NZONES 0.00000e+00 ; Layer 1: IZONE, ZONCON -1 -2 5.00000e+02 ; Layer 2: IZONE, ZONCON INTERNAL 1 (FREE) ; IGENPT array for Layer 1; this block is repeated for other 7 layers

```
0
                                                                                                   0
                                                                                                                          0
                                                                                                                                                            0
                                           0
                                                                                                               0
        0
                   0
                               0
                                           0
                                                                 0
                                                                             0
                                                                                                               0
                                                                                                                          0
                                                                                                                                                 0
                                                                                                                                                            0
                                                                                                                                                                                   0
                                                                                                                                                                                              0
                                                                                                                                                                                                          0
                                                                                                                                                                                                                                0
                                                                                                                                                                                                                                           0
                                                                                                                                                                                                                                                       0
                   0
                               0
                                           0
                                                                 0
                                                                                                               0
                                                                                                                          0
                                                                                                                                                 0
                                                                                                                                                                                   0
                                                                                                                                                                                              0
                                                                                                                                                                                                         0
                                                                                                                                                                                                                                0
                                                                                                                                                                                                                                                       0
                                                                             0
                                                                                                   0
                                                                                                                                                            0
                   0
                               0
                                           0
                                                                 0
                                                                                                   0
                                                                                                                          0
                                                                                                                                                 0
                                                                                                                                                                                                                                0
                                                                                                                                                                                                                                                       0
                                                                             0
                   0
                               0
                                           0
                                                      0
                                                                 0
                                                                            0
                                                                                        0
                                                                                                   0
                                                                                                               0
                                                                                                                          0
                                                                                                                                     0
                                                                                                                                                 0
                                                                                                                                                            0
                                                                                                                                                                       0
                                                                                                                                                                                   0
                                                                                                                                                                                              0
                                                                                                                                                                                                         0
                                                                                                                                                                                                                     0
                                                                                                                                                                                                                                0
                                                                                                                                                                                                                                           0
                                                                                                                                                                                                                                                       0
                                                                                                                                                                                                                                                                   0
                   0
                                                      0
                                                                                                                                                                                                                     0
                                                                                                                                                                                                                                0
                               0
                                           0
                                                                 0
                                                                             0
                                                                                        0
                                                                                                   0
                                                                                                               0
                                                                                                                          0
                                                                                                                                     0
                                                                                                                                                 0
                                                                                                                                                            0
                                                                                                                                                                                   0
                                                                                                                                                                                              0
                                                                                                                                                                                                          0
                                                                                                                                                                                                                                           0
                                                                                                                                                                                                                                                       0
                                                                                                                                                                                                                                                                   0
                   0
                               0
                                           0
                                                      0
                                                                 0
                                                                            0
                                                                                        0
                                                                                                   0
                                                                                                               0
                                                                                                                          0
                                                                                                                                     0
                                                                                                                                                 0
                                                                                                                                                            0
                                                                                                                                                                                   0
                                                                                                                                                                                              0
                                                                                                                                                                                                         0
                                                                                                                                                                                                                     0
                                                                                                                                                                                                                                0
                                                                                                                                                                                                                                           0
                                                                                                                                                                                                                                                       0
        0
                   0
                               1
                                           1
                                                      1
                                                                 1
                                                                                        0
                                                                                                   0
                                                                                                               0
                                                                                                                          0
                                                                                                                                     0
                                                                                                                                                 0
                                                                                                                                                            0
                                                                                                                                                                       0
                                                                                                                                                                                   0
                                                                                                                                                                                              0
                                                                                                                                                                                                         0
                                                                                                                                                                                                                     0
                                                                                                                                                                                                                                0
                                                                                                                                                                                                                                           0
                                                                                                                                                                                                                                                       0
                                                                                                                                                                                                                                                                   0
        0
                   0
                               0
                                           0
                                                      0
                                                                 0
                                                                                                                                                                                                         1
                                                                                                                                                                                                                     0
                                                                                                                                                                                                                                0
                                                                                                                                                                                                                                           0
                                                                                                                                                                                                                                                       0
                                                                                                                                                                                                                                                                   0
                   Ω
                                                                                        0
                                                                                                   Ω
                                                                                                                                                                                   Ω
                                                                                                                                                                                              Ω
        Ω
                               Ω
                                           0
                                                      Ω
                                                                 Ω
                                                                            Ω
                                                                                                               Ω
                                                                                                                          n
                                                                                                                                                 Ω
                                                                                                                                                            Ω
                                                                                                                                                                       Ω
                                                                                                                                                                                                         1
                                                                                                                                                                                                                     1
                                                                                                                                                                                                                                1
        Ω
                   0
                               Ω
                                           0
                                                      0
                                                                 Ω
                                                                            Ω
                                                                                        Ω
                                                                                                   0
                                                                                                               Ω
                                                                                                                          0
                                                                                                                                     0
                                                                                                                                                 Ω
                                                                                                                                                            Ω
                                                                                                                                                                       Ω
                                                                                                                                                                                   0
                                                                                                                                                                                              Ω
                                                                                                                                                                                                         0
                                                                                                                                                                                                                     Ω
                                                                                                                                                                                                                                0
                                                                                                                                                                                                                                                       0
                                                                                                                                                                                                                                                                   Ω
        0
                   0
                               0
                                           0
                                                      0
                                                                 0
                                                                             0
                                                                                        0
                                                                                                   0
                                                                                                               0
                                                                                                                          0
                                                                                                                                     0
                                                                                                                                                 0
                                                                                                                                                            0
                                                                                                                                                                       0
                                                                                                                                                                                   0
                                                                                                                                                                                              0
                                                                                                                                                                                                          0
                                                                                                                                                                                                                     0
                                                                                                                                                                                                                                0
                                                                                                                                                                                                                                                       0
                                                                                                                                                                                                                                                                   0
        Ω
                   0
                               Ω
                                           0
                                                      0
                                                                 Ω
                                                                            Ω
                                                                                        0
                                                                                                   0
                                                                                                               Ω
                                                                                                                          0
                                                                                                                                     Ω
                                                                                                                                                 Ω
                                                                                                                                                            Ω
                                                                                                                                                                       Ω
                                                                                                                                                                                   0
                                                                                                                                                                                              Ω
                                                                                                                                                                                                         0
                                                                                                                                                                                                                     Ω
                                                                                                                                                                                                                                0
                                                                                                                                                                                                                                           Ω
                                                                                                                                                                                                                                                       Ω
        0
                   0
                               0
                                           0
                                                      0
                                                                 0
                                                                            1
                                                                                        1
                                                                                                               1
                                                                                                                          1
                                                                                                                                     0
                                                                                                                                                 0
                                                                                                                                                            0
                                                                                                                                                                       0
                                                                                                                                                                                   0
                                                                                                                                                                                              0
                                                                                                                                                                                                         0
                                                                                                                                                                                                                     0
                                                                                                                                                                                                                                0
                                                                                                                                                                                                                                           0
                                                                                                                                                                                                                                                       0
                                                                                                                                                                                                                                                                   0
        0
                   0
                               0
                                           0
                                                      0
                                                                 0
                                                                             0
                                                                                        0
                                                                                                   0
                                                                                                               0
                                                                                                                                                                                                                                0
                                                                                                                                                                                                                                                       0
        0
                    0
                               0
                                           0
                                                                 0
                                                                                                   0
                                                                                                               0
                                                                                                                          0
                                                                                                                                                 0
                                                                                                                                                                                   0
                                                                                                                                                                                              0
        0
                   0
                               0
                                           0
                                                                 0
                                                                             0
                                                                                                               0
                                                                                                                          0
                                                                                                                                                 0
                                                                                                                                                            0
                                                                                                                                                                       0
                                                                                                                                                                                                         0
                                                                                                                                                                                                                                0
                                                                                                                                                                                                                                                       0
        0
                   0
                               0
                                           0
                                                      0
                                                                 0
                                                                             0
                                                                                                   0
                                                                                                               0
                                                                                                                          0
                                                                                                                                     0
                                                                                                                                                 0
                                                                                                                                                            0
                                                                                                                                                                       0
                                                                                                                                                                                   0
                                                                                                                                                                                              0
                                                                                                                                                                                                          0
                                                                                                                                                                                                                                0
                                                                                                                                                                                                                                                       0
        0
                   0
                               0
                                           0
                                                                 0
                                                                                                               0
                                                                                                                          0
                                                                                                                                                 0
                                                                                                                                                                                                          0
                                                                                                                                                                                                                                0
                                                                 0
                               0
                                           0
                                                                 0
                                                                                                   0
                                                                                                                          0
                                                                                                                                                 0
                                                                                                                                                                                                          0
                                                                                                                                                                                                                                0
                                                                 0
                   0
                                           0
                                                                 0
                                                                            0
                                                                                                   0
                                                                                                                                                                                                          0
                                                                                                                                                                                                                                           0
        0
                                                                                                                                              ; Longitudinal dispersivity in each layer
INTERNAL 1.0 (FREE)
                                                                   1
    2.00000e+01 \quad 2.000000e+01 \quad 2.00000e+01 \quad 2.000000e+01 \quad 2.0000
                                                                                                                                              ; Horizontal transverse dispersivity in each layer
INTERNAL 1.0 (FREE)
                                                                                                                         2.00000e+00 2.00000e+00 2.00000e+00 2.00000e+00
    2.00000e+00 2.00000e+00
                                                               2.00000e+00 2.00000e+00
                                                                                                                                              ; Vertical transverse dispersivity in each layer
INTERNAL 1.0 (FREE)
                                                                   1
                                                                                                                         2.00000e-01 2.00000e-01 2.00000e-01 2.00000e-01
    2.00000e-01 2.00000e-01
                                                               2.00000e-01 2.00000e-01
INTERNAL 1.0 (FREE)
                                                                   1
                                                                                                                                               ; Retardation factor in each layer
                                                            1.00000e+00 1.00000e+00 1.00000e+00 1.00000e+00 1.00000e+00 1.00000e+00
    1.00000e+00 1.00000e+00
                                                                                                                                               ; Thickness of layer 1
INTERNAL 1 (FREE)
     1.50000e+01
                                                                                                                                              ; Porosity of layer 1
INTERNAL 1 (FREE)
     3.00000e-01
                                                                                                      ; For each successive layer, the thickness & porosity are listed here
Listing of Input Data for Source Concentration in Recharge Package (file name: testcase.crc)
                                                                                                                  Column Numbers
                                                       2
                                                                                    3
                                                                                                                 4
                                                                                                                                               5
                                                                                                                                                                            6
                                                                                                                                                                                                          7
                                                                                                                                                                                                                                      8
                          1
; INCRCH
                                                                                                        ; Read source concentration in recharge as column-row array
INTERNAL 1.0
                                        (FREE)
     0.00000e+00
         0.00000e+00
Listing of Gaging Station file for GAGE Package (file name: testcase.gge)
                                                                                                                  Column Numbers
                                                       2
                                                                                    3
                                                                                                                 4
                                                                                                                                               5
                                                                                                                                                                            6
                                                                                                                                                                                                         7
                          1
12345678901234567890123456789012345678901234567890123456789012345678901234567890
                                                                                                      ; NUMGAGE (number of gaging stations)
-1
           26
                                                                                                      ; LAKE (lake number); Unit number for output file--Gage 1
-2
           27
                                                                                                      ; LAKE (lake number); Unit number for output file--Gage 2
```

Selected Output from Results for Test Simulation 4 - Solute Transport

1. MODFLOW results (file name: testcase.lst)

```
Column Numbers
                                  4 5
       1
LISTING FILE: testcase.lst
                    UNIT 10
OPENING testcase.bas
FILE TYPE:BAS UNIT 11
OPENING testcase.oc
FILE TYPE:OC UNIT 12
OPENING testcase.bcf
FILE TYPE:BCF UNIT 13
OPENING testcase.rch
FILE TYPE:RCH UNIT 14
OPENING testcase.lak
FILE TYPE:LAK UNIT 19
OPENING testcase.gge
FILE TYPE:GAGE UNIT 22
OPENING testcase.sip
FILE TYPE:SIP UNIT 34
OPENING testcase.mcn
FILE TYPE:CONC UNIT 70
OPENING testcase.fhd
FILE TYPE:DATA UNIT 23
OPENING testcase.gs1
FILE TYPE:DATA UNIT 26
OPENING testcase.qs2
FILE TYPE:DATA UNIT 27
1
                             MODFLOW
     U.S. GEOLOGICAL SURVEY MODULAR FINITE-DIFFERENCE GROUND-WATER FLOW MODEL
Simplified model of Cape Cod sewage plume--lake package test case
THE FREE FORMAT OPTION HAS BEEN SELECTED
  8 LAYERS 36 ROWS
  1 STRESS PERIOD(S) IN SIMULATION
MODEL TIME UNIT IS DAYS
CALCULATE FLOW BETWEEN ADJACENT CONSTANT-HEAD CELLS
```

U.S. GEOLOGICAL SURVEY METHOD-OF-CHARACTERISTICS SOLUTE-TRANSPORT MODEL MOC3D (Version 3.1) 10/15/1999

MOC OUTPUT ON FILE UNIT IOUTS= 71

BAS5 -- BASIC MODEL PACKAGE, VERSION 5, 1/1/95 INPUT READ FROM UNIT 11 ARRAYS RHS AND BUFF WILL SHARE MEMORY

INITIAL HEAD WILL BE KEPT THROUGHOUT THE SIMULATION

65503 ELEMENTS IN X ARRAY ARE USED BY BAS

65503 ELEMENTS OF X ARRAY USED OUT OF 14043727

BCF5 -- BLOCK-CENTERED FLOW PACKAGE, VERSION 5, 9/1/93 INPUT READ FROM UNIT 13 STEADY-STATE SIMULATION

CELL-BY-CELL FLOWS WILL BE SAVED ON UNIT 33

HEAD AT CELLS THAT CONVERT TO DRY= -0.10000E+07

WETTING CAPABILITY IS NOT ACTIVE

LAYER	LAYER-TY	PE C	ODE	INTERBLOCK T	NTERBLOCK T			
1		1		0 HARMONIC				
2		3		0 HARMONIC				
3		0		0 HARMONIC				
4		0		0 HARMONIC				
5		0		0 HARMONIC				
6		0		0 HARMONIC				
7		0		0 HARMONIC				
8		0		0 HARMONIC				
4148	ELEMENTS	TN X	ARRAY	ARE USED BY BCF	_			

69651 ELEMENTS OF X ARRAY USED OUT OF 14043727

RCH5 -- RECHARGE PACKAGE, VERSION 5, 6/1/95 INPUT READ FROM UNIT 14 OPTION 1 -- RECHARGE TO TOP LAYER

CELL-BY-CELL FLOWS WILL BE SAVED ON UNIT 33

828 ELEMENTS IN X ARRAY ARE USED BY RCH

70479 ELEMENTS OF X ARRAY USED OUT OF 14043727

SIP5 -- STRONGLY IMPLICIT PROCEDURE SOLUTION PACKAGE

VERSION 5, 9/1/93 INPUT READ FROM UNIT 34

MAXIMUM OF1000 ITERATIONS ALLOWED FOR CLOSURE

7 ITERATION PARAMETERS

30503 ELEMENTS IN X ARRAY ARE USED BY SIP

100982 ELEMENTS OF X ARRAY USED OUT OF 14043727

LAK3 -- LAKE PACKAGE, VERSION 3, 6/28/99 INPUT READ FROM UNIT 19 SPACE ALLOCATION FOR 13248 GRID CELL FACES ADJACENT TO LAKES MAXIMUM NUMBER OF LAKES IS 2 FOR THIS SIMULATION CELL-BY-CELL SEEPAGES WILL NOT BE PRINTED OR SAVED

THETA = 0.00 METHOD FOR UPDATING LAKE STAGES IN ITERATIONS OF THE SOLUTION FOR AQUIFER HEADS.
0.0 IS EXPLICIT, 0.5 IS CENTERED, AND 1.0 IS FULLY IMPLICIT.

STEADY-STATE SOLUTION FOR LAKES. MAXIMUM NUMBER OF ITERTIONS = 200 CONVERGENCE CRITERION = 0.0000

119352 ELEMENTS IN X ARRAY ARE USED BY THE LAKE PACKAGE

220336 ELEMENTS OF X ARRAY USED OUT OF 14043727

6 ELEMENTS IN X ARRAY ARE USED BY GAGE

220342 ELEMENTS OF X ARRAY USED OUT OF 14043727

2321228 ELEMENTS IN X ARRAY ARE USED BY MOC

2541570 ELEMENTS OF X ARRAY USED OUT OF14043727

828 ELEMENTS IN X ARRAY ARE USED BY RCH

2542398 ELEMENTS OF X ARRAY USED OUT OF14043727

Simplified model of Cape Cod sewage plume--lake package test case

. . .

SOLUTION BY THE STRONGLY IMPLICIT PROCEDURE

MAXIMUM ITERATIONS ALLOWED FOR CLOSURE = 1000

ACCELERATION PARAMETER = 1.0500

HEAD CHANGE CRITERION FOR CLOSURE = 0.10000E-02 SIP HEAD CHANGE PRINTOUT INTERVAL = 10

CALCULATE ITERATION PARAMETERS FROM MODEL CALCULATED WSEED

2 GAGING STATIONS WERE SPECIFIED.

RECORDS WILL BE WRITTEN TO SEPARATE OUTPUT FILES REPRESENTED BY FOLLOWING UNIT NUMBERS: (Neg. Segment No. Indicates Lake Number)

GAGE # SEGMENT REACH UNIT

1 -1 26

2 -2 27

STRESS PERIOD NO. 1, LENGTH = 9131.000

NUMBER OF TIME STEPS = 1

MULTIPLIER FOR DELT = 1.000

INITIAL TIME STEP SIZE = 9131.000

; listing of recharge data is skipped

INITIAL LAKE STAGE: LAKE STAGE SS MIN SS MAX

1 44.000 40.000 48.000 2 35.200 31.200 39.200

OPENING FILE ON UNIT 99:

testcase.lk1

LAKE ID ARRAY FOR LAYER 1

READING ON UNIT 99 WITH FORMAT: (FREE)

; listing of lake array for each layer is skipped

LAKEBED LEAKANCE ARRAY = 10.00000 FOR LAYER 1

LAKEBED LEAKANCE ARRAY = 10.00000 FOR LAYER 8

LOCATIONS, LAKE #, INTERFACE TYPE FOR GRID CELLS ADJACENT TO LAKES:

	LAYER :	# ROW #	COLUMN ‡	# LAKE	# INTERFACE	TYPE	LAKEBED LEAK	ANCE
	1	19	1	2	1		10.00000	
	1	20	1	2	1		10.00000	
	1	21	1	2	1		10.00000	
	1	22	1	2	1		10.00000	
	1	22	1	2	2		10.00000	
	2	23	1	2	0		10.00000	
• •								
	1	9	22	1	1		10.00000	
	1	10	22	1	1		10.00000	
	1	11	22	1	1		10.00000	
	1	12	22	1	1		10.00000	

```
C
                    INTERFACE CONDUCTANCES FOR LAKES
  L
      Ο
                (IF TYPE = 1 OR 2, CONDUCTANCES ARE PER UNIT THICKNESS.)
      L L T
  Α
  Y R U A Y
  E O M K P
                                LAKEBED
                                           CONDUCTANCES
  RWNEE
               DELTA Y DELTA X LEAKANCE LAKEBED AQUIFER COMBINED
  1 19 1 2 1 4.04E+02 4.06E+02 1.00E+01 4.04E+03 4.98E+02 4.43E+02
  1 20 1 2 1
               4.04E+02 4.06E+02 1.00E+01 4.04E+03 4.98E+02 4.43E+02
  1 21 1 2 1
                4.04E+02 4.06E+02 1.00E+01 4.04E+03 4.98E+02 4.43E+02
  1 22 1 2 1
                4.04E+02 4.06E+02 1.00E+01 4.04E+03 4.98E+02 4.43E+02
  1 22 1 2 2 4.04E+02 4.06E+02 1.00E+01 4.06E+03 5.02E+02 4.47E+02
  2 23 1 2 0 4.04E+02 4.06E+02 1.00E+01 1.64E+06
                                                           1.64E+06
 1 9 22 1 1 4.04E+02 4.06E+02 1.00E+01 4.04E+03 4.98E+02 4.43E+02
  1 10 22 1 1 4.04E+02 4.06E+02 1.00E+01 4.04E+03 4.98E+02 4.43E+02
  1 11 22 1 1
               4.04E+02 4.06E+02 1.00E+01 4.04E+03 4.98E+02 4.43E+02
  1 12 22 1 1
               4.04E+02 4.06E+02 1.00E+01 4.04E+03 4.98E+02 4.43E+02
STAGE/VOLUME RELATION FOR LAKE 1
  STAGE VOLUME
  29.7000 0.000E+00
  29.8546 9.648E+05
  30.0092 2.978E+06
  30.1638 6.079E+06
  52.5800 1.225E+10
  52.7346 1.241E+10
  52.8892 1.258E+10
NUMBER OF CONNECTED LAKE SYSTEMS IN SIMULATION IS 0
        PRECIP
                  EVAP RUNOFF WITHDRAW BOTTOM
LAKE
______
        0.0000 0.0000 0.000E+00 0.000E+00 2.970E+01 7.206E+06
 1
        0.0000 0.0000 0.000E+00 0.000E+00 2.020E+01 2.784E+06
ALL LAKES CONVERGED TO STEADY-STATE AFTER 2 ITERATIONS
   7 ITERATION PARAMETERS CALCULATED FROM AVERAGE SEED:
 0.000000E+00 0.852134E+00 0.978136E+00 0.996767E+00 0.999522E+00
 0.999929E+00 0.999990E+00
ALL LAKES CONVERGED TO STEADY-STATE AFTER 2 ITERATIONS
ALL LAKES CONVERGED TO STEADY-STATE AFTER 2 ITERATIONS
  752 ITERATIONS FOR TIME STEP 1 IN STRESS PERIOD 1
  LAKE SEEPAGE PERIOD 1 STEP 1 NODE 6 LAYER 2 ROW 23 COL 1 RATE -58.64398
  LAKE SEEPAGE PERIOD 1 STEP 1 NODE 7 LAYER 2 ROW 24 COL 1 RATE 67.35971
  LAKE SEEPAGE PERIOD 1 STEP 1 NODE 8 LAYER 2 ROW 25 COL 1 RATE 1765.802
  LAKE SEEPAGE PERIOD 1 STEP 1 NODE 9 LAYER 2 ROW 26 COL 1 RATE 32231.54
```

LAKE SEEPAGE PERIOD 1 STEP 1 NODE 10 LAYER 1 ROW 27 COL 1 RATE 8900.507 LAKE SEEPAGE PERIOD 1 STEP 1 NODE 11 LAYER 1 ROW 18 COL 2 RATE -14247.68 LAKE SEEPAGE PERIOD 1 STEP 1 NODE 112 LAYER 1 ROW 9 COL 22 RATE -1461.709 LAKE SEEPAGE PERIOD 1 STEP 1 NODE 113 LAYER 1 ROW 10 COL 22 RATE -704.8510 LAKE SEEPAGE PERIOD 1 STEP 1 NODE 114 LAYER 1 ROW 11 COL 22 RATE -147.3909 LAKE SEEPAGE PERIOD 1 STEP 1 NODE 115 LAYER 1 ROW 12 COL 22 RATE 508.4921 0 LAKE CELLS ARE DRY. PERIOD 1 TIME STEP 1 TIME STEP LENGTH 9.1310E+03 PERIOD TIME 9.1310E+03 TOTAL SIMULATION TIME 9.1310E+03 HYDROLOGIC BUDGET SUMMARIES FOR SIMULATED LAKES ______ LAKE STAGE PRECIP EVAP RUNOFF 1 45.41 0.0000E+00 0.0000E+00 0.0000E+00 36.82 0.0000E+00 0.0000E+00 0.0000E+00 GROUND WATER SURFACE WATER LAKE INFLOW OUTFLOW INFLOW OUTFLOW 1 2.3587E+09 1.9332E+09 0.0000E+00 0.0000E+00 2 1.6176E+09 1.3717E+09 0.0000E+00 0.0000E+00 STAGE CHANGE WATER CONNECTED LAKE UPDATED TIME-STEP LAKE USE INFLUX VOLUME SURFACE AREA TIME STEP CUMULATIVE 1 0.0000E+00 0.0000E+00 1.1298E+08 7.2061E+06 0.0000E+00 1.4120E+00 2 0.0000E+00 0.0000E+00 4.6274E+07 2.7842E+06 0.0000E+00 1.6207E+00 1 HEAD IN LAYER 1 AT END OF TIME STEP 1 IN STRESS PERIOD 1 ; calculated heads not shown VOLUMETRIC BUDGET FOR ENTIRE MODEL AT END OF TIME STEP 1 IN STRESS PERIOD 1 ______

RATES FOR THIS TIME STEP CUMULATIVE VOLUMES L**3 T.**3/T IN: IN: CONSTANT HEAD = 5548110848.0000 CONSTANT HEAD = 607612.6250 RECHARGE = 4648824832.0000 RECHARGE = 509125.5000 LAKE SEEPAGE = 3304954368.0000

TOTAL IN = 13501890560.0000 TOTAL IN = 1478686.8750

LAKE SEEPAGE =

OUT: OUT: ____ ____

CONSTANT HEAD = 9525641216.0000 CONSTANT HEAD = 1043219.9375 RECHARGE = 0.0000 RECHARGE = 0.0000
LAKE SEEPAGE = 3976272128.0000 LAKE SEEPAGE = 435469.5313

TOTAL OUT = 13501913088.0000 TOTAL OUT = 1478689.5000

361948.7813

IN - OUT = -22528.0000 IN - OUT = -2.6250

PERCENT DISCREPANCY = 0.00 PERCENT DISCREPANCY = 0.00

TIME SUMMARY AT END OF TIME STEP 1 IN STRESS PERIOD 1

SECONDS MINUTES HOURS DAYS YEARS

TIME STEP LENGTH 7.88918E+08 1.31486E+07 2.19144E+05 9131.0 24.999

STRESS PERIOD TIME 7.88918E+08 1.31486E+07 2.19144E+05 9131.0 24.999

TOTAL TIME 7.88918E+08 1.31486E+07 2.19144E+05 9131.0 24.999

2. MOC3D results (file name: testcase.out)

Column Numbers

U.S. GEOLOGICAL SURVEY

METHOD-OF-CHARACTERISTICS SOLUTE-TRANSPORT MODEL MOC3D (Version 3.1) 1999/10/15

MOC BASIC INPUT READ FROM UNIT

LISTING FILE: testcase.out UNIT 71

OPENING testcase.moc

FILE TYPE: MOCIMP UNIT 72

OPENING testcase.crc

FILE TYPE: CRCH UNIT 73

OPENING testcase.cna

FILE TYPE: CNCA UNIT 74

OPENING testcase.vla

FILE TYPE: VELA UNIT 76

MOC BASIC INPUT READ FROM UNIT 72

Otis sewage plume--lake package

MAPPING OF SOLUTE-TRANSPORT SUBGRID IN FLOW GRID:

FIRST LAYER FOR SOLUTE TRANSPORT = 1 LAST LAYER FOR SOLUTE TRANSPORT = 8
FIRST ROW FOR SOLUTE TRANSPORT = 1 LAST ROW FOR SOLUTE TRANSPORT = 36
FIRST COLUMN FOR SOLUTE TRANSPORT = 1

UNIFORM DELCOL AND DELROW IN SUBGRID FOR SOLUTE TRANSPORT

NO. OF LAYERS = 8 NO. OF ROWS = 36 NO. OF COLUMNS = 23

NO SOLUTE DECAY

NO MOLECULAR DIFFUSION

MAXIMUM NUMBER OF PARTICLES (NPMAX) = 357696 2321228 ELEMENTS IN X ARRAY ARE USED BY MOC

CRCH5 -- CONCENTRATIONS IN RECHARGE INPUT READ FROM UNIT 73 828 ELEMENTS IN X ARRAY ARE USED BY RCH

NUMBER OF PARTICLES INITIALLY IN EACH ACTIVE CELL (NPTPND) = 27

142 Documentation of a Computer Program to Simulate Lake-Aquifer Interaction Using the MODFLOW Ground-Water Flow Model and the MOC3D Solute-Transport Model

```
CELDIS=
         0.750
FZERO =
          0.050
INTRPL= 1: LINEAR INTERPOLATION SCHEME
NUMERICAL PARAMETERS FOR IMPLICIT SOLVER:
FDTMTH = 1.00
NCXIT =
           2
EPSSLV = 1.0000E-05
MAXIT = 100
CONCENTRATION WILL BE SET TO -999.90 AT ALL NO-FLOW NODES (IBOUND=0).
            INITIAL CONCENTRATION FOR LAYER 1
READING ON UNIT 72 WITH FORMAT: (FREE)
        ; initial conc. = 0.0 everywhere; not shown in this listing
VALUES OF C' REQUIRED FOR SUBGRID BOUNDARY ARRAY =
NUMBER OF ZONES FOR CONCENTRATIONS AT FIXED HEAD CELLS =
ZONE FLAG = -1 INFLOW CONCENTRATION = 0.0000E+00
FIXED HEAD INFLOW CONCENTRATION SET TO 0.000 FOR NODE AT
                                                        4 1 1
ZONE FLAG = -2 INFLOW CONCENTRATION = 5.0000E+02
FIXED HEAD INFLOW CONCENTRATION SET TO 500.000 FOR NODE AT 12 1
                                                                         1
FIXED HEAD INFLOW CONCENTRATION SET TO 500.000 FOR NODE AT 15 1
                                                                         2
                SINK-SOURCE FLAG FOR LAYER 1
 *** NOTE *** LAKE PACKAGE ACTIVE;
 ALL ACTIVE TRANSPORT SUBGRID CELLS ADJACENT TO LAKES FLAGGED AS STRONG SOURCE/SINK CELLS.
         LONGITUDNL. DISPERSIVITY
READING ON UNIT 72 WITH FORMAT: (FREE)
  20.000 20.000 20.000
                                20.000 20.000
            20.000
  20.000
                        20.000
         HORIZ. TRANSVERSE DISP.
READING ON UNIT 72 WITH FORMAT: (FREE)
  2.0000 2.0000 2.0000 2.0000
                                               2.0000
  2.0000
            2.0000
                         2.0000
          VERT. TRANSVERSE DISP.
READING ON UNIT 72 WITH FORMAT: (FREE)
 0.20000 0.20000 0.20000 0.20000
 0.20000
           0.20000 0.20000
             RETARDATION FACTOR
READING ON UNIT 72 WITH FORMAT: (FREE)
  1.00001.00001.00001.00001.00001.0000
                                1.0000 1.0000
```

; particle locations not shown

```
INITIAL THICKNESS FOR LAYER
READING ON UNIT 72 WITH FORMAT: (FREE)
                    INITIAL POROSITY FOR LAYER
                                                  1
READING ON UNIT 72 WITH FORMAT: (FREE)
                        ; print out of thickness and porosity for 8 layers not shown
CONCENTRATION DATA WILL BE SAVED ON UNIT 74 IN MATRIX FORMAT
INITIAL LAKE CONCENTRATIONS: LAKE
                                        CONCENTRATION (NSOL = 1)
                                   1
                                          0.000E+00
                                   2
                                          0.000E+00
LAKE
         SOLUTE
                     CPPT
                                CRNF
                                           CAUG
                     0.00E+00 0.00E+00
  1
           1
            1
                     0.00E+00 0.00E+00
                   CONC. IN RECHARGE
READING ON UNIT 73 WITH FORMAT: (FREE)
                ; source conc. = 0.0, not shown in listing
          STABILITY CRITERIA --- M.O.C.
NUMBER OF MOVES FOR ALL STABILITY CRITERIA:
            INJECTION
   CELDIS
      1128
                   439
CELDIS IS LIMITING
          NO. OF PARTICLE MOVES REQUIRED TO COMPLETE THIS TIME STEP = 1128
            MOVE TIME STEP (TIMV) = 8.094858169556E+00
              161217 AT START OF MOVE
                                                   VOMI
 No. of solver iterations = 1 Relative residual = 1.9700E-08
           = 161217 AT START OF MOVE
                                                   VOMI
                                 1 Relative residual =
 No. of solver iterations =
                                                           6.5369E-08
                              ; routine printout for intermediate transport time increments not shown
          = 267560 AT START OF MOVE
                                                   IMOV
    NUMBER OF CELLS WITH ZERO PARTICLES = 123
 No. of solver iterations = 1 Relative residual = 1.6997E-07
SOLUTE BUDGETS FOR LAKES FOR THIS TIME INCREMENT:
Lake Lake Solute Concen-
                            Ppt.
                                  Stream
                                           Stream Withdrawal Runoff
                                                                      GW
                                                                              GW Solute Mass
 No. Volume
            No. tration Mass In Mass Out Net Mass Mass In Mass In Mass Out in Lake
             1 3.13E+01 0.00E+00 0.00E+00 0.00E+00 0.00E+00 0.00E+00 5.32E+07 5.37E+07 3.54E+09 1 1.80E-03 0.00E+00 0.00E+00 0.00E+00 0.00E+00 0.00E+00 2.74E+03 2.18E+03 8.29E+04
  1 1.13E+08
  2 4.63E+07
           SOLUTE BUDGET AND MASS BALANCE FOR TRANSPORT SUBGRID
      VALUES CALCULATED AT END OF:
               STRESS PERIOD 1 OUT OF
                               1 OUT OF
              FLOW TIME STEP
    TRANSPORT TIME INCREMENT 1128 OUT OF 1128
```

ELAPSED TIME = 9.1310E+03

CHEMICAL MASS IN STORAGE:

INITIAL: MASS DISSOLVED = 0.0000E+00 MASS SORBED = 0.0000E+00

PRESENT: MASS DISSOLVED = 7.2719E+10 MASS SORBED = 0.0000E+00

CHANGE IN MASS STORED = -7.2719E+10

CUMULATIVE SOLUTE MASS (L**3)(M/VOL)

IN:

DECAY = 0.0000E + 00

CONSTANT HEAD = 1.3335E+12

SUBGRID BOUNDARY = 0.0000E+00

RECHARGE = 0.0000E+00

WELLS = 0.0000E+00

RIVERS = 0.0000E+00

DRAINS = 0.0000E+00

GENL. HEAD-DEP. BDYS. = 0.0000E+00

EVAPOTRANSPIRATION = 0.0000E+00

SPECIFIED FLOW (FHB) = 0.0000E+00

LOSING LAKE CELLS = 3.7787E+10

TOTAL IN = 1.3712E+12

OUT:

DECAY = 0.0000E+00

CONSTANT HEAD = -1.1977E+12

SUBGRID BOUNDARY = 0.0000E+00

RECHARGE = 0.0000E+00

WELLS = 0.0000E+00

RIVERS = 0.0000E+00

DRAINS = 0.0000E+00

GENL. HEAD-DEP. BDYS. = 0.0000E+00

EVAPOTRANSPIRATION = 0.0000E+00

SPECIFIED FLOW (FHB) = 0.0000E+00

GAINING LAKE CELLS = -4.1326E+10

TOTAL OUT = -1.2390E+12

SOURCE-TERM DECAY = 0.0000E+00

RESIDUAL = 5.9494E+10

PERCENT DISCREPANCY = 4.3387E+00 RELATIVE TO MASS FLUX IN

3. GAGE results--records for Gaging Station 1 (file name: testcase.gs1)

Column Numbers 2 3 4 5 6 7 "GAGE No. 1: Lake No. = 1 " ; first header line ; second header line "DATA: Time Stage Volume Concentration" 0.000E+00 4.400E+01 1.028E+08 0.000E+00 8.095E+00 4.541E+01 1.130E+08 1.029E-20 1.619E+01 4.541E+01 1.130E+08 3.351E-19 4.541E+01 1.130E+08 2.428E+01 8.910E-18 3.238E+01 4.541E+01 1.130E+08 1.081E-16 4.047E+01 4.541E+01 1.130E+08 1.434E-15 4.857E+01 4.541E+01 1.130E+08 5.667E-15 5.666E+01 4.541E+01 1.130E+08 3.026E-14 8.549E-14 6.476E+01 4.541E+01 1.130E+08 7.285E+01 4.541E+01 1.130E+08 1.630E-13 8.095E+01 4.541E+01 1.130E+08 3.842E-13 8.904E+01 4.541E+01 1.130E+08 7.027E-13 9.042E+03 4.541E+01 1.130E+08 3.139E+01 4.541E+01 1.130E+08 9.050E+03 3.138E+01 9.058E+03 4.541E+01 1.130E+08 3.139E+01 9.066E+03 4.541E+01 1.130E+08 3.138E+01 9.074E+03 4.541E+01 3.137E+01 1.130E+08 9.082E+03 4.541E+01 1.130E+08 3.136E+01 9.090E+03 4.541E+01 1.130E+08 3.134E+01 9.099E+03 4.541E+01 1.130E+08 3.133E+01 9.107E+03 4.541E+01 1.130E+08 3.134E+01 9.115E+03 4.541E+01 1.130E+08 3.133E+01 9.123E+03 4.541E+01 1.130E+08 3.132E+01 9.131E+03 4.541E+01 1.130E+08 3.132E+01